
RAPID ECOLOGICAL ASSESSMENT SPANISH CREEK WILDLIFE SANCTUARY



Volume I

J.C. Meerman P. Herrera, B. Holland & A. Howe

This report was prepared for: Rancho Dolores Environment and Development Group Under grants provided by PACT.



RAPID ECOLOGICAL ASSESSMENT SPANISH CREEK WILDLIFE SANCTUARY

J.C. Meerman

P. Herrera, B. Holland & A. Howe

	Page:
1. Introduction	1
1.1 Objectives for the Rapid Ecological Assessment	1
1.2 Methodology	2
1.3 Team	3
2. Geology	5
2.1 Introduction	5
2.2 Geological Setting	6
2.3 Geology along Spanish Creek	6
3. Hydrology	9
4. Vegetation/Ecosystems	11
4.1 Terrestrial Ecosystems	11
4.2 Results	14
4.3 Aquatic Ecosystems	22
5. Fauna	
5.1. Invertebrates	25
5.2. Fish	27
5.3. Amphibians	29
5.4. Reptiles	30
5.5. Birds	33
5.6. Mammals	36
6. Threats	37
7. Touristic potential	40
7.1 General Tourist Potential	40
7.2 Clay, a resource for handicraft production	40
8. Next steps	41
9. Literature	43

Figures:

1. Location of SCWS in Belize	1
2. SCWS in relation to other protected areas	1
3. Geology of SCWS	5
4. Limestone outcroppings just south of Spanish Rock	6
5. Spanish Rock	7
6. Epicenter of February 4, 1976 Earthquake	8
7. Springs feeding the eastern branch of Spanish Creek	9
8. Belize River and Spanish Creek Watersheds	10
9. Landsat Satellite Image with overlay of PA boundaries	11
10. Transects and surveys carried out	13
11. Flowers of Cornyostylis arborea	14
12. Mr. Augustin Howe with Christiana africana sample	14
13. Ecosystems of SCWS	15
14. Cluster dendrogram showing similarity in vegetation transects	20
15. Fire damage in and near SCWS	21
16. Utricularia foliosa: submerged leaves	23
17. Pomacea flagellata, Pachychilus glaphyrus, Elliptio sp.	25
18. Belizean stamps with insects occurring in SCWS	25
19. Some Cichlid Fishes identified in the Spanish Creek	27
20. Red-eyed Tree Frog: Agalychnis callidryas	29
21. Baby Morelet's Crocodile	30
22. Sand bar in the dry season	31
23. Sand bar in the wet season	31
24. Cluster dendrogram showing similarity between bird transects	34
25. Agami heron	35
26. Tapir track	35
27. Fire in Bamboo patch on April 30, 2003	37
28. Areas burned during April/May 2003 fire event	38
29. Cohune Ridge, 3 months after the fire	39
30. Proposed zonation of the SCWS	41

Tables

1.	Ecosystem descriptions	17
2.	Results of four vegetation transects	19
3.	Biodiversity indices of other lowland broadleaf forest sites	20
4.	Aquatic Ecosystem descriptions	22
5.	Point count biodiversity indices for 4 bird transects	33
6.	Point count biodiversity indices for transects elsewhere	33
7.	Home ranges of some mammal species	37

Appendices

- 1. Spanish Creek WS Vegetation Transects
- 2. Flora of Spanish Creek Wildlife Sanctuary
- 3. Some Invertebrates of Spanish Creek Wildlife Sanctuary
- 4. Fishes of Spanish Creek Wildlife Sanctuary
- 5. Amphibians of Spanish Creek Wildlife Sanctuary
- 6. Reptiles of Spanish Creek Wildlife Sanctuary
- 7. Raw data bird transects
- 8. Bird checklist
- 9. Mammal checklist
- **10. Picture Catalog**

Acronyms

ft = foot / feet

dbh = Diameter at Breast Hight

GIS = Geographic Information System

ITC = International Institute for Geo-information Science and Earth Observation

IUCN = World Conservation Union

MAYAMON = Maya forest Anuran Monitoring Project

MBC = Mesoamerican Biological Corridor

NAD = North American Datum

NE = North East

PACT = Protected Areas Conservation Trust

RDEDG = Rancho Dolores Environment and Development Group

REA = Rapid Ecological Assessment

RGB = Red Green and Blue

SCWS = Spanish Creek Wildlife Sanctuary

SW = South West

TM = Thematic Mapper

UTM = Universal Transverse Mercator

WS = Wildlife Sanctuary

This report was prepared for:

Rancho Dolores Environment and Development Group under a grant provided by PACT. **APRIL**, 2004

1 Introduction



Figure 1. Location of SCWS in Belize

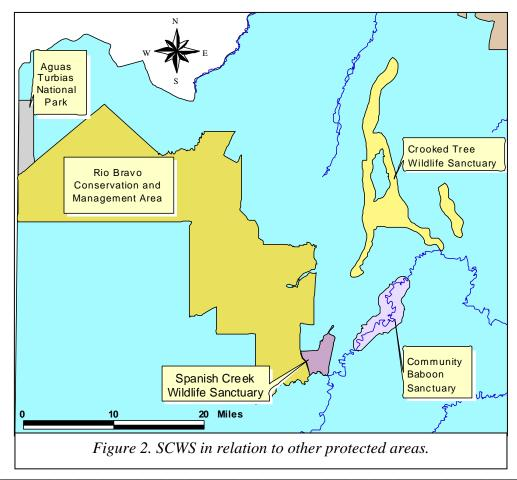
1.1 Objectives for the Rapid Ecological Assessment

Spanish Creek Wildlife Sanctuary (SCWS) was declared on July 8th, 2002 and covers an area of 5,985 acres of lowland forest. The area is located on the boundary between the Belize and Orange Walk Districts (fig. 1).

The area forms a link between the Rio Bravo Conservation and Management Area, the Community Baboon Sanctuary and the Crooked Tree Wildlife Sanctuary (fig. 2). As such it contributes to the continuity of the Northern Biological Corridor (Meerman et al. 2000).

Rancho Dolores Environment and Development Group (RDEDG) presently has a co-management agreement for the sanctuary with the Forest Department. The SCWS did not have much documentation on its biodiversity and the

RDEDG has successfully approached the Protected Areas Conservation Trust (PACT) and the Mesoamerican Biological Corridor Project (MBC) for funding to carry out this Rapid Ecological Assessment (REA).



The main objectives of the survey were:

- To produce biophysical information necessary for development of a management plan.
- To produce reports, maps, lists, classifications, descriptions, and threats identification for management, educational, inventory and funding purposes.
- Generate baseline data for monitoring activities in the Sanctuary.
- Contribute to the National Biodiversity Data Inventory.
- Characterize natural communities, provide descriptions listing key species and assess their importance for conservation.
- Associate animal communities with the vegetation/ecosystem types they inhabit.

These objectives attach great importance to collecting data that will be useful in future management. There is also a strong map component to the project. Maps had to be produced incorporating the following themes:

- Topography (including, trails, streams, basic elevations etc.)
- Geology
- Vegetation/ecosystems
- Major threats
- Possible zonation

1.2 Methodology

The biodiversity component of the REA focused on a few groups of organisms. These were: flora, birds, reptiles, amphibians and mammals. Most of the fieldwork within the project addressed these groups although each group had different approaches and requirements. A five person multidisciplinary team was organized to deal with these various aspects.

An initiation study was carried out (Funded by MBC through the Conservation Division) and an initiation report was produced in December 2002. (Meerman & Holland, 2002). The data in this initiation report are incorporated in the current report. A mid-term report was delivered on September 6, 2003.

To facilitate sampling over the various seasons, fieldwork was spread out over a long period. Fieldtrips were organized December 5, 2002 / April 28 – May 2, 2003 / August $11 - 13\ 2003$ / September 16, 2003 (over-flight to assess fire damage) / January 13-16, 2004 / March 1, 2004. During the field visits we either spent the night in Rancho Dolores or camped out in the forest. During each field trip assistance was received from the RDEDG management and wardens.

This fieldwork constitutes only a small part of the actual REA. As a rule, each field day was followed by several days of identification and data management. In brief, the approach to each biodiversity grouping was as follows:

1.2.1 Flora/Ecosystems

Based on satellite imagery, an attempt was made to assess the various vegetation types / ecosystems present within the park boundaries. Once established, the main ecosystems were visited and species assessments made. In the most important ecosystem, standardized transects were established in order to assess species composition and vegetation structure. To facilitate the identification of the maximum number of species, multiple visits were made (wet season / dry season). An attempt was made to identify species in the field. In the case of unidentified species or uncertain species identifications, the specimen was photographed for identification in the office. Identification from (digital) photographs is practical since there is no need for the elaborate process of preparing herbarium specimens.

For more details on the methodology see the section on Ecosystems/Flora.

1.2.2 Birds

Birds were assessed during all aspects of the fieldwork. Identification was by both visual and vocal characteristics. Using a point-count methodology, the bird inventory was linked to the vegetation / ecosystem types identified during the floristic survey.

See the section on birds for more details on the methodology.

1.2.3 Amphibians and Reptiles

Amphibians proved difficult to assess within the given timeframe. Typically, amphibians (and more specifically frogs and toads) are monitored at the breeding sites during times of mating activity that usually takes place in the months of June through September. Outside these months, comprehensive amphibian monitoring is not possible and dependent on opportunistic observations as is the case for reptiles.

While field work was spread out over the various seasons, no good amphibian nights were noted indicating how easy it is to miss the appropriate moment.

1.2.4 Mammals

Mammals were assessed on an opportunistic basis by all of the teams. Interviews were held with known bushmen / hunters in the area to assess the presence of game species. The most effective method of assessing species presence proved to be the recording of mammal tracks.

1.3 Team

The REA team was composed as follows:

Jan Meerman, Seven Miles, Cayo District.

Principal consultant. Biodiversity specialist. The principal consultant has extensive experience in REA studies and protected area management and is author of various biodiversity papers. For example, the consultant is the principal author of the recent ecosystem map of Belize and co-author of the Central-American Ecosystems map. On other fields consultant is the Belize contact person for MAYAMON anuran monitoring

project. The office of the principal consultant has in-house GIS capacity. Specific fields of expertise: Flora, Reptiles, Amphibians and Butterflies.

Peter Herrera, Belize City, Belize.

Originally from Rancho Dolores, Belize district, Mr. Herrera is a successful tour guide but also received professional ornithological training from the Wisconsin based "Birds without Borders". Participated in the Mayflower, Sarstoon-Temash and Aguas Turbias Rapid Ecological Assessments.

Augustin Howe, San Antonio, Cayo District

Tree identification specialist. Extensive taxonomic knowledge. Trainee of the Forest Planning and Management Project. Collected herbarium material for various institutions such as the Missouri Botanical Gardens and Mary Selby Botanical Gardens. Participated in the Mayflower, Sarstoon-Temash and Aguas Turbias Rapid Ecological Assessments.

Brian Holland, Punta Gorda, Toledo District.

Geologist. Director of Belize Minerals Ltd. Has a comprehensive field knowledge of the Geology of Belize and participated in the Mayflower, Sarstoon-Temash Rapid Ecological Assessments.

Erneldo Bustamante, St. Mathews Village, Cayo District

Mr. Bustamante was not officially part of the team but provided valuable assistance during some of the fieldwork. He received professional ornithological training from the Wisconsin based "Birds without Borders". Participated in the Aguas Turbias Rapid Ecological Assessment.

Apart from relying on the team experts, this project utilized local expertise and knowledge. Particularly important were the contacts with: Earl Perez, Alvin Sutherland, Cyril Smith, Mrs. Rita Smith, Raymond Reneau, Walter Belisle, Nicole McDougal, Linda Appelgate, and Michele Seeley.

1.4 Acknowledgements

The main part of the REA study was funded through PACT but the MBC (through the Conservation Division of the Forest Department) supported an initiation study which resulted in an initiation report in December 2002. (Meerman & Holland, 2002). The data in this initiation report are incorporated, in an updated format, into the current report.

Research permits were provided by the Conservation Division of the Forest Department and by the Belize Fisheries Department.

Throughout the REA we received assistance from Earl Perez, Alvin Sutherland, Cyril Smith, Mrs. Rita Smith, Mrs. Puc, Mrs. Alma, Raymond Reneau, Walter Belisle, Nicole McDougal, Linda Appelgate, and Michele Seeley.

2 Geology

2.1 Introduction

Principal fieldwork was carried out in December 2002 but additional data were collected during all subsequent REA fieldwork. This report builds upon the 2002 Initiation report (Meerman & Holland, 2002) but has been rewritten based on additional information.

There are no published geological studies that deal specifically with the Spanish Creek Wildlife Sanctuary (SCWS), apart from the overview geological map of Belize (Cornec, 1985, 1986, 2002, represented in figure 3 below). The study by King et al (1992) provides an important source of information on the soils, the underlying geological formations of this area and the general evolution of landforms in Northern Belize. Further geological information can be gleaned from various unpublished sources, e.g. oil well reports (Rancho Dolores -1, Anchutz well report) and associated surveys [to be found in the library of the geology & Petroleum Department, Belmopan]. The entire area of SCWS is included in an oil prospecting license for Belize Natural Resources Ltd.

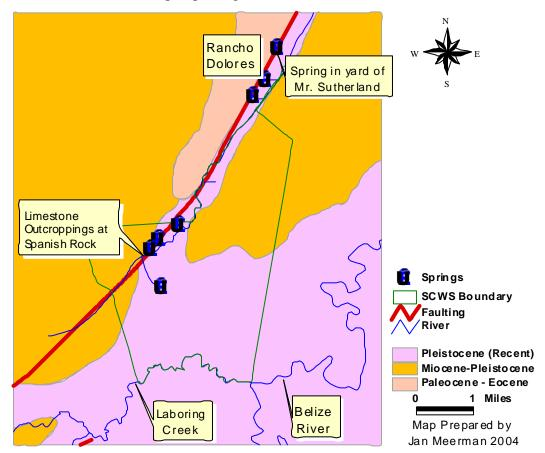


Figure 3. Geology of the Spanish Creek Wildlife Sanctuary

2.2 Geological setting

The SCWS is located in the southern part of the northern coastal plain of Belize. In geologic terms this coastal plain is underlain by several thousand meters of limestones deposited in a shallow marine basin known as the Yucatan Carbonate Platform. This vast limestone basin extends from the northern edge of the Maya Mountains northwards into Mexico and essentially comprises the bedrock of the entire Yucatan peninsula and into the Petén of Guatemala. As a depositional basin the Yucatan Platform existed from the early Cretaceous into the latest Tertiary, almost 100 million years. The limestone bedrock found in the SCWS is believed to have been deposited 24-5 million years ago during the Miocene.

2.3 Geology along Spanish Creek

The best exposures of the subsoil geology of the SCWS can be seen along Spanish Creek which flows northwards through the area. Around Rancho Dolores the banks of the creek show little other than typical overbank deposits of clay and silt deposited during flood stages of the creek (recent Pleistocene).



Figure 4. Limestone outcroppings just south of Spanish Rock

However, 6.5 kilometers upstream (south) of Rancho Dolores Miocene limestone bedrock is exposed beneath a 5 m (approximately 15 feet) thick clay sequence. The upper 2 meters or so of the clay are brown, grading downwards into plastic, grey clay. This clay uncomfortably overlies a tan, dense, re-crystallized and well bedded limestone. The uppermost layers of the limestone appear to be less distinctly bedded and friable¹. Beneath this layer, the limestone is very hard and can only be broken with a hammer. The texture of a freshly broken surface of this limestone, when seen through a hand lens, is best described as sucrosic². This is typical of limestones affected by the solution and redeposition of calcium carbonate as small crystals into minute pore spaces in the limestone quarry just west of Rancho Dolores (on Paleocene – Eocene deposits) shows an excellent example of highly re-crystallized and karstified limestone. Fine, large crystals of calcite (mineral collector quality) are abundant in this quarry. Reddish brown paleo³-soils fill small caves and other solution fissures in the limestone.



Figure 5. "Spanish Rock"

At Spanish Rocks, 7 kilometers south of Rancho Dolores on Spanish Creek, the limestone bedrock forms prominent outcrops on the banks and in the creek (fig. 5). On the west bank of Spanish Creek the layers or beds of limestones can been seen to be tilted into the river. This tilting is caused by a NE-SW trending fault that has created the northeast course of the river. Also here, just south of Spanish Rocks the Spanish Creek splits into two main tributaries, and faulted and weakly folded, bedded limestones are well exposed near the confluence.

Towards the south of the SCWS, nearing Laboring Creek, the soils become more shallow and limestone outcroppings become visible in the landscape. This may be due to sheet erosion during rainy season which has scoured off much of the top soil (see under chapter 3: Hydrology).

Tectonics⁴ have played an important role in forming the landscape of the SCWS. As pointed out by King et al (1992) "Spanish Creek provides the most spectacular drainage reversal. Firstly, instead of continuing into Western Lagoon, it breaches the interfluve⁵ to drain towards Northern Lagoon (Crooked Tree Lagoon System), and then reverses direction completely to drain south through Black Creek to join the Belize River.

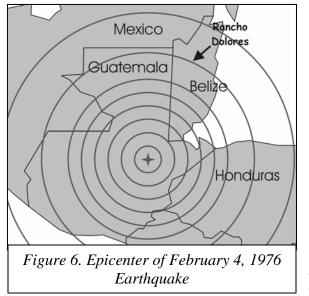
¹ Crumbly

² Appears like cemented grains of sugar

³ Fossilized

⁴ Faulting

⁵ The region of higher land between two rivers that are in the same drainage system.



The faulting is also demonstrated by a number of small springs situated just west of the Spanish Creek. These springs are exactly in line with the geological fault line (fig 3). One of these springs (no more than a seepages really), is situated in the front yard of Mr. Alvin Sutherland plot. Interestingly, Mr. Sutherland claims that this spring hadn't been always flowing. It suddenly opened in February 4, 1976 immediately after a strong earthquake (Magnitude 7.5) in Guatemala (fig. 5) in which 23,000 people were killed in that country. Mr. Sutherland remembers the day exactly since his wife was giving birth that day.

3 Hydrology

The main source of Spanish Creek is formed by a number of small springs (fig. 7) situated in the Southern Half of the SCWS and in the Rio Bravo Conservation and Management Area.



Figure 7. Springs feeding the eastern branch of the Spanish Creek.

In addition, the Spanish Creek is augmented by springs that occur along a NE-SW trending fault line (See Chapter 2 on Geology). The actual source of the water flowing out of these creeks is unclear but given the outcrops of heavily karstified limestone in upstream Spanish Creek it is likely that the source is from an underground cave system. This water may or may not originate in the actual Spanish Creek Watershed.

The Spanish Creek/Rancho Dolores area is clearly part of the Belize River watershed. Within this watershed, the Spanish Creek has it's own "sub"-watershed. Given the limited contour information available, it is very difficult to precisely delineate the actual Spanish Creek watershed but an approximation is given in figure 8.

In addition to the spring water, a source of water for the Spanish Creek is certainly water originating from the Spanish Creek watershed itself. During heavy rainfall, this contribution

will also be from sheetflow⁶ draining into the creek system. The contributions of the actual watershed, combined with the cave/spring input are modest as is shown by the fact that even in the rainy season, the water in the Spanish Creek is very much near stagnant. This apparently minimal input can not explain the, sometimes massive, floods that are experienced on nearly annual basis. According to many residents of Rancho Dolores, these floods can be explained by the fact that there supposedly exists a direct link between Laboring Creek and the Spanish Creek. Such a direct link does not exist but yet there appears to be some truth in this assumption.

Along the upper reaches of the Eastern Branch of the Spanish Creek, we found signs of massive sheetflow. These signs existed of leaves, branches and other organic debris deposited on one side of trees and shrubs. Interestingly, these signs were found on the high banks overlooking the stream, approximately 20 ft above the actual creek bed! The general direction of this sheetflow was South to North.

⁶ Water flowing on top of the soil surface.

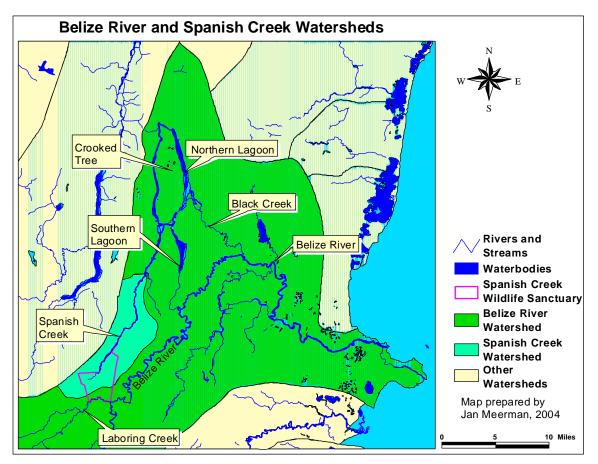


Figure 8. Belize River and Spanish Creek Watersheds

A plausible explanation for this sheetflow would be overflow from Laboring Creek during times the Belize River (and thus the Laboring Creek) are flooded. At such moments, The Belize River/Laboring Creek would indeed have a link with the Spanish Creek, not by means of an actual tributary/stream but through a shallow sheet of water overflowing the Laboring Creek into the Spanish Creek drainage.

Even during the rainy season the Spanish Creek can have any appearance of a stagnant creek, with barely if any flow. The explanation for this is that the water level in the Spanish Creek is not normally the result of actual water input but more by the ability of the water to flow out of the system. The Spanish Creek drains in the Crooked Tree Lagoon system and from there on drains through the Southern and Northern Lagoon to the Black Creek and then into the Belize River. In essence, high water levels in the Spanish Creek reflect backed up waters from the Crooked Tree Lagoons.

Conclusion is that, although the creek system is an important feature of the SCWS, it is largely influenced by processes well outside the project area.

4 Vegetation/Ecosystems

4.1 Terrestrial Ecosystems

Vegetation is relatively easy to monitor. Although the state of the vegetation cover is never stable, they are usually so slow to occur that it does not really matter whether a survey is carried out on a particular time of day or during particular weather conditions.

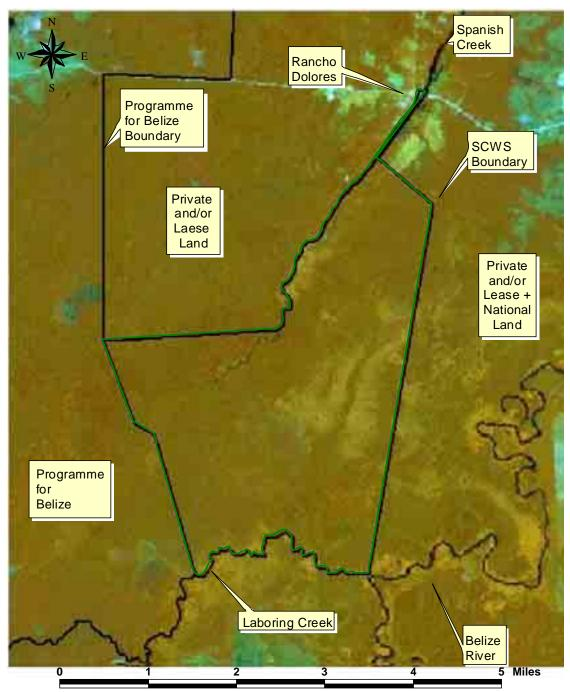


Figure 9. Landsat TM5 Satellite image. Path 19, Row 48. Date: 2001/03/07. Spectral Bands 453 (RGB). Overlay of Protected Area Boundaries.

In some cases it may differ during different times of the year, some vegetation types, such as herbaceous types may change considerably over the year. For forest vegetation types, this is a less pressing issue, except in the case of forest fires (as was the case in the SCWS) and apart from the fact that flowering is usually not spread evenly over the year and many plant species are easiest identified when flowering.

Vegetation cover is easiest assessed by interpreting satellite images. A great problem is that most satellite images of Belize are troubled by heavy cloud cover. The Landsat satellite makes a pass over Belize approximately twice per month and it is rarely so that a particular site under study is cloud free at that one particular moment.

Since the project area is relatively small, it was possible to find a fairly recent (2001) coverage in which the project area was clear. This Landsat image needed to be "geo-referenced" in order to fit the projection used in Belize (namely UTM 16, NAD 27). The image was geo-referenced by Chris Hecker, International Institute for Geo-information Science and Earth Observation (ITC), The Netherlands. The result is presented in figure 9 (with an overlay of the protected areas boundaries):

The methodology used for the vegetation transects has been adapted from the methodology used by the Forest Planning and Management Project in Belize (Shawe, 1997). This methodology involved the opening of a 200 meter long (and in this study, straight) line through the vegetation under study. Care was taken not to remove any of the trees along the transects. The cut line only served to facilitate access. The actual transect consists of a 4 m wide band along the cut line (2 m to the left, 2 m to the right). For practical purposes, the 200 m long transect was divided into 20 separate, 10 m long segments. Within this transect, all trees with a diameter at breast height (dbh or approximately 1.30 m height) of more than 10 cm were counted, dbh measured and where possible identified. Only those stems were counted that had their base within the transect (important in the case of leaning trees).

An attempt was made to have two transects in each of the main habitats (lowland, slope, ridge). With the data thus obtained, several biodiversity indices were calculated using BioDiversity-Pro® software (version 2) written by Natural History Museum and the Scottish Association for Marine Science (1997). For each transect: these indices included (definitions from Ludwig and Reynolds, 1988)

- a) The number of species (N0),
- b) the Shannon's diversity index (H') in which a higher figure indicates a higher diversity,
- c) The level of evenness (E1 or J'), which looks at the number of individuals per species and in which a high evenness (nearing1) indicates a high diversity and uneven communities receive a figure nearing 0. and finally
- d) The rarefraction at sample size of 20 30 trees which is the number of species had the sample size been 30. All these biodiversity data are useful when comparing different sites. In conjunction with these biodiversity indices, the dominant tree species (> 10% of total) were noted.

Also per transect a number of structural data can be abstracted such as

a) The average stem dbh,

- b) The number of multi-stemmed trees,
- c) The number of dead trees and
- d) The space per living tree in m2. These data also give some indication on the dynamics of the transect (large dbh and no dead trees: static; many multi-stemmed and dead trees: dynamic).

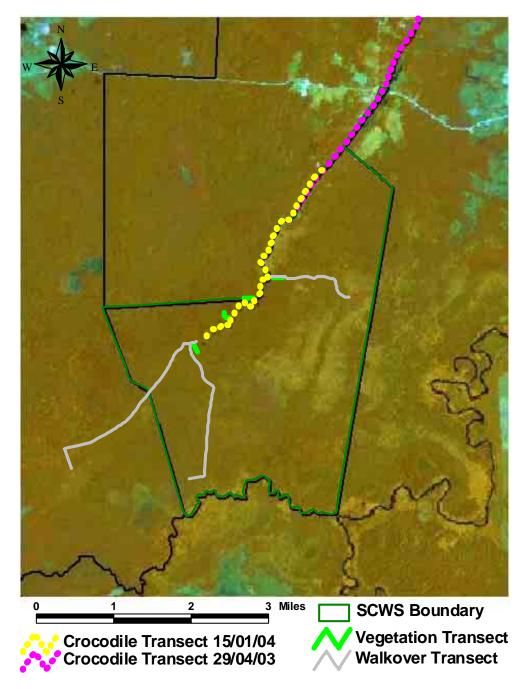


Figure 10. Transects and surveys carried out during the SCWS-REA.Overlay on Landsat TM5 Satellite image. Path 19, Row 48. Date: 2001/03/07. Spectral Bands 453 (RGB). Also indicated Protected Area Boundaries

4.2 Results

A total of 219 plant species were identified at least up to genus name (appendix 2). This number includes the species identified on the transects (appendix 1) but also includes some species that were noted elsewhere in the park. Clearly, this number is not exhaustive, many more plants (especially herbs) remain to be recorded. But at least, some of the more dominant tree species can be expected to have been identified. The list of species can be found in the appendix.



Figure 12. Mr. Augustin Howe with Christiana africana sample

One of the more interesting finds was the tree Christiana africana of the Tiliaceae family. This tree has a very unusual distribution. It is found commonly in Africa (hence the name) but also in Brazil and a few isolated locations in Central America. The tree had been reported from Belize on previous occasions (Orange Walk District) but it is considered rare. Some authors (Balick et al, 2000), consider it an introduced species. The location where it was found in the SCWS (proposed medicinal

trail) can not easily be explained as resulting from cultivation. Whatever it's origin, the species appears to be established in Belize, even if it remains rare.

Another special species is the vine *Corynostylis arborea* from the Violaceae (Violet) family. This vine is rarely reported but is very common in the tangled vegetation along the shores of the Spanish Creek. The flowers have a very unusual shape. The fruits are rounded and about 2" in diameter and is sometimes referred to as "Monkey Apple".



Figure 11. Flowers of the "Monkey Apple" Corynostylis arborea.

One species: *Swietenia macrophylla*, Large-Leaved Mahogany, is listed as Vulnerable in the 2001 IUCN Red List. This species has been subject to heavy logging pressure, and adult specimens are now uncommon in the SCWS.

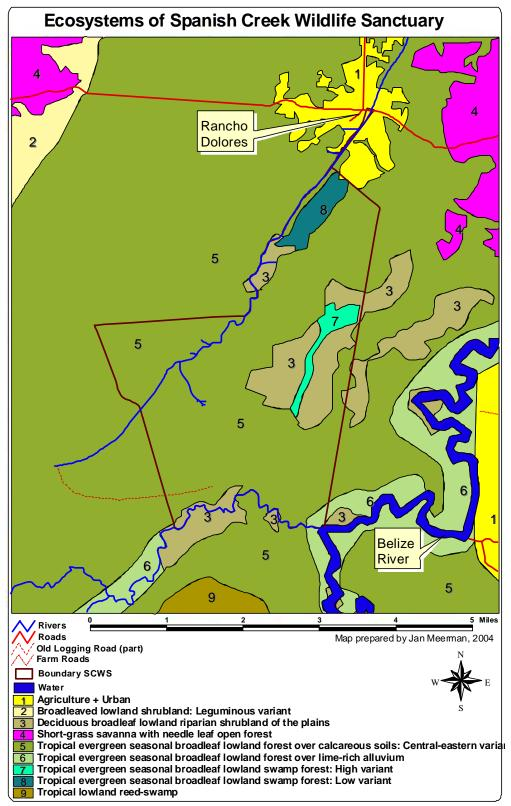


Figure 13. Ecosystems of Spanish Creek Wildlife Sanctuary

Vegetation was assessed along 3 walkover transects (appendix 2) and 4 vegetation transects (appendix 1 & 2) following the methodology outlined earlier in this chapter (see map in figure 10). The walkover transects served mainly as a methodology to quickly assess larger areas, while the actual vegetation transects gave detail of selected portions of the project area.

Based on the walkover transects, five main ecosystems were recognized in the Spanish Creek Wildlife Sanctuary. These ecosystems are characterized as follows:

Table 1. Ecosystem descriptions (based on Meerman & Sabido, 2001): Tropical evergreen seasonal broadleaf lowland forest over calcareous soils: Central-eastern Variant. UNESCO Code: IA2a(1)(b)CE

Geology and soil: Over calcareous rock. Mostly well drained.

Fire exposure: Limited to areas with slash and burn cultivation.

Description: Level, fairly well drained forest 15-20 m tall on limestone soils, locally deciduous.

Frequent plant species: include Acacia spp., Bursera simaruba, Coccoloba spp., Crysophila stauracantha, Cupania sp., Guettarda combsii, Lonchocarpus castilloi, Manilkara zapota, Pouteria sp., Sabal mauritiiformis, Simarouba glauca, Swietenia macrophylla and Vitex gaumeri.

Local SCWS conditions: The most important and widespread ecosystem. Locally strongly dominated by Cohune *Attalea cohune*.

Deciduous broadleaf lowland riparian shrubland of the plains. UNESCO Code IIIB1b(f)P

Geology and soil: Found on alluvial deposits. Outcrops of calcareous rock occur, but generally the alluvial deposits are deep and there is no bedrock visible. The soils are mostly well drained.

Fire exposure: Frequently exposed to human induced fires.

Description: Found along riversides where disturbance may be natural, such as the displacement by a river after flooding, or it may be anthropogenic as when land is cleared and left fallow.

Frequent plant species: Tall graminoids (reeds, rushes, and sedges) mix with shrubs, and many types of ruderal communities.

Local SCWS conditions: Strongly dominated by Spiny Bamboo *Guadua longifolia*. Much of this ecosystem, where along the Spanish Creek, burned during the 2003 fire event.

<u>Tropical evergreen seasonal broadleaf lowland swamp forest: High</u> <u>variant.</u> UNESCO Code: IA2g(1)(a)T

Geology and soil: Over calcareous rock. Ill drained

Fire exposure: Limited to areas with slash and burn cultivation.

Description: This forest type is low in stature with a broken canopy with a distinctive deciduous element. Where the canopy is open there is a distinctive herbaceous layer dominated by sedges sometimes including *Scleria bracteata*.

Frequent plant species: Frequently encountered trees include Amyris elemifera, Bactris spp., Bucida buceras, Calophyllum brasiliense, Croton pyramidalis, Croton reflexiflora, Dracaena americana, Metopium brownei, Coccoloba reflexiflora, Coccoloba acapulcensis, Coccoloba cozumelensis, Manilkara zapota, Gliricidia sepium, Ouratea nitida, Sabal mauritiiformis, Simarouba glauca, Swietenia macrophylla and Zygia sp. Thick woody vines are sometimes present. Includes some areas that are locally called "bajos". Logwood Haematoxylon campechianum, typically occurs in the wetter, more open sections.

Local SCWS conditions: Limited to a narrow strip in the east of the project area (along old stream course?) Dominated by Swamp Kaway: *Pterocarpus officinalis.*

Tropical evergreen seasonal broadleaf lowland swamp forest: Low variant. UNESCO Code: IA2g(1)(a)L

Geology and soil: Generally over calcareous rock. Some hog-wallow micro-relief exists as a result of repeated wetting and drying of the soil. Ill drained, often waterlogged for part of the year.

Fire exposure: Limited to areas with slash and burn cultivation.

Description: Swampy stands of low, thin stemmed trees and shrubs without emergents.

Frequently encountered trees include Acacia sp., Acoelorraphe wrightii (usually occurring in dense clumps), Bucida buceras, Calliandra sp., Calyptranthes sp., Cameraria latifolia, Chrysobalanus icaco, Clidemia sp., Crescentia cujete, Erythroxylum guatemalense, Haematoxylon campechianum, Hampea trilobata, Helicteres guazumifolia, Hirtella racemosa, Hymenocalis littoralis, Licania hypoleuca, Miconia spp., Mimosa hemendieta, Mouriri exilis, Rinorea sp., Xylopia frutescens and Zygia sp.

Local SCWS conditions: Restricted to a narrow piece along the eastern shore of the river, close to Rancho Dolores. Was dominated by low shrub, mainly Logwood brush: *Dalbergia glabra*. The entire ecosystem was burned during the 2003 fire event.

<u>Tropical evergreen seasonal broadleaf lowland forest over lime-rich</u> <u>alluvium</u>UNESCO Code: IA2a(1)(b)K

Geology and soil: Soils are deep, calcium rich and usually sandy. Moderately well drained

Fire exposure: Limited to areas with slash and burn cultivation.

Description: This very mixed assemblage is found on the middle terraces of many rivers and streams.

Frequent plant species: Frequently encountered species are: Acoelorrhaphe wrightii, Atalea cohune, Bactris major, Bactris mexicana, Belotia campbellii, Calathea lutea, Calophylum brasiliense, Ceiba pentandra, Chrysophyllum oliviforme, Coccoloba belizensis, Coccoloba schiedeana, Costus guanaiensis, Cupania belizensis, Desmoncus orthacanthos, Ficus sp., Guarea sp., Hampea trilobata, Heliconia latispatha, Luhea speciosa, Lysiloma bahamense, Manilkara sp., Maranta arundinaceae, Pimenta dioica, Pouteria sp., Pterocarpus rohrii, Sabal mauritiiformis, Samanea saman, Schizolobium parahybum, Simarouba glauca, Spondias mombin. Stemmadenia donnell-smithii, Swietenia macrophylla. Tabebuia rosea. Tabernaemontana arborea, Virola koschnyi, Vitex gaumeri, Vochysia hondurensis, Zanthoxylum sp., Zuleania guidonia. The species are a mixture of lowland, moist dependent and somewhat more drought tolerant species.

This ecosystem appears to be a favored habitat for the Yucatan Black Howler Monkey *Alouatta pigra.*

Local SCWS conditions: Restricted to the Belize River shores, and of minimal importance in the SCWS. Within the project area , the ecosystem was not surveyed.

The most widespread ecosystem is the "Tropical evergreen seasonal broadleaf lowland forest over calcareous soils: Central-eastern Variant" This is a broadleaf forest over soils based on limestone. The ecosystem is not homogenous. The lack of relief causes many swampy spots with a vegetation that could conceivably be labeled a "swamp forest", but in general these swampy spots are too small or too ill defined to warrant separation. The wet spots are typically characterized by a "hog wallow⁷" relief of the soil and an abundance of Pokenoboy (*Bactris*) palms, Kaway (*Pterocarpus officinalis*) and Spiny Bamboo (*Guadua longifolia*).

The dryer sections of the forest have a more diverse vegetation but are characterized by Cohune palms (*Attalea cohune*), at places Cohune is so dominant and the forests is called a "Cohune Ridge"

In an attempt to distinguish different vegetation types in the dominant broadleaf forest, vegetation transects were conducted in forest "types" that appeared somewhat different based on the available satellite image. The results of the transect comparisons are discussed in table 2. The full transect details can be found in appendix 1.

⁷ Soil characterized by an uneven micro-topography caused by frequent wetting (swelling) and drying (shrinking) of the soil.

Index	MedTrail	EastTran	WestTran	Cohune Ridge
Date	Date: 01/15/2004	Date: 04/30/2003	Date: 05/01/2003	Date: 11/19/2003
Location	UTM 323881/1934240	UTM 326391/1935588	UTM	UTM: 324515/1934881
Forest type	Low Forest	High Forest	High Forest	High Forest
Canopy height	canopy 15 m high	canopy 25 m high	canopy 25 m high	canopy 25 m high
Understory	Understory fairly dense, some seedlings, soil brown	Understory fairly dense, some seedlings, soil brown	Understory open, some seedlings, soil brown, shallow over limestone fragments	Understory dense, some seedlings, many shrubs. soil black
N ₀ = Number of species	17	22	22	18
Shannon H' Log Base 2.718	2.541	2.933	2.85	2.511
Evenness E1 (Shannon J')	0.897	0.949	0.922	0.869
Rarefraction at 20 individuals	12.3	14.5	13.7	11.1
Rarefraction at 30 individuals	16.0	18.9	18.0	14.1
Stems >10 cm dbh (incl. vines)	39	40	42	50
Average stem dbh in cm	19.9	24.3	24.9	26.7
Number of trees (non vines)	39	67	76	58
Number of multi-stemmed trees	0	1	0	0
Number of dead trees	5	1	0	0
Space per living tree in m ²	20.5	20.0	19.0	16.0
Total species	53	23	22	18
Dominant tree species (> 10% of total, >10cm dbh)	Attalea cohune, Sabal mauritiiformis	Attalea cohune, Swartzia cubensis	Attalea cohune	Attalea cohune, Pterocarpus officinalis
Dominant woody species	Attalea cohune	Attalea cohune	Attalea cohune	Attalea cohune, Pterocarpus officinalis
Largest biomass	Attalea cohune, Sabal mauritiiformis	Attalea cohune	Attalea cohune	Attalea cohune, Pterocarpus officinalis

Table 2. Results of four vegetation transects in Spanish Creek Wildlife Sanctuary

The results from these vegetation transects show a fairly average biodiversity, when compared with similar data from other sites in Belize (table 3). The biodiversity figures are highest in the "eastern" and "western" transects and lowest in the "cohune ridge". It should be noted that the "cohune ridge" transect was chosen because of the high density of Cohune palms. In other words, a "real" cohune ridge. The figures however, show that this site is not appreciably different from the other sites. All sites actually had Cohune as the dominant species. All vegetation transects should thus be classified as "Tropical evergreen seasonal broadleaf lowland forest over calcareous soils: Central-eastern Variant". A cluster analysis (figure 14) confirms the similarity between the four sites.

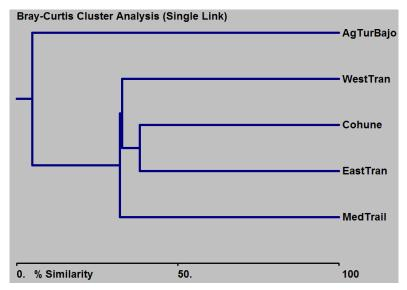


Figure 14. Cluster dendogram showing similarity between the 4 vegetation transects in the Spanish Creek Wildlife Sanctuary. One random sample from another transect (here Aguas Turbias NP, Orange Walk District) has been included as an "anchor" to test relative similarity.

	Toledo: Conejo high forest	Toledo: Temash "dry hill" forest	Cayo district: Maya Ranch, Karst Hill	Stann Creek: Mayflower Lowland (TauWitz)	Aguas Turbias Swamp forest, high variant	Aguas Turbias High forest over Calcareous Soils
$N_0 = Number of$ species	28	25	20	12	23	20
<i>Ĥ'</i> =	3.19	2.98	2.74	2.21	2.9	2.8
Shannon's div. index						
Rarefraction at sample size of 20 trees	16	10	13	9	14	13
Rarefraction at sample size of	23	13	16	11	18	17
30 trees Living stems > 10 cm dbh	37	63	52	40	47	39
Average stem dbh in cm	22	17	19.08	24	19.9	21.4
Number of trees (non vines)	43	71	52	66	123	55
Space per living tree in m ²	21.6	12.7	15.4	20	17	20.5
Total species	40	39	40	56	63	28
Dominant tree species (> 10% of total, >10cm dbh)	Guatteria sp., Laetia sp.	None	Dendropanax arboreus	Inga sp., Trichospermum grewiifolium, Guazuma ulmifolia	Manilkara zapota, Eugenia sp.	Pouteria reticulata, Trichilia minutiflora
Dominant woody species	Guatteria sp., Laetia sp., S. mauritiiformis	None	Dendropanax arboreus	Attalea cohune, Casearia	Manilkara zapota.	Pouteria reticulata.
Largest biomass	Matayba opositifolia	Licania hypoleuca	Dendropanax arboreus	Inga sp., Musa balbisiana, Trichospermum grewiifolium	Manilkara zapota	Pimenta dioica

An important issue in the discussion of the ecosystems is the fire that occurred in the area during April/May 2003. An overflight was made on September 16, 2003 in order to assess the extent of the damage. Based on this overflight it is estimated that this fire destroyed 2035 acres of forest of which 872 acres within Spanish Creek Wildlife Sanctuary (figs. 15 & 28). In addition the fire also destroyed two of the vegetation transects. These transects are thus no longer available for future research. For a more comprehensive discussion of this fire event see the section on threats.



Figure 15. Fire damage in and near the SCWS, 3 months after the fire. Looking towards the west. September 16, 2003. Picture: J. C. Meerman..

4.3 Aquatic Ecosystems

The draft "Belize Aquatic Systems Map" (Esselman et al. 2003) lists two classifications for the Spanish Creek.

- 1. "Headwater Stream" for the lower reaches of the river and
- 2. "Freshwater Lagoon Complex" for the upper reaches (around Rancho Dolores).

The 2nd classification type may seem surprising, but the lower reaches (starting just south of Rancho Dolores) does have certain lacustrine⁸ elements. The water is slow flowing if not stagnant during most of the year and the water level is influenced by the nearby lagoon systems rather than by actual stream input (see section on Hydrology).

Also these two classifications match very well with the (aquatic) ecosystem classifications described in the Belize Ecosystems Map (Meerman & Sabido 2001)(Table 4).

Table 4. Aquatic Ecosystem Descriptions Based on Meerman & Sabido, 2001. Rooted underwater communities of flowing water

Geology and soil: Variable

Water Regime: Inundated year through but water level may fluctuate strongly.

Description: Related to "Rooted floating leaf communities of fresh water lakes", but in flowing water and without the floating leaf component. Little researched in Belize and mostly too limited in extent to be mapped.

Frequently encountered species: Common species in the New River include Vallisneria americana and Cabomba palaeformis. Habitat of the endangered Central American River Turtle Dermatemys mawi.

Local SCWS conditions: Ecosystem starts just south of Rancho Dolores. Only aquatic plant is *Cabomba palaeformis*. Home of the "Jute" snail *Pachychilus glaphyrus*.

Rooted floating leaf communities of fresh water lakes

Geology and Soil: Variable

Water Regime: Inundated year through but water level may fluctuate strongly. Some lakes my occasionally dry up during the dry season.

Description: Distinctive aquatic assembly of freshwater lakes, lagoons and slow flowing rivers. Due to its often linear occurrence difficult to map but to be expected in most shallow freshwater habitats. Good examples can be found in the New River and Crooked Tree Lagoons.

Frequently encountered species: Typical species include *Nymphaea ampla*, free floating *Utricularia* spp. and blue green algae The shores are often rimmed with *Eleocharis* spp.

Local SCWS conditions: Near shore areas of the Spanish Creek once it becomes wider belongs to this eocystem. Typical aquatic plants include *Utricularia foliosa* and *Nymphaea ampla*. Home of the large Applesnail *Pomacea flagellata*.

⁸ Lake

Headwater stream:

It is difficult to pin down the transformation point of "headwater stream" to "Freshwater Lagoon Complex". But it occurs somewhere between the locations of the Eastern and Western vegetation transects (Fig 10). Clearly everything upstream from Spanish Rock is "Headwater Stream".

The Headwater stream has little or no submerged vegetation. The only species noted was *Cabomba palaeformis*. The water here is shallow and there is usually some flow, even when it is dry. This flow is most obvious where limestone surfaces.

The "Jute" snail *Pachychilus glaphyrus* is a conspicuous component especially further upstream, above the confluences of the two main branches of the Spanish Creek. The fish fauna consists mostly of smaller fish species such as *Cichlasoma meeki*, *Cichlasoma salvini*, *Cichlasoma spilurum*, *Astyanax aeneus*, *Heterandia bimaculata and Xipophorus helleri*. Based on local information, it is possible that *Cichlasoma intermedium* can be found here as well.

Crocodiles *Crocodylus moreletii*, do occur here. But during the survey we could confirm only immature individuals. The Hickatee *Dermatemys mawii* should also be expected here. But could not be confirmed during the REA (See section on Reptiles).

Freshwater Lagoon Complex:



Figure 16. Utricularia foliosa (Submerged leaves shown). The dark dots on the fine leaves are "bladders" that are capable of trapping and digesting tiny aquatic organisms. The yellow flowers are produces above the water surface.

In the lower reaches of the Spanish Creek there is often barely any current except during wet periods. Vegetation is dominated by the water lily *Nymphea ampla*. Other

submerged vegetation includes *Cabomba palaeformis* and the carnivorous *Utricularia foliosa*. *Salvinia minima* is an uncommon free-floating plant.Typical partly submerged vegetation just below the shore line includes the "prickle" *Mimosa pellita* and *Solanum tampicense*.

The Applesnail *Pomacea flagellata* is a conspicuous component here and an important food source for much of the aquatic wildlife. An unidentified bivalve was also noted here. The fish fauna is more diverse here than in the headwater stream and includes many "commercial" species that are heavily sought after by the residents of Rancho Dolores. Some species noted here *Anguila rostrata, Ophisternon aenigmaticum, Cichlasoma friedrichsthali, Cichlasoma synspillum, Cichlasoma robertsoni, Cichlasoma uropthalmus, Hyphessobrycon compressus, Oreochromis niloticus, Petenia splendida,*

Poecilia mexicana, Megalops atlanticus, Ictalurus furcatus, Belenox belizanus and Gambusia sexradiata.

The fish fauna is probably depauperate to some extent, given the constant pressure put on it by the local residents. But the more negative conclusions by Walker & Walker (2000) could not be confirmed. Also the presence of a fairly healthy Crocodile population (see section on Reptiles) points to a fairly healthy fish (=prey species) population.

In this part of the river, Crocodiles *Crocodylus moreletii*, do occur and are fairly easily seen. The Hickatee *Dermatemys mawii* should also be expected here, but the lack of any observations indicate that this species might have been hunted to near local extinction (See section on Reptiles).

5 Fauna

5.1 Invertebrates

The most interesting invertebrates recorded (appendix 3) were the mollusks. In the headwater streams, the "Jute" Pachychilus glaphyrus was very common, while in the Lower reaches the Applesnail Pomacea flagellata was abundant. The shells of this species were among the largest the consultant has ever recorded in Belize! Also a bivalve mollusk was noted (*Elliptio* sp.?). All these species are an important source of food for the local wildlife, from Crocodiles through Limpkins and Otters.



Pachychilus glaphyrus Pomacea flagellata *Elliptio* sp.? Figure 17. Some mollusks found in the SCWS

Interesting insects reported from the SCWS are the huge Rhinoceros Beetle and the Harlequin Beetle. Both are inhabitant of large, mature forest tracts and appear to be declining throughout their range as a result of logging and general deforestation.

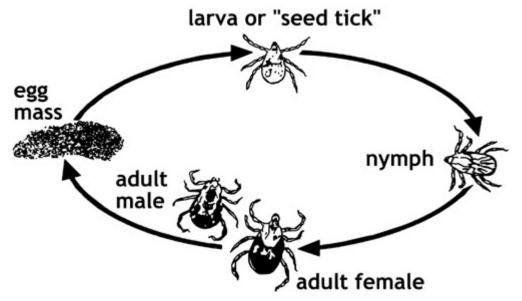


Figure 18. Belizean stamps with insects occurring in SCWS

Unfortunately, ticks (Ixodidae) are also a component of the SCWS. They are particularly bothersome near the visitors center. Particularly during the dry season the tiny "waree" or "seed" ticks are a problem.

To explain this phenomenon it is important to understand the tick's lifecycle: Like many invertebrates (Ticks are related to spiders, they are not insects), ticks molt several times before reaching maturity. Each stage in the tick's life cycle must have a blood meal for the tick to mature into an adult and lay eggs for the next generation. The adult female is fertilized by the male while she is engorging with blood on her last host. She will then drop off the host and, in about 3 to 10 days, begin laying several hundreds of eggs in an egg-mass.

The eggs will hatch within two weeks up to several months, depending on the environment, into the six-legged larvae or "seed ticks." The reason you may get a large number of seed ticks on your body is because of their concentration in the area where the eggs were laid. Ticks are very adept in locating a host by detecting the carbon dioxide that is exhaled and body warmth.



The "seed" or larval ticks will typically climb up a blade of grass and wait, "quest" for a host. Many tick larvae can wait for their first meal for up to about 5 months before they die from starvation. After engorging with blood, the larval tick will drop off the host, shed its skin and change into an eight-legged nymph. The nymph will seek another host, engorge with blood, drop off, shed its skin and develop into the adult stage. The adult usually prefers a large animal such as a deer, horse, dog or human. The feeding is usually done without pain and may take several days for completion. The larval, nymph and adult tick can each survive up to a year waiting for a host.

5.2 Fish

Fish was sampled using most field visits by a small funnel type fish trap. Each visit, 4 such traps were employed at various locations near the then current campsites. Several types of bait were used. But most effective proved to be baiting with segment of active termite nests. Also the catch of a local fisher woman; Mrs. Rita Smith's was sampled and identified.

The total number of fish species recorded during the REA is 19 (see appendix 4). Greenfield and Thomerson (1997) list an additional 6 species for the Spanish Creek, while there may be an additional 2 species based on local information, bringing total to 25 or possibly 27 species.



Figure 19. Some Cichlid Fishes Identified in the Spanish Creek. Pictures: J.Meerman.

Of interest is the Tilapia; *Oreochromis niloticus*, a recently introduced species which is now very common in the Spanish Creek. First records of Tilapia are as recent as 1998. Immediately after the floods caused by Hurricane Mitch in November 1998, large congregations of Tilapia were noted.

Walker & Walker (2000) describe that the initial impression given by Spanish Creek was that the fish population appeared to be depauperate, especially in the lower reaches. Above Spanish Rock fish became more abundant. This observation could not be confirmed but on the other hand, no baseline data exist on which a relative abundance could be based. It is likely however, that given the constant pressure put on it by the local residents, the population density of fish is lower than its natural potential. The small size of the average catch by local fishers (often women), does imply a high pressure.

5.3 Amphibians

The number of amphibians noted was very small (appendix 5). Both *Bufo valliceps* and *Bufo marinus* were noted near Rancho Dolores, but in the actual Spanish Creek Wildlife Sanctuary only two species were recorded. The frog *Rana vaillanti* was noted in low numbers along the smaller tributaries of the Spanish Creek. Calls of Red-Eyed tree frogs (*Agalychnis callidryas*) were recorded near the confluence of the 2 main Spanish Creek Tributaries.



Figure 20. Red-Eyed Tree Frog Agalychnis callidryas

5.4 Reptiles

Relatively few reptiles were observed during the REA (appendix 6). The Basilik lizard or "Cock Maklakka" *Basiliscus vittatus* is fairly commonly seen along the river. The Wish-Willy *Ctenosaura similis* occurs in the village of Rancho Dolores but is not expected to enter the SCWS since this does not provide any suitable habitat for this species. The three most interesting species of the SCWS are the Morelet's Crocodiles, the Hickatee, and the Green iguana.

The <u>Morelet's Crocodile</u> <u>Crocodylus moreletii</u>⁹ was once listed as endangered, but numbers have increased to such an extent that the species is now listed as "Lower Risk" in the 2001 IUCN Red Data List.

This Crocodile is fairly common along the Spanish Creek. Two Crocodile surveys were conducted. One was conducted near the village (figure 10) during the dry season (29



Figure 21. Baby Morelet's Crocodile (15 Jan. 2004)

April 2003) over a distance of 5 km (3.3 miles) and revealed 12 Crocodile "eve-shines" of small to full grown animals which translates into 2.4 Crocodiles per riverkilometer. This is a fairly high number and indicative of a fairly healthy Crocodile population. The second survey was conducted further upstream (figure 10) during high water at the end of the rainy season (15 January 2004), and revealed only 7 crocodile eveshines over a distance of 5 km (3.3 miles). All these were from <1 year old baby crocodiles. This density translates to 1.4 (baby) crocodiles per river km, which is a rather low

number.

The discrepancy between the two surveys can have two explanations:

- 1. The difference in season between surveys: During low water, crocodiles can be expected to be more visible.
- 2. The difference between upstream and downstream habitats: Crocodiles prefer deeper water.

It may appear that the up stream habitat is more conducive for baby crocodiles. The nesting areas should also be sought here.

Recently there are increased reports of crocodiles near the village becoming a nuisance. A very likely explanation for this phenomenon is the fact that people clean their fish in

⁹ Blue colors of Scientific names indicate a hyperlink. When reviewing a digital copy of this document, and while connected to the internet, it is possible to follow this link and receive additional information.

the river (particularly under the bridge) and leave the offal there. This offal serves as an easy food source for crocodiles who are now learning that presence of people equates to free food becoming available. Many of the mentioned "close encounters" could merely be crocodiles waiting for "handouts", more seriously they could become demanding of food, ultimately biting the hand that feeds them.

The <u>Hickatee</u> <u>Dermatemys mawii</u>, is still listed as Endangered (IUCN 2001). Historically, there used to be a healthy population in the Spanish Creek and Rancho Dolores Residents still recall the days when these turtles were common. No Hickatees were noted during the REA and most informants noted that if you wanted one, you needed to buy one from outside the area. Consequently it must be assumed that the species has been hunted to near local extinction.

The <u>Green Iguana</u> *Iguana iguana* was found to be fairly uncommon, but still frequently seen along the lower reaches of the river. Informants noted that this species was not heavily hunted near Rancho Dolores. They are too uncommon here to make hunting profitable. The reason for this scarcity remains unclear. Most likely it is due to the absence of suitable nesting sites (sandy spots), or the too frequent disturbance of such nesting sites.

The SCWS has three more reptile species that are listed in the 2001 IUCN Red List:

<u>Kinosternon acutum</u>, Tabasco Mud Turtle, (Lower Risk /near threatened) <u>Staurotypus triporcatus</u>, Loggerhead (not to be confused with the marine Loggerhead), (Reported in Walker & Walker 2000)(Lower Risk /near threatened) <u>Trachemys scripta</u>, Bocatora, (Lower Risk /near threatened)

Very few snakes were seen. One of these was a Wowla or *Boa Constrictor*. There exists a list of snakes of the Rancho Dolores area provided by Program for Belize but this list may be (partly) based on animals collected outside the actual SCWS. Nevertheless, this list is incorporated in the species list in the appendix but without indication of locality.

Possibly of great importance to several of the Red Data listed reptiles, are the few sand bars that can be found in the Spanish Creek. Such sites are often prime nesting sites for Turtles, Iguanas and sometimes even Crocodiles. These sandbars are formed and maintained during flood events. They fall dry during the dry season but are submerged during most of the wet season.



Figure 23. Sand bar in the dry season (May, 1 2003). Looking south



Figure 22. Same sand bar during the wet season (January 16, 2004). Looking North.

For the benefit of these animals, it is important that such sandbars are protected and disturbance is avoided. Specifically, these sand bars should not be used for camping.

5.5 Birds

During the REA a total of 223 bird species was identified (appendix 9). The RDEDG maintains its own species list and this list contains an additional 25 that we were unable to confirm (some of which may be from outside the actual SCWS). Some of these unconfirmed species are likely to occur, but the RDEDG list also contains some highly questionable species. The combined bird list is presented in the appendix.

This figure is quite impressive for a limited survey such as this. And no doubt, more species can be added with continued data collection.

A total of four bird point counts were conducted (appendix 8). Two of these point count transects followed existing vegetation transects. Each established transect was 200 meters long and as straight as the terrain would allow. Wherever possible, the bird transect was the same as one of the vegetation transects. Birds were counted at five points along the transect, with each point spaced 50 meters apart. Because of the short distance between points, some individual birds could possibly be heard from multiple points along the transect. Every effort was made to not count the same individual twice. Only new individuals encountered at each point were recorded. In a sense, these surveys were modified point counts, in that many species could be heard from all five points along the transect.

Based on these four transects, biodiversity indices were calculated using BioDiversity-Pro® software (version 2) similar to the vegetation transects. The results indicate about average biodiversity indices (table 5) when compared with similar calculations for other sites in Belize (table 6).

Table 5. Point count biodiversity indices for 4 bird transects in the Spanish Creek					
Wildlife Sanctuary					

	Cohune Forest	Low Forest	River 14/1	River 15/1		
$N_0 =$ Number of species	38	31	53	49		
Shannon H' Log Base 2.718	3.44	3.189	3.83	3.757		
Rarefraction at sample size of 20 birds Rarefraction at sample size of 30	16.0	14.4	17	17		
birds	21.8	19.0	23.5	23.4		
Rarefraction at sample size of 40 birds	26.7	22.6	29	28.9		

Table 6. Point count biodiversity indices for some transects elsewhere in Belize.

	Mayflow er Iowland 2	Aguas Turbias Bajo	Barranc o	Midway Quarry	Temash Manicari a Swamp	Crique Sarco High Swamp Forest	Conejo high forest
$N_0 =$ Number of species	42	25	42	38	17	37	46
H' = Shannon's div. index	3.59	3	3.613	3.55	2.689	3.54	3.67
Rarefraction at sample							
size of 20 birds	17	14.9	17.6	18	15.6	18	17
Rarefraction at sample							
size of 30 birds	23	20.1	24.8	25	NA	26	23
Rarefraction at sample							
size of 40 birds	29	25	31.2	32	NA	32	29

When conducting a cluster analysis (figure 24) using the same point count data, both interior forest data (low forest = Medicinal Trail and Cohune Ridge) cluster nicely while the two river transects, not surprisingly, form a separate cluster. Both river transects where conducted on the same location on subsequent days, as an experiment to test the validity of the methodology.

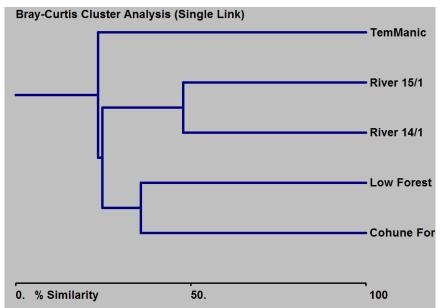


Figure 24. Cluster dendogram showing similarity between the 4 bird transects in the Spanish Creek Wildlife Sanctuary. One random sample from another transect in Belize (here Temash River, Manicaria Swamp, ToledoDistrict) has been included as an "anchor" to test relative similarity.

The 40 most persistently encountered bird (throughout the year, in most habitats, not taking into account the number of birds observed each record), were:

- 1. Black-headed Trogon
- 2. Brown Jay
- 3. Blue-gray Tanager
- 4. Yellow-billed Cacique
- 5. Plain Chachalaca
- 6. Short-billed Pigeon
- 7. Olive-throated Parakeet
- 8. Great Kiskadee
- 9. Lesser Greenlet
- 10. Spot-breasted Wren
- 11. Yellow-winged Tanager
- 12. Yellow-throated Euphonia
- 13. White-collared Seedeater
- 14. Thick-billed Seedfinch
- 15. Grayish Saltator
- 16. Melodious Blackbird
- 17. Great Tinamou
- 18. Turkey Vulture
- 19. Pale-vented Pigeon
- 20. Blue Ground-Dove

- 21. White-fronted Parrot
- 22. Red-lored Parrot
- 23. Slaty-tailed Trogon
- 24. Ivory-billed Woodcreeper
- 25. Dusky Antbird
- 26. Black-faced Anttrush
- 27. Northern Bentbill
- 28. Yellow-olive Flycatcher
- 29. Bright-rumped Attila
- 30. Boat-billed Flycatcher
- 31. Social Flycatcher
- 32. Couch's Kingbird
- 33. White-breasted Wood-Wren
- 34. Long-billed Gnatwren
- 35. Clay-colored Trush
- 36. Red throated Ant Tanager
- 37. Green-backed Sparrow
- 38. Black-cowled Oriole
- 39. Yellow-tailed Oriole
- 40. Montezuma Oropendola

In contrast, the 12 most common birds encountered on the point count transects were:

- 1. Brown Jay
- 2. Northern Bentbill
- 3. Red-throated Ant-tanager
- 4. Rufous-tailed Hummingbird
- 5. Gray Catbird
- 6. Red-lored Parrot

- 7. Lesser Greenlet
- 8. Spot-breasted Wren
- 9. Ivory-billed Woodcreeper
- 10. Woodthrush
- 11. Orchard Oriole
- 12. Red-legged Honeycreeper

Two bird species have been recorded in the SCWS that are listed in the 2001 IUCN Red Data Book. These birds are:

<u>Amazona oratrix</u>¹⁰, Yellow headed Parrot (Endangered). And <u>Crax rubra</u>, Great Curassow (Lower Risk /near threatened). The Yellow headed Parrot is probably not a resident in the sanctuary but an infrequent visitor from nearby savanna's. The Great Currasow is certainly resident but was found to be very rare. This rarity probably being a result from heavy hunting pressure.



Figure 25. Agami heron (picture Arthur Grosset)

The most noteworthy bird recorded was no doubt the Agami heron (fig 25). This rare bird was seen in good numbers (7 during a single river trip!) during late April and early May 2003.

The presence appears to be seasonal. Very few birds were seen during other visits (3 only in August). Jones (2003) mentions that they are present throughout Belize during the "dry" season. He also lists nesting colonies in the Toledo district. The species is apparently not known to nest in the Spanish Creek area.

The relative abundance of this bird could prove to be a main attraction for the SCWS.

The bird diversity in general, especially along the Spanish Creek is probably the main tourist attraction of the SCWS.

¹⁰ Blue colors of Scientific names indicate a hyperlink. When reviewing a digital copy of this document, and while connected to the internet, it is possible to follow this link and receive additional information

5.6 Mammals

Spanish Creek Wildlife Sanctuary appears to be home to a typical assortment of Belizean forest fauna (species list in appendix 9). Most conspicuous are the Black Howler Monkeys (*Alouatta pigra*¹¹, Endangered – IUCN 2001) which were heard and often seen during every single trip into the sanctuary. Every now and then there are reports of Spider Monkeys. Linda Appelgate reported seeing a single Spider Monkey in August 2003. But these are clearly infrequent events and refer to animals separated from their family troupes. Spider Monkeys appear to have a more permanent home along the Spanish Creek a little North of Rancho Dolores.



Figure 26. Tapir Track, 17 January 2004.

At night we had a few observations Kinkajou and Four-eyed of opossum in lower numbers than expected. Based on tracks and sightings, occasional smaller mammals such as Agouti and Armadillo are fairly common. Tracks of Gibnut (Paca) are less commonly found. Toward the south of the SCWS, wildlife sightings and tracks appear to become more common which could be explained through a decrease in hunting pressure. Here tracks of Antelope (Mazama americana IUCN Red Data listed as "Data Deficient"), Coati, Collared Peccary, White-

lipped Peccary and Tapir (*Tapirus bairdii*, Endangered) are easy to find. In the River, we had one observation of a Neotropical River Otter (*Lontra longicaudis* IUCN Red Data listed as "Data Deficient")

With this presence of potential prey mammals, predators are usually not far behind. Indeed we found occasional tracks of Ocelot, Puma (*Puma concolor*, Near Threatened) and/or Jaguar (*Panthera onca*, Near Threatened). Particularly during the Walkover transect in January 2004, several sets of tracks were found in the south towards the Laboring Creek.

Based on the frequent finds of shotgun cartridges, there appears to be considerable hunting pressure in the SCWS. Also the apparent decrease of wildlife near the village points to a heavy hunting pressure. Also, during the year of the REA, reports reached us of at least one Jaguar and no less than two Tapir being killed inside the sanctuary!

¹¹ Blue colors of scientific names indicate a hyperlink. When reviewing a digital copy of this document, and while connected to the internet, it is possible to follow this link and receive additional information

6 Threats

There are several threats to the SCWS. One of the most important factors is its relatively small size of 5,985 acres. Knowing that many forest animals need vast ranges (table 7) it becomes clear that the SCWS can not survive on its own.

Home ranges	Jaguar	Puma	White-lipped	Tapir
			Peccary (herd)	
Kilometers	$28 - 40 \text{ km}^2$	$200-800 \mathrm{km}^2$	200 km^2	1.25 km riverlength
Hectares	2,800 - 4,000 ha	20,000 - 80,000 ha	20,000 ha	
Acres	7,000-10,000 ac	50,000-200,000	50,000 ac	
Miles	11-15 sq mile	77-310sqml	77 sq ml	0.83 ml
Country	Belize	USA	Peru	Macal River,
-				Belize
Notes	Females use	One or more females		Figure reflects
	smaller	may be included in		optimal
	ranges within male	male home range.		riverine habitat.
	range	_		
Source	Rabinowitz and	Reid, 1997	Reid, 1997	Fragoso 1991
	Nottingham 1986.			

Table 7. Home ranges of some mammal species.

The SCWS in itself is insufficient in size to house a single Jaguar or a single herd of White-lipped Peccaries. Thus, for its wildlife it depends on its neighbors and thus on the maintenance of biological corridors between them.

Actually, the principal role of the SCWS is to act as a biological corridor between the RBCMA, The Crooked Tree WS and the Community Baboon Sanctuary. The links between the latter two conservation areas are over un-protected private and government land. Loosing this corridor functionality due to land development is probably the largest risk to the biological integrity of the SCWS.



Figure 27. Fire in Bamboo patch on April 30, 2003.

Hunting is another obvious danger. There are ample signs that the SCWS is still heavily hunted. Hunting is not only for the traditional "game" species such as deer, antelope, currasow, gibnut and peccary but extends to nearly all forms of wildlife. Recent reports of one Jaguar and two Tapir being shot inside the sanctuary demonstrate this. The low wildlife densities near the village and the extreme scarcity of species such as Hickatee and currasow in the SCWS also show that the current hunting level is not sustainable.

Hunting can not simply be prevented by patrolling. 5,985 acres is still a large area to patrol, and the hunters (to a large extent being from the same community as the SCWS wardens) are well aware of the patrol activities and frequencies. Moreover, most hunting takes place at night when there are no patrols. For this reason, a reduction of hunting is to come from public awareness and less so from physical patrols.

A very serious threat comes from fire. In April 2003, small fires were set in the bamboo patches along the river (for the benefit of collecting gravid Iguanas?) and from there out the fire spread into the broad leaf forest. The fire was further augmented by fires started in May 2003 in a pasture area near the bridge. This fire spread along the river where it joined the other burning area. These fires burned uncontrolled for several days if not weeks. Ultimately much of the shore line vegetation was burned.

To assess the damage, an overflight was made on September 16, 2003. Based on pictures made during this flight, these fires claimed approximately 2035 acres of forest of which 872 acres within Spanish Creek Wildlife Sanctuary.

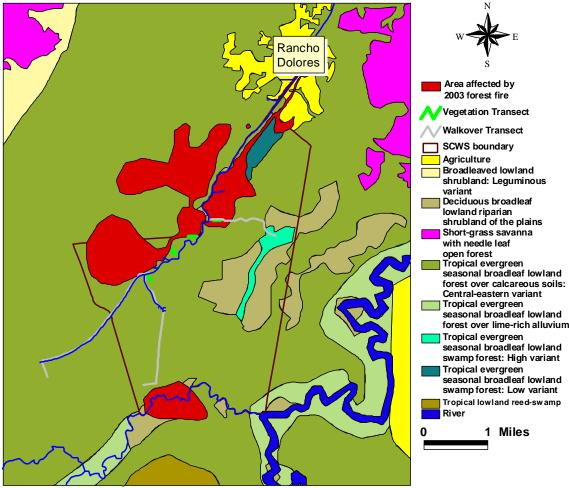


Figure 28. Areas burned during the April/May 2003 fire event.

Fires in broadleaf forests are often ignored and bear no resemblance to the massive blazes that can be seen in burning needle-leaf forests. The fire is usually low, and slowly

creeping through the leaf litter. Often it is possible to walk close up to it and even through it without too much danger. There is usually little "media value" in such fires. Only in areas with Cohune (*Attalea cohune*), the effects can be more dramatic. The abundant leaf



Figure 29. Cohune Ridge, 3 months after the fire

litter under these palms explodes into flames, often igniting the crown and spraying sparks over great distances. In the case of the SCWS, the high Cohune density has no doubt contributed to the severity of the fire. But even in the case of these slow, low fires, the damage can be profound. Trees, especially young trees may appear unharmed but still die over time. The mortality either being the result of direct damage or indirect damage such as increased pathogen access through the fire damaged bark.

Tree mortality as the result of such

slow fires may continue for several years after the actual fire (pers. obs.). Each fire, which leaves more dead or dying trees behind makes the forest even more prone to fire damage (Meerman, 2002).

The fire also destroyed the two vegetation transects conducted up to then, preventing any further research on these sites.

After the fire the forest composition was severely altered. With many trees dead or dying, the amount of light reaching the forest floor increased and lead to a massive germination of secondary growth seeds. Notable was the large amount of wild Papaya *Carica papaya* seedlings sprouting up. In the bamboo patches along the river, vines have taken over and particularly the "Potato Slip" *Ipomoea alba* was the dominant plant species in January 2004. As succession proceeds, this species will no doubt be replaced by other secondary growth species. Eventually, the forest will regenerate. But it will take several decades until all traces of the fire will have disappeared. Meanwhile, the regenerating forest due to its abundance of dead and dying trees as well as abundance of herbaceous growth, is extra at risk for new fires.

7 Touristic potential

7.1 General Tourist Potential

The main attractions of the SCWS are the scenic river with its wildlife. Of the wildlife, the Baboons or Black Howler Monkeys, the Crocodiles and specifically the abundant birdlife are the most important as tourist attractions. There are other more accessible locations offering the same Baboons and Crocodiles and as a marketing strategy for Rancho Dolores focusing on birdlife is probably a good option. Other strong points in favor of Rancho Dolores are the interesting settlement history, the availability of Bread and Breakfast locations and the presence of licensed tour guides. The geology and hydrology of the area provide interesting background information and as such add to the "package".

Weak points are that Rancho Dolores and the SCWS are at the end of a very long road and connections are somewhat problematic. The absence of telecommunications also prevents would be visitors from seeking information and from making bookings.

A viable option could be to attract specialty groups. These could be groups of students doing research or other adventurous tourists that want to go camping in the jungle. In 2003, three "camping platforms" have been erected for this specific purpose. These platforms allow for one or possibly two tents each. Up to now, there has been limited experience as to the effectiveness of these platforms.

A number of trails (among which a medicinal trail) have been proposed. The proposed location of the medicinal trail was made subject to a vegetation transect, but the site did not show a high diversity of medicinal plants. Also the site was rather remote and probably very difficult to reach in the dry season. It is suggested to design a medicinal trail much nearer to the village (a difficult proposition since much of the suitable forest has burned).

Improvements of the tourist potential would require the presence of better (tele-) communications and preferably the establishment of a webpage explaining the virtues and possibilities of Rancho Dolores and SCWS.

7.2 Clay, a resource for handicraft production

The overbank deposits of clay along the banks of Spanish Creek appear to be of high quality. Consideration should be given to the possibility of small scale extraction of clay (away from the creek) and utilization of this resource to produce pottery. Since SCWS will undoubtedly attract tourists, the manufacture of good quality pottery and fired clay objects might form the basis for an economic and sustainable "cottage industry". This type of product is lacking today in Belize. The Department of Trade and Industry is currently examining the potential for developing rock and mineral resources as a basis for a handicraft industry. Information on possible development assistance can be obtained from Department Director Mrs. Nigeli Sosa in Belmopan.

8 Next steps

The obvious next step will be to prepare the management plan for the SCWS. Some considerations for this management plan will need to be a zoning plan.

Based on the findings of this study we propose the zoning as laid out in figure 30. This zoning plan consists of 2 zones, one being the tourism use zone and the other being the wilderness zone. The tourism use zone is also the area affected by the fire, and unfortunately the fire damage will affect the appreciation of this zone.

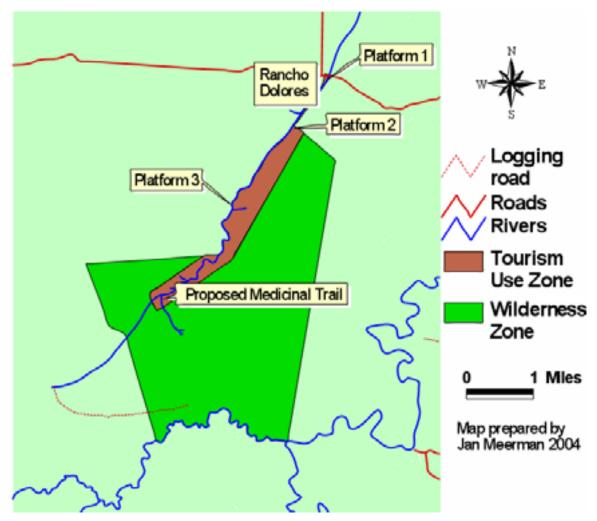


Figure 30. Proposed zonation of the SCWS.

The tourism use zone has already the camping platforms and the river itself is the principal means of access to the sanctuary. The tourism use zone is therefore more or less decided by default. The proposed medicinal trail lies at the far end of the tourism use zone, but it is recommended to find another location for this proposed trail (see section on Tourism potential).

The Wilderness zone needs to be managed as such. With no infrastructure and as few trails as possible. These are the areas of high importance to wildlife and their survival should not be further threatened by trails that only create easy access to hunters.

The river itself should be a management zone in it self. Important issues here are:

- Crocodiles: These are important tourism assets. Yet, in order to prevent conflicts, their presence near the village should not be encouraged (see section on reptiles).
- Fish: These are an important local resource. The entire river south of the bridge is essentially SCWS and out of bounds for fishing. This will be difficult to enforce, but a local extraction and sports fishing zone could be created for the river north of the 3rd platform.
- Turtles: An attempt should be made to establish whether there is still a viable Hickatee population, and management should be put in place to protect this turtle by establishing a no-take zone and respecting closed seasons.
- An investigation should be made into the importance of sand bars as nesting sites for reptiles and facilitate their protection.

Another important topic for the management plan will be the maintenance of the biological corridors between the Crooked Tree Wildlife Sanctuary and the Community Baboon Sanctuary.

A public awareness campaign should also be part of the management plan. In the long run, public participation will be the only way to curb hunting in the SCWS.

A tourism management plan should also be considered in the management plan. Not only on how tourists should behave in the sanctuary but also on how tourists need to be attracted. Special consideration should be given to attracting research students to conduct studies in the SCWS.

9 Literature

- Anschutz well report: Rancho Dolores 1, and associated surveys (unpublished report stored in the library of the Geology and Petroleum Department, Belmopan)
- Balick, M.J., M.H.Nee & D.E.Atha. 2000. Checklist of the Vascular Plants of Belize. New York Botanical Garden Press. 246 pp.
- Brokaw, N. V. L & E. P. Mallory. 1993. Vegetation of the Rio Bravo Conservation and Management Area, Belize. *Manomet Bird Observatory, Manomet, Massachusets*
- Brokaw, N. V. L. & E. P. Mallory. 1989. Natural history of the Rio Bravo Conservation and Management Area *Manomet Bird Observatory*
- Brokaw, N. V. L., E. P. Mallory & P. W. Alcorn. 1990, Trees of Rio Bravo. *Programme for Belize, Belize City*
- Budowski, G. 1966. Fire in tropical lowland areas. Proceedings of the annual tall timbers fire ecology conference. 5: 5-22.
- Cornec, J. H. 1986. Provisional Geological Map of Belize: Belmopan, Belize, Petroleum office.
- Cornec, J. H. 2002. Geological Map of Belize: Geology and Petroleum Department, Belmopan, Belize.
- Cornec, J. H., 1985. Note on the provisional geological map of Belize at the scale of 1:250.000. Belmopan, Belize, Petroleum office. 22. pp.
- Esselman, P., J. Meerman, E. Boles, G. Myvett, J. Higgins, A. Warner, T. Fitzhugh, P. Morgan & R. Frutos. 2003. Belize Aquatic Ecosystems. Draft. <u>http://biological-diversity.info/aquatic-ecosystems.htm</u>
- Fragoso, J. M. & D. I. Rumiz, C. E. Hunter, G. Silva-Lopez, L. Grober and K. 1990, wildlife inventory of the Rio Bravo Conservation and Management Area. Part 1. Ungulates and Primates. *Program for* studies in tropical conservation. University of Florida, Gainesville
- Fragoso, J. M. V. 1991. The effects on hunting on Tapirs in Belize. Pp. 154-162, *in Neotropical wildlife use and conservation* (J. G. Robinson and K. H. Redford, eds.). Univ. Chicago Press, Chicago. 520 pp.
- Greenfield, D. W. & J. E. Thomerson. 1997. *Fishes of the Continental Waters of Belize*. University Press of Florida, Gainesville.
- Grosset, A. 2000. http://www.arthurgrosset.com/sabirds/agami%20heron.html
- Howell, S. N. G., & S. Webb. 1995. A guide to the birds of Mexico and Northern Central America. Oxford University Press, New York
- IUCN 2001. *IUCN Red List Categories and Criteria : Version 3.1.* IUCN Species Survival Commission. IUCN, Gland, Switzerland and Cambridge, UK.
- Jacobson, S. K. (editor), 1990. Wildlife survey of the Rio Bravo Conservation and Management Area, Belize. *Program for Studies in Tropical Conservation, University of Florida, Gainesville*
- Jones, H. L. 2003. Birds of Belize. University of Texas Press, Austin TX. 317 pp + 56 plates, 234 maps.
- Jones, H. L., and Vallely, A. C. 2001. <u>Annotated Checklist of the Birds of Belize.</u> Lynx Edicions, Barcelona.
- King, R.B., I.C. Baillie, T.M.B. Abell, J.R. Dunsmore, D.A. Gray, J.H. Pratt, H.R. Versey, A.C.S. Wright and S.A. Zisman, 1992. Land resource assessment of northern Belize, volume 1 and 2. *Natural Resource Institute Bulletin* No 43. Pp 1-513 + 8 maps.
- King, R.B., I.C. Baillie, T.M.B. Abell, J.R. Dunsmore, D.A. Gray, J.H. Pratt, H.R. Versey, A.C.S. Wright and S.A. Zisman, 1992. Land resource assessment of northern Belize, volume 1 and 2. *Natural Resource Institute Bulletin* No 43. Pp 1-513 + 8 maps.
- Lee, J. C. 1996. The amphibians and reptiles of the Yucatan Peninsula. Cornell University Press. 500 pp.

- Ludwig, John A. and James F. Reynolds. 1988. Statistical ecology: a primer of methods and computing. Wiley Press, New York, New York. 337 pp.
- Mallory, E. P. & N. V. L. Brokaw, 1993. Birds of the Rio Bravo Conservation and Management Area, Belize. *Manomet Bird Observatory, Manomet, Massachusets*
- Mallory, E. P. & N. V. L. Brokaw, 1995. Ecological impacts of silvicultural trials in Chiquibul Forest Reserve and the Rio Bravo Conservation. *Manomet Observatory for Conservation Sciences*
- Meerman, J. C. & B. Holland. 2002. Initiation of a Rapid Ecological Assessment for Spanish Creek Wildlife Sanctuary. Report to the Conservation Division: 21 pp.
- Meerman, J. C. 2002. Forest Fires in Belize. http://biological-diversity.info/fire.htm
- Meerman, J. C. 2004. Belize Biodiversity Website http://biological-diversity.info
- Meerman, J. C., M. Vasquez, E. McRae. N. Arnold, T. Boomsma & R. Wilson. 2000. Feasibility Study of the Proposed Northern Biological Corridors Project (NBBCP). Report to Programme for Belize. Volume 1: 72 pages + maps.
- Meerman, J. C. & W, Sabido. (2001). Central American Ecosystems Mapping Project: Belize. 2 volumes. Programme for Belize.
- Meerman, J. C., B. Holland, A. Howe, H. L. Jones, B. W. Miller. 2003. Rapid Ecological Assessment Mayflorwer Bocawina National Park. Report to Friends of Mayflower. 2 vols.
- Meerman, J. C., P. Herrera, A. Howe. 2003. Rapid Ecological Assessment Sarstoon Temash National Park, Toledo District, Belize. Report to SATIIM. 2 volls.
- Meerman, J. C., P. Herrera, A. Howe & E. Bustamante. 2003. Rapid Ecological Assessment Aguas Turbias National Park, Orange Walk District, Belize. Report to Conservation Division of the Forest Department. 26 pp + app.
- Middleton, B. A., E. Sanchez-Rojas, B. Suedmeyer and A. Michels. Fire in a tropical dry forest of Central America: A natural part of the disturbance regime? Biotropica 29(4): 515-517.
- Miller, B. W & C. M. Miller, 2000. Belize Biodiversity Information System: Summary of Species Accounts. Version 1.3. March 22, 2000. Wildlife Conservation Society. <u>http://fwie.fw.vt.edu/WCS/index.html</u>
- Reid, F. A. 1997. *A field guide to the mammals of Central American and Southeast Mexico*. Oxford University Press. 334 pp.
- Shawe, K. 1997. Ecological Survey Sampling Strategy and Method. Draft report to the Forest Planning and Management Project, Forest Department, Belmopan. 10 pp.
- Standley, P. C., J. A. Steyermark and L. O. Williams. 1946. Flora of Guatemala. Fieldiana Bot. V. 24. part 1-13. 1946-1978
- Walker, P. & Z. Walker. 2000. Rapid Biological Survey Whitewater Lagoon and the Spanish Creek Areas. Unpublished report to Programme for Belize, Belize City.
- Wilson et al., 1995. National Protected Areas System Plan for Belize, Synthesis report. Prepared by Programme for Belize in collaboration with the IADB. NARMAP contract 001/94.
- Wright, A. C. S., D. H. Romney, R. H. Arbuckle, and V. E. Vial. 1959. Land in British Honduras. Colonial Research Publication No. 24. Her Majesty's Stationery Office, London.