Gales Point Wildlife Sanctuary And Adjacent Areas

Biodiversity Assessment





For: Wildlife Trust & Gales Point Wildlife Sanctuary Community Management Committee

2006

WFN WHITLEY FUND FOR NATURE Oak Foundation

An Introduction to the Southern Lagoon Area

Southern Lagoon has long been recognized for its importance for the Antillean manatee (*Trichechus manatus*), being highlighted as an area with one of the highest populations of this species within Belize (O'Shea, 1989; Auil, 1998). As such, it was declared as the Gales Point (Antillean manatee) Wildlife Sanctuary by the Government of Belize in 1998 (SI 92 of 1998). Research by Wildlife Trust indicates that the manatee population may be in the region of 150 individuals in the Sanctuary, 89 of which have been marked to allow identification of individuals (by the end of 2006).

The brackish lagoon system (composed of a number of shallow lagoons and creeks) lies within the Manatee Special Development Area. This was established in 1992 (SI 162 of 92) to rationalize land use planning following the construction of the Coastal Road, which has provided easier access to the area, with the potential to lead to greater land use change. The Special Development Area (SDA) extends southwards from the Sibun River (north of Northern Lagoon), to just north of Mullins River, following the coast to the east and the Coastal Road to the west. The coastal ridge has been highlighted for its importance as a critical nesting site for Hawksbill Turtles, and has had community-driven active protective measures in place to prevent predation of the individual nests.

Within the coastal plain, behind the coastal ridge, this SDA area is characterized by flat pine savanna and steep limestone karst hills with broadleaf forest and cohune, with Southern Lagoon to the east, linked to the inner lagoon of the Mesoamerican Barrier Reef system by Bar River. Whilst being legislated, there is no evidence that this land-use tool has ever been used in land use planning for the area, or in decisions taken in the allocation of Government lands.

Gales Point Manatee, the primary stakeholder community of the protected area, is historically a small subsistence fishing, hunting and logging village with a population estimated at 500, located on a narrow peninsula that extends into Southern Lagoon and the Gales Point Wildlife Sanctuary. The Gales Point people are closely tied to the natural resources, and have made significant input into a number of conservation development initiatives over the years. There has been a growing tourism industry based on the traditional drumming, good fly fishing within the lagoon system, and on the presence of manatees.

This biodiversity assessment, requested by the community-based Gales Point Wildlife Sanctuary Management Committee and the international organisation Wildlife Trust, is the first step towards the development of a management plan for Gales Point Wildlife Sanctuary, providing background information on the natural resources and physical characteristics of the area, and placing it within the conservation context of the country. It also provides a biodiversity baseline, identifies critical threats, and will form the background for developing management strategies within the context of the sustainability of community livelihood.

Contents

An Introduction to the Southern Lagoon Area	ii
Contents	iii
1.0 Background 1.1 Location 1.2 Site Description	1 1 1
 2.0 Conservation Importance of the Southern Lagoon A 2.1 Protection of Biodiversity 2.2 Protection of Coastal Resources 2.3 Connectivity 2.4 Protection of Geological Features 2.5 Protection of Cultural Heritage and Traditional L 	5 8 8 11
 3.0 Historical impacts that have shaped the Southern La 3.1 Maya and Colonial Influences 3.2 Logging 3.3 Fire 3.4 Fishing 3.5 Hunting 	agoon Area 13 13 13 13 14 14 14 15
 4.0 Review of Current Situation – Areas of Concern 4.1 Southern Lagoon System 4.2 Rivers and Creeks 4.3 Coastal Lands 4.4 Pine Savanna 4.5 Karst Hills 	16 16 17 17 17 17
 5.0 Physical Characteristics 5.1 Climate 5.2 Hydrology 5.3 Geology, Soils and Land Use 	19 19 23 36
 6.0 Biodiversity Assessment 6.1 Introduction 6.2 Ecoregions and Ecosystems of the Southern La 6.3 Flora of the Southern Lagoon Area 6.4 Fauna of the Southern Lagoon Area 6.5 Past and Present Research in the Southern Lago 	62 71
 7.0 Research Priorities 7.1 Species of Concern 7.2 Other Concerns 	112 112 113
References	115
Annex: Meta Data for BERDS Maps	120

Tables, Maps and Photographs

Tables

Table 1	Species of International Concern (IUCN:Red List, 2006) of the Southern Lagoon Area	6
Table 2	CITES Appendix One Species of Southern Lagoon Area	6
Table 3	Distribution of degree of legal protection for Species of Concern within the Southern Lagoon Area	7
Table 4	Temperature and Rainfall in the Southern Lagoon area	20
Table 5	Hurricanes Affecting the Southern Lagoon Area	22
Table 6	Water Test Sample Points	32
Table 7	Land Regions, Land Systems and Soil Types within the Southern Lagoon area	43
Table 8	Agricultual Use and Land Use Limitations	45
Table 9	Terrestrial Ecosystems of the Southern Lagoon Area	52
Table 10	Plant Species of National and International Concern of the Southern Lagoon Area	62
Table 11	Terrestrial Plants of the Southern Lagoon Area	62
Table 12	Mammal Species of National and International Concern of the Southern Lagoon Area	74
Table 13	Mammals of the Southern Lagoon area	78
Table 14	Bird Species of National and International Concern of the Southern Lagoon area	80
Table 15	Birds of the Southern Lagoon Area	85
Table 16	Herptile Species of Concern for Southern Lagoon	93
Table 17	Amphibians and Reptiles of the Southern Lagoon Area	97
Table 18	Potential Herptile Species of the Southern Lagoon Area	99
Table 19	Fish of the Southern Lagoon Area	106

Maps

Map 1	Southern Lagoon: General Location	2
Map 2	Gales Point (West Indian Manatee) Wildlife Sanctuary	3
Map 3	Connectivity: Adjacent Protected Areas	9
Map 4	Manatee Forest Reserve Pre- and Post-Dereservation	10
Map 5	Rainfall belts in Belize	19
Map 6	Watershed Regions and Watersheds of the Southern Lagoon area	23
Map 7	Southern Lagoon: Hydrology	24
Map 8	Bathymetry of Southern Lagoon	25
Map 9	The Southern Lagoon System and Water Sample Points	26
Map 10	Geology of the Southern Lagoon Area	36
Map 11	Southern Lagoon: Geology (General)	37
Map 12	Southern Lagoon: Rock Types	38
Map 13	Southern Lagoon: Elevation	39
Map 14	Northern Coastal Plain	40
Map 15	Central Coastal Plain	41
Map 16	Central Foothills	41
Map 17	Souther Lagoon: Land Systems	42
Map 18	Agricultural Value within the Southern Lagoon Area	46

Maps (continued)

Map 19	Land Use within the Southern Lagoon Area	47
Map 20	Southern Lagoon: Ecoregions (WWF)	50
Map 21	Southern Lagoon: Ecosystems	51
Map 22	Distribution map of manatees in Southern & Northern Lagoons	72
Map 23	Bird Survey Areas adjacent to Souther Lagoon	81

Figures

Figure 1	Rainfall (Dangriga)	19
Figure 2	Temperature	20
Figure 3	Tropical storm frequency per month from 1889 – 2000, making landfall in Belize	21
Figure 4	Physical Parameters of Southern Lagoon	31
Figure 5	Vegetation Sampling Results	53
Figure 6	Population Structure of Birds of the Southern Lagoon Area	84
Figure 7	Marine Turtle Hatchling Success for 2006	95

Photographs

Photograph 1	Southern Lagoon	27
Photograph 2	Main Creek	28
Photograph 3	Quamina Creek	28
Photograph 4	Manatee River	29
Photograph 5	Sapodilla and Western Lagoons Area	30
Photograph 6	Bar River	30
Photograph 7	Soldier Creek	31
Photograph 8	Green algal growth in Southern Lagoon	34
Photograph 9	Cave entrance in typical karst scenery	36
Photograph 10	Fish identification using dichotomous keys	49
Photograph 11	Southern Lagoon	49
Photograph 12	Wigeon grass (<i>Ruppia maritima)</i>	53
Photograph 13	The broadleaf forest on the karst hills west of GPWS has a mature	55
	stature, with open understory	
Photograph 14	The vegetation of the short-grass savanna ends abruptly at the	55
	base of the karst hills.	
Photograph 15	Lowland Hill Forest over steep calcareous hills, with limestone cliff	55
	face	
Photograph 16:	Riparian forest - Broadleaf lowland forest over calcium rich	56
	alluvium, on the banks of the Manatee River	
Photograph 17:	Lowland swamp forest (high variant) lining Quamina Creek	57
Photograph 18	Lowland swamp forest (low variant) on Quamina Creek	57
Photograph 19	Dwarf Mangrove Scrub	58
Photograph 20	Riverine Mangrove lining river	58
Photograph 21	Lowland shrubland (Miconia variant)	59
Photograph 22	A stand of Caribbean pine within short grass savanna	59
Photograph 23	Short grass savanna with karst hills behind	60
Photograph 24	Eleocharis Marsh	60
Photograph 25	Coastal Vegetation	61
Photograph 26	The insectivorous Sundew of the seasonally inundated short grass savanna	62
Photograph 27	Boat billed Heron (Cochlearius cochlearius)	82

Photographs (continued)

Photograph 28	Hatchling hawksill turtle	94
Photograph 29	Surveying hatching success	94
Photograph 30	Commercial fish catch from Southern Lagoon	101
Photograph 31	Smalltooth Sawfish blade – the last sawfish seen Southern Lagoon was in the 1960's (Myers, pers. com.)	102

Field staff:

Primary researchers:	Paul Walker
-	Zoe Walker

Community Field Assistants:

Kevin Andrewin Alan 'Moses' Andrewin Jamal Galvez Walter Goff Lincoln McSweany Dana Myers Winfield Slusher Sr. Winfield "Pata" Slusher Jr.





Acknowledgments:

Many thanks go especially to Wildlife Trust and the community members from GalesPoint, for the logistic support during the assessment.

Acknowledgments also go to the following for their input:

Nicole Auil Kevin Andrewin Jamal Galvez Angela Gall Nick Bayly Ph.D. (Wildlife Trust) (Wildlife Trust) (Wildlife Trust) (Wildtracks) (Wildtracks)

Gales Point community members...especially Lincoln McSweany and the other members of the Gales Point Wildlife Sanctuary Community Management Committee











Biodiversity Assessment Prepared By:

Zoe and Paul Walker, Wildtracks, Belize May, 2006





1.0 Background

1.1 Location

Southern Lagoon is situated in the Manatee Special Development Area in Belize District, the most developed of the six districts of Belize. The focal area, a combination of national and private lands, lies approximately 30 km south-south west of Belize City (the largest population centre in Belize, with a population estimated at 59,400. (CSO, 2004)), and 34km north of Dangriga (the district capital of Stann Creek, with a population estimated at 10,400 (CSO, 2004)). One of two large lagoons on the central coastal plain, Southern Lagoon (designated as the Gales Point Wildlife Sanctuary) covers approximately 9,100 acres of brackish lagoons, creeks and mangroves. With rivers and creeks draining into the lagoon from the west, water then flows to the east, the lagoon being connected to the Caribbean Sea through Bar River, a channel that cuts through the coastal bar of the east coast of Belize (Map 1). Private land lines the majority of the shorelines of the lagoons and coast, except in the north west, where the Manatee Forest Reserve abuts the Wildlife Sanctuary. The surrounding coastal plain, a matrix of tropical broadleaf forest and short grass savanna, has very distinctive physical features – with tower karst limestone rising out of the flat coastal savanna, forming steep-sided hills, with cliffs and impressive cave structures.

The primary stakeholder community is Gales Point, with a population estimated at approximately 500 (Hoare, 2002), consisting of households lined along a narrow peninsular that juts northwards into the lagoon system. Other communities that also impact the area include Freetown Sibun, Belize City to the north, Dangriga, to the south, and even coastal communities of Honduras, primarily through fishing activities on the coastline by Bar Mouth.

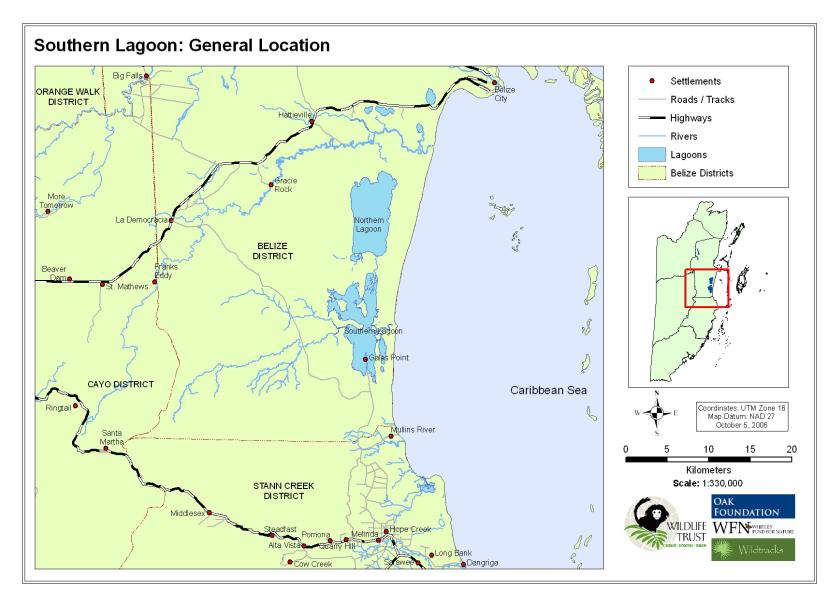
1.2 Site Description

The Southern Lagoon project area encompasses both private and Government land, lying within the Manatee Special Development Area. Whilst the primary focus of the biodiversity assessment is the Southern Lagoon waterbody, first highlighted for its importance for manatees, the assessment has also included the surrounding terrestrial ecosystems and land use systems, as it is the status of the watershed that will have one of the greatest impacts on the health of the lagoon ecosystem.

Southern Lagoon itself was designated in 1998 as the Gales Point (West Indian Manatee) Wildlife Sanctuary (SI 92 of 1998), in recognition of its importance for the Antillean manatee (Trichechus manatus). The Wildlife Sanctuary is one of five distinct categories of protected areas under the National Parks System Act of 1981, each of which is protected by restrictions strictly defined by law. The Wildlife Sanctuary designation is for the protection of nationally significant species, biotic communities or physical features, and allows for research, tourism and education activities.

SI 92 of 1998:

All that body of water labelled as the Sapodilla Lagoon, the Western Lagoon, the greater Western Lagoon, the Southern Lagoon, the greater Southern Lagoon and the Quashie Trap Lagoon; including the Bar River and the Quashie Trap tributary; and also including a portion of the Manatee River commencing from its estuary for an approximate distance of 2,286 metres upriver to a point having a scaled UTM coordinate of 354350 East and 1904240 North, and also including that portion of Cornhouse Creek for an approximate distance of 1,287 metres up river from its confluence with the Manatee River to a point having a scaled UTM coordinate of 354110 East and 1905690 North, and including a sixtysix (66) feet strip from the high water mark all along the shoreline of the aforementioned lagoons but excluding Gales Point Peninsula.

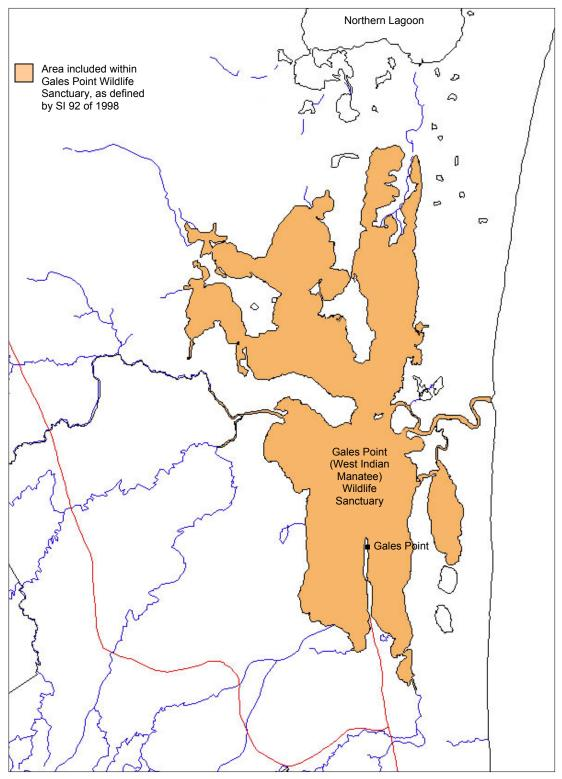


Map 1: Southern Lagoon: General Location

Mapping: A. Lloyd; Wildtracks

Wildtracks...2006

This protected area, an estimated 9,097 acres, consists of the Southern Lagoon system (including Quashie Trap Lagoon, Bar River and Quashie Trap tributary, 2.286km up the Manatee River, 1.287km up Cornhouse Creek), and also includes the 66' shoreline along all the lagoons (except for the shoreline of Gales Point peninsula) (Map 2).



Map 2: Gales Point (West Indian Manatee) Wildlife Sanctuary

Whilst originally designated as a Wildlife Sanctuary as a tool towards the continued conservation of the Antillean manatee in Belize, Southern Lagoon also provides an important habitat for a variety of fish and bird species, including the Critically Endangered goliath grouper (*Epinephelus itajara*). The lower reaches of the rivers and creeks, also within the protected area, are also important habitat for the Critically Endangered, regionally endemic Central American river turtle (*Dermatemys mawii*).

The terrestrial ecosystems surrounding the project area are a matrix of tropical broadleaf forest, short grass and pine savannah, fresh water creeks, swamp forest, and mangrove, sheltering a representative array of Belize's mammals, including jaguar, puma, paca, Baird's tapir, white tailed deer, red brocket deer, Yucatan howler monkey and the Central American spider monkey.

Throughout the karstic areas, caves exist with impressive stalactites and stalagmites. Reports suggest that at one time, these caves held Maya pottery offerings, as found to the north in the Sibun watershed by the Xibun Archaeology Research Project, with studies in adjacent areas indicating a Maya presence during the Terminal Classic period, between AD700 and AD1000, over 1000 years ago (McAnany and Thomas, 2003). Unfortunately, extensive looting in the Southern Lagoon area has removed much of the evidence of use of the caves. The general Southern Lagoon area has been used traditionally by the community of Gales Point for subsistence fishing, with hunting and logging in the adjacent short grass savanna and forest, and is now the focus of limited tourism activities.

Gales Point community wishes to further develop its established tourism base, relying on the lagoon, tropical forest savanna and the wildlife of the area, with the Antillean manatee as the prime focus. Tourism potential also relies on continued access to the many caves, broadleaf forests, and to the relatively undisturbed waters of the creeks and rivers that drain into the lagoon system. This has led to a wish to ensure the long-term protection of the area, putting in place the necessary infrastructure for sustainability, and developing and implementing conservation goals and actions that contribute to the long-term protection of the lagoon system and adjacent watershed, and to the national goals for biodiversity protection.

With the assistance of Wildlife Trust, the Gales Point Wildlife Sanctuary Community Management Committee is seeking a co-management agreement with the Ministry of Natural Resources to ensure the continued protection of the lagoon system for the benefit of the wildlife, the local community and future generations.

2.0 Conservation Importance of the Southern Lagoon Area

From a conservation standpoint, the Gales Point Wildlife Sanctuary's primary importance within Belize's protected areas system lies in the protection of the Antillean manatee (*Trichechus manatus*), a species listed as 'vulnerable' (IUCN, 2006) Belize has the Antillean subspecies (*T. manatus manatus*) which reside within the lagoon system. An ongoing long-term research project by Wildlife Trust is studying the manatee population within this lagoon system, the prime objective being to determine the habitat use, ranging patterns and health of individuals to implement conservation actions to safeguard species.

A second focal point of conservation interest lies to the east, outside the Wildlife Sanctuary, on the sand bar facing the Caribbean Sea. Originally identified as one of the most important nesting beaches within the Western Caribbean, the Critically Endangered hawksbill turtles (*Eretmochelys imbricata*) return here each year to nest.

Two other species of conservation importance have been recorded within the protected area. Both the goliath grouper (*Epinephelus itajara*), and the regionally endemic Central American river turtle (*Dermatemys mawii*) are considered Critically Endangered (IUCN, 2006).

2.1 Protection of Biodiversity

The biodiversity assessment of the Southern Lagoon area confirmed a representative mammal and bird population, though depressed by heavy hunting pressure. Data collection during the assessment demonstrated the presence of twenty-six species of international concern (IUCN, 2004). Three of these are considered Critically Endangered (CR), six are Endangered (EN), six are classed as Vulnerable (VU), and twelve are Near Threatened (NT) (though three of these require further confirmation of their presences) (Table 1). Four further species (red brocket deer (*Mazama americana*), Neotropical river otter (*Lontra longicauda*), the southern stingray (*Dasyatis americana*) and the spotted eagle ray (*Aetobatus narinari*)) are considered Data Deficient (DD) – being considered at risk, but with insufficient information available to give an accurate idea of their population status. Also recorded within the area is the regionally vulnerable sub-species of the Central American spider monkey (*Ateles geoffroyi yucatanensis*).

Also useful for highlighting threatened species is Appendix I of CITES (Convention on International Trade in Endangered Species, 2005). This listing reflects concerns over ensuring that international trade in specimens of wild animals and plants does not threaten their survival, and so concentrates more on species that have an internationally commercial value. The ocelot, margay, jaguarundi, jabiru and boa constrictor are the only six of these CITES listed species that do not occur also on the IUCN Red List (Table 2).

Critically Endangered,	Central American River Turtle	Dermatemys mawii	
CR	Hawksbill Turtle	Eretmochelys imbricata	
	Goliath Grouper Epinephelus itajara		
Endangered, EN	Mexican Black Howler	Alouatta pigra	
	Baird's Tapir	Tapirus bairdii	
	Yellow-headed Parrot	Amazona oratrix	
	Loggerhead Turtle	Caretta caretta	
	Green Turtle	Chelonia mydas	
	Yaxnik; Fiddlewood	Vitex gaumeri	
Vulnerable, VU	Antillean Manatee	Trichechus manatus	
	American Crocodile	Crocodylus acutus	
	Cubera Snapper	Lutjanus cyanopterus	
	Gaussia palm	Gaussia maya	
	Spanish Cedar	Cedrela odorata	
	Large-leaved Mahogany	Swietenia macrophylla	
Near Threatened, NT	Jaguar	Panthera onca	
	Puma	Puma concolor	
	Great curassow	Crax rubra	
	Water Opossum*	Chironectes minimus	
	Morelet's Crocodile	Crocodylus moreletii	
	Mexican Giant Musk Turtle	Staurotypus triporcatus	
	Common Slider	Trachemys scripta	
	Narrow-bridged Musk Turtle	Claudius angustatus	
	Tabasco Mud Turtle*	Kinosternon acutum	
	Lemon Shark *	Negaprion brevirostris	
	Cownosed Ray*	Rhinoptera bonasus	
	Cycad, Palmita	Zamia polymorpha	
	* requires confirmation		

Future development and implementation of management planning for the Gales Point Wildlife Sanctuary will provide direct protection for eleven of these internationally important species, once enforcement is in place.

A further three less aquatic species benefit from the legal protection given to the 66 feet riverine vegetation within the Gales Point Wildlife Sanctuary, but require a greater area than is protected for the existence of viable populations.

Sixteen species of concern are present within the terrestrial portion of the Southern Lagoon watershed, but not in the protected area itself. The majority of these species, such as Jaguar and Great Curassow, will

Table 2: CITES Appendix One Species of Southern Lagoon Area

Mammals

Alouatta pigra	Yucatan Black Howler
	Monkey
Lutra longicaudis	Neotropical River Otter
Herpailurus yaguarondi	Jaguarundi
Leopardus pardalis	Ocelot
Leopardus wiedii	Margay
Panthera onca	Jaguar
Trichechus manatus	Antillean Manatee
Tapirus bairdii	Baird's Tapir
Birds	
Jabiru mycteria	Jabiru
Reptiles	
Crocodylus moreletii	Morelet's Crocodile
Crocodylus acutus	American Crocodile
Boa constrictor	Boa Constrictor

be present in Manatee Forest Reserve, but the lack of enforcement results in the level of protection within this reserve as very low (Table 3).

Southern Lagoon Area	Table 3: Distribution of degree of legal protection for Species of Concern within the Southern Lagoon Area			
Within the Gales Point	Critically Endangered	Hawksbill Turtle		
Wildlife Sanctuary		Goliath Grouper		
		Central American River Turtle		
	Vulnerable	Antillean Manatee		
		American Crocodile		
		Cubera Snapper		
	Near Threatened	Morelet's Crocodile		
		Southern Stingray		
		Cownosed Ray		
		Lemon Shark *		
	CITES Appendix I	Neotropical River Otter		
Present in the riverine	Endangered	Yucatan Howler		
forest adjoining the Wildlife Sanctuary (but		Baird's Tapir		
not directly protected	Near Threatened	Water Opossum*		
unless within 66' of the				
water's edge)				
U /	•			
Present within the	Endangered	Yellow-headed Parrot		
general Southern		Yaxnik; Fiddlewood		
Lagoon area, but outside	Vulnerable	Spanish Cedar		
protected area		Large-leaved Mahogany		
	Near Threatened	Jaguar		
		Puma		
		Great Curassow		
		Mexican Giant Musk Turtle		
		Common Slider		
		Narrow-bridged Musk Turtle		
		Tabasco Mud Turtle		
		Cycad, Palmita		
	CITES Appendix I	Jaguarundi		
		Ocelot		
		Margay		
		Jabiru		

Gales Point Wildlife Sanctuary was created under the National Parks System Act (1981), which gives this lagoon system protected area status – 'for the protection of nationally significant species, biotic communities or physical features', with the stipulation that only research education and tourism activities are permitted – no extractive activities. The conservation framework of Belize also provides protection to the forest and wildlife under the Forest Act of 1990 and the Wildlife Protection Act of 1981, both administered under the Forest Department. The Fisheries Act of 1948 also provides a legal framework for the protection and harvesting of fish stocks in both the marine and freshwater environments, and for marine turtles and nesting sites.

The archaeological sites, including artifact found within caves, are protected under the Ancient Monuments and Antiquities Act of 1971.

2.2 Protection of Coastal Resources

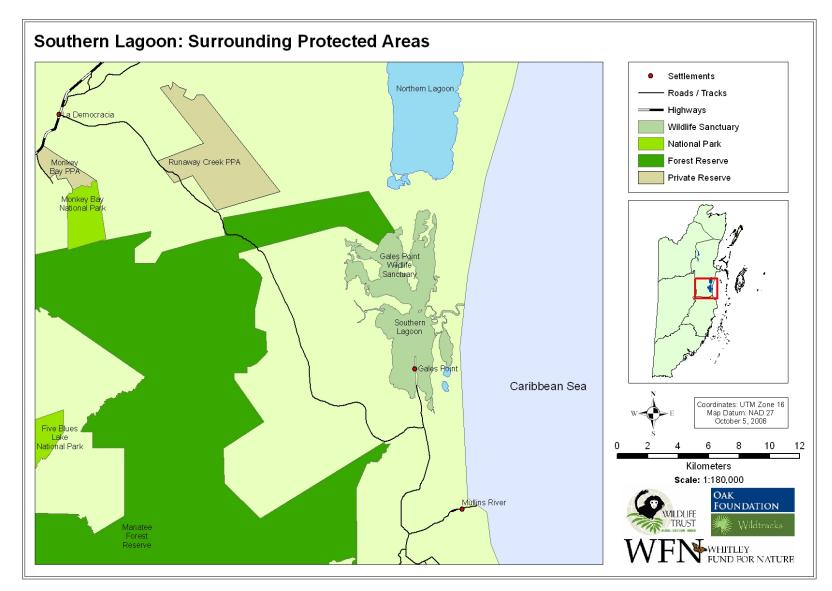
The Southern Lagoon system lies in the Central Coastal Plain, draining from the karstic hills to the west, and flowing to the east into the Caribbean Sea. The mangroves of the shallow lagoon system and adjacent coastal mangrove savannas provide an important filtration mechanism for water draining from the mainland, allowing settling of solids before the water empties into the Caribbean Sea. This maintains the natural processes of sedimentation, allows agricultural chemicals to settle out, and minimizes the associated impacts of these on the reef. The red mangrove roots also provide shelter and protection for juvenile populations of a number of important commercial fish species, ensuring continued resources for both traditional fishing by the Gales Point community, and by communities further south along the coastline.

The Gales Point Wildlife Sanctuary includes Sapodilla Lagoon, Western Lagoon, Southern Lagoon, and the Quashie Trap Lagoon (including the Bar River and the Quashie Trap tributary). It also includes a portion of the Manatee River, from its estuary upriver for an approximate distance of 2,286 metres, and including 1,287m of Cornhouse Creek up river from its confluence with the Manatee River (SI 92 of 1998). The inclusion of the 66 foot shoreline around the lagoons within the Wildlife Sanctuary is of significant importance to the maintenance of water quality within the system – and takes on greater meaning in light of the dereservation (in 2005) of significant areas of the Manatee Forest Reserve abutting the Wildlife Sanctuary: the 66' water-frontage buffer remains within the Sanctuary, and legally should therefore be maintained in pristine condition, though currently there is no enforcement to prevent land clearance.

2.3 Connectivity

In terms of connectivity in the maintenance of biodiversity, there are several considerations regarding the role of the Southern Lagoon and Manatee Forest Reserve area:

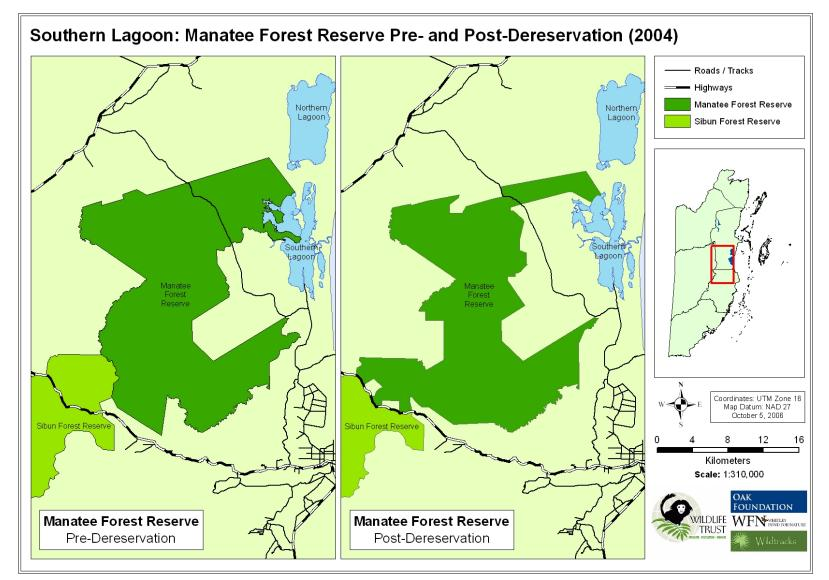
- The Gales Point Wildlife Sanctuary provides direct aquatic connectivity between the marine coastal environment and the brackish lagoon systems (via the Bar River), and from there to a number of freshwater drainages. This connectivity is critical not only to the resident manatee population, but also to the maintenance of viable populations of many of the brackish water fish species including several of great economic importance to the Gales Point Community.
- The 2005 dereservation of approximately 13,000 acres of the Manatee Forest Reserve has significantly reduced watershed integrity and biological connectivity between the Gales Point Wildlife Sanctuary and the broadleaf forest karst hills to the west. Most notably, the lower reaches of Mahogany Creek, along with Dew Creek, most of Cornhouse Creek, and other small drainages feeding into Western and Sapodilla Lagoons are no longer protected. With this dereservation, protected riparian vegetation connectivity has been lost for the Central American River Turtle (CR), the Yucatan Black Howler monkey (EN), the Central American Spider Monkey (VU) and, to a lesser extent, the Baird's Tapir (EN). Limited and tenuous terrestrial connectivity remains northwest of Western Lagoon, across the savannas north of the Ben Lomond area (Maps 3 and 4).
- Via this remaining narrow northern linkage of the Manatee Forest Reserve, limited biological connectivity remains between Gales Point Wildlife Sanctuary, the broadleaf forested karst hills to the west, and with the Runaway Creek Nature Preserve to the northwest - and from there into the national biological corridor system.
- Terrestrial connectivity still remains along the riverbanks, within the 66 foot reserve. Whilst not within the protected area, the use of this legislation can be used to ensure continued protection of this vegetation, reducing agricultural impacts on the system.



Map 3: Connectivity: Adjacent Protected Areas

Mapping: A. Lloyd; Wildtracks

Wildtracks...2006



Map 4: Manatee Forest Reserve Pre- and Post-Dereservation

Mapping: A. Lloyd; Wildtracks

Wildtracks...2006

2.4 Protection of Geological Features

The Wildlife Sanctuary encompasses a coastal lagoon system typical of the flat, Yucatan limestone platform on which it sits. In the adjacent Manatee Forest Reserve, and indeed throughout much of the land buffering the Sanctuary to the west, there is dramatic karstic landsystem, with karstic towers rising sharply from the coastal plain. Caves with stalactites and stalagmites occur throughout the hills, though these now lie outside the protected areas; some (e.g. Ben Lomond's Cave) have been badly impacted by uncontrolled visitation. The recognition of the importance of karst landscapes as a conservation target by the IUCN World Commission on Protected Areas in 1997, and the increasing need for their protection, has led to an evaluation of karstic scenery and its protection throughout Central America (Kueny and Day, 2002). The region contains a significant proportion of the global karstic limestone, stretching from the Yucatan Peninsula to Panama, with 18% under some form of protection. Belize is highlighted as the country with the largest area of karst under protection (68% of the total karst landscape of the country falls within protected areas - pre-dereservation of the Manatee Forest Reserve area), however this is fast being eroded as the karst areas come under increasing pressure, with quarrying for limestone hardcore, and dereservation of forest reserves whittling away at the protected areas.

2.5 Protection of Cultural Heritage and Traditional Use

The Xibun Archaeological Research Project (XARP) has completed an initial investigation of the ancient Maya settlements, cave systems and associated Maya pottery of the Sibun-Manatee karst area, concentrating on the Sibun river valley, a few kilometers to the north of the Southern Lagoon area, indicating a Maya presence during the Terminal Classic period, between AD700 and AD1000, over 1000 years ago (McAnany and Thomas, 2003). Ceramic shards within caves adjacent to Southern Lagoon suggest that the karst areas in the immediate proximity were used in a similar way, though looting has removed the majority of the vessels that once existed from this era. There is no continuity of settlement between the Maya settlements and the present Gales Point community.

The cultural roots of the Gales Point community lie in Nigeria, the majority of the village being descended from members of the Eboe nation, brought to Belize as slaves during the days of the mahogany industry (Hoare, 2002). The large family units of several generations that belonged to the same master during the slave days, maintaining contact between great grandfather and great grandchild, is thought to have provided the opportunity for the African culture to have been passed from the original settlers to the present-day Creoles (Bolland, 1987). This was strengthened by the maintenance of tribal identities, and the congregation of tribes following emancipation. For this reason, the Gales Point community has maintained many of the cultural traditions to this day, such as the *sambai* dance, though some of the original meanings and reasons have been lost over time.

The Gales Point people are thought to have originated from a combination of the Maroon settlers (Hoare, 2002) (so called after similar communities in Jamaica – an independent community of runaway slaves, offering refuge to others escaping from slavery) and logging crews based south of Belize City during the early logging days. The Southern Lagoon and surrounding area has been important for these first settlers for small-scale milpa farming, hunting and fishing, and as a source of other forest products from that period onwards to the present day.

Land in the Soldier Creek area is known to have been allocated as land grants to members of the disbanded All Black 5th West India Regiment from Jamaica, in 1817, who established small farms along the creekside (from: Gales Point Manatee - Physical Analysis and Planning Guidelines, Date and author unknown).

By the 1840's, with increasing security of land tenureship, plantations stretched along the riverbanks, and through the forested karst, with names that reflect the origins of the owners -

such as Aberdeen Estate, Ben Lomond, and Cumberland Hall. These provided employment following the emancipation of slaves in 1833, and eventually resulted in the construction of the Burdon Canal in 1920, to provide an easier means of transporting crops to Belize City. Many of the older inhabitants of Gales Point remember descriptions of small holdings and the Government Landing community on the banks of the Manatee River, and of the move from there to Gales Point.

By 1950, the major industry in the area was once again logging, with the majority of men from Gales Point being employed logging and milling pine and mahogany, which was then carried to Belize by barge and lighters. During this period, employment opportunities in the logging industry were good, and people abandoned the traditional plantations as a source of income. With the eventual decline of the logging in the 1960's, and high unemployment in the area, seasonal work was located outside of the community – with many being seasonally employed by orange orchards in Florida during harvesting. This appears to have resulted in strong ties with the United States, with a high percentage of the younger generation moving away from the traditional subsistence lifestyle in favour of a less taxing existence in the United States, leading to significant social change in the community over the last sixty years.

In the last ten years or so, Gales Point has built on its cultural traditions and natural resources to create a small scale tourism base, and recognizes the need for active management of the Wildlife Sanctuary and adjacent natural areas and wildlife if this industry is to expand in the future. Without further tourism development, this small community and its rich culture will not be able to develop the economic base necessary for its survival.

3.0 Historical impacts that have shaped the Southern Lagoon area

3.1 Maya and Colonial Influences

Signs of Maya settlements can be found on the higher lands adjacent to Southern Lagoon, such as Tiger Point and Gales Point itself, as well as on the banks of the Manatee River. These communities appear to have been relatively small, and probably dependent on the river and lagoon resources.

Whilst little specific information appears to exist on Maya activity within the Southern Lagoon area, the Xibun Archaeological Research Project in the adjacent Sibun watershed area has developed an overview of land use over time using pollen core analysis. During the main period of Maya settlement (AD700 to AD1000), the presence of domesticated maize pollen and remnants of charcoal, and the relatively high levels of associated vegetation species composition, such as sapote (*Manilkara zapota*) and hogplum (*Spondias* sp.) suggest that the Sibun area itself was an open, cultivated river valley (Jones, 2003). This was followed by a period of naturally regenerating forest within the karstic areas, with small-scale milpas and a slightly elevated abundance of semi-cultivated tree species. Eventually, the area returned to its natural, heavily forested state, with a gradually increasing abundance of cohune (*Attalea cohune*) and other, non-economic species.

This reforestation stopped abruptly during colonial days, with pollen analysis indicating a shift from trees to pasture in the area being surveyed, suggesting the Sibun river valley was once again going through a period of intensive agriculture...this was reflected within the adjacent Manatee River flood plain as well, with large plantations being established along the Manatee River, Cornhouse Creek and Soldier (or Plantation) Creek.

These human influences have helped to shape the current forest structure throughout the watershed, and along the river banks, selecting for some more domesticated tree species (such as sapote), providing conditions suitable for the expansion of others such as cohune, and removing some tree species through over-harvesting.

3.2 Logging

Two concentrated periods of logging activity appear to have occurred in the Southern Lagoon / Manatee karst area. Significant logging based on mahogany and cedar occurred throughout the late eighteenth and early nineteenth century, with logs being transported by water to staging points down the Manatee River to Southern Lagoon, through Bar River and eventually to the sea, then northwards to Belize City for export. Logging, once again, became a locally important industry in the 1940's / 1950's, supporting the employment of many of the Gales Point inhabitants, with predominantly pine and some hardwoods from the Bocotura Pine Ride area being harvested, cut, and carried to Belize City by barge and lighters. It is believed that timber extraction from the forests to the west of Southern Lagoon was one of the driving forces behind the digging of Burdon Canal in 1920. Few mature timber resources remain in the area following this intensive logging activity and, more recently, the increased frequency of savanna fires is preventing regeneration of pine.

There are stretches of tropical broadleaf remaining within the area - as a hurricane-dependent forest, reliant upon periodic significant storm damage, it is possible that the Atlantic forest belt of Belize and neighbouring countries is more resilient to the long-term impacts of selective logging than more sheltered forest areas – whilst the relative abundance, and size distribution of a few commercial species may be reduced, overall forest structural integrity and species composition is

believed to be good. The depleted timber reserves evidently no longer support commercial extraction in lands immediately west of the Gales Point Wildlife Sanctuary.

3.3 Fire

Frequent anthropogenic fires on the pine savannas undoubtedly cause significant species shift and loss. There are two areas to consider in terms of fire:

Short-grass savanna

Most short-grass savannas in Belize are exposed to anthropogenic fires on an annual basis, sometimes even more frequently. In the Southern Lagoon area, fires are primarily started by hunters, aiming to attract white-tailed deer to the new shoots that rapidly emerge from the ashes of burnt savanna (though there are also reports of a cattle farmer in the Northern Lagoon area who burns the grass as well). Subjective perception is that these fires are becoming increasingly common in recent years – perhaps a reflection of increasing human population and increased mobility of hunters. Frequent fires have a pronounced impact on short-grass savannas, eradicating pine trees, and often the oaks and madre-de-cacao stands associated with the pine. These increasingly frequent fires reduce overall species richness – favouring the few species able to either withstand fire, or rapidly regenerate from fire events. As recently as 20 years ago, pine stands were far more extensive on the savannas than is now the case (community consultations, 2006). These fires also affect the bordering broadleaf shrublands and forest, with an overall trend of these forest margins being in retreat, with increasing fire damage in the transitional areas.

Hill-tops

Rising abruptly from the flat coastal plain, the karstic hills of the coastal plain are the first elevation features in the path of summer storms pushed by the trade winds. Not surprisingly therefore, the tops of the karst limestone towers are very vulnerable to lightning strikes, and resultant fires. The seasonally xeric conditions on these hilltops further enhance the likelihood of lightning strikes igniting isolated fires on these exposed localities. Anthropogenic fires on these hill-tops appear to be relatively rare (P. Walker pers. obs.)

3.4 Fishing

Fishing has been a traditional activity within the Southern Lagoon area, with both men and women being involved in providing fish and shrimp for the table. The general consensus during community consultations is that fish populations have declined significantly over recent years, with increasing seine net activity both within the lagoon and across the creek entrances. Quamina Creek, in particular, was highlighted during community consultations as having much lower fish populations than in past years.

Local fishing pressure is generally concentrated within Western Lagoon, though several community members also fish using handlines and cast nets at sea, beyond Bar Mouth. There is general consensus that there has been a general decline in the number and size of fish being caught - bonefish and barracuda in particular have been highlighted as having decreased in numbers over recent years. One species, the small tooth sawfish (*Pristis pectinata*) is now considered locally extinct, possibly throughout Belize, following extensive fishing of this species. This species used to be present in Southern Lagoon in shoals numbering a hundred or more. The last individual to be seen in the system was in the 1960's (E. A. Myers, pers. com.). Whilst the cause of the decline is almost certainly predominantly fishing, consultations also suggest that Hurricane Hattie had a major adverse effect on the population.

Fishing is not only affecting the larger, traditional fish species within the lagoon systems, but also the smaller *Astyanax aeneus* in Manatee River, Quamina and Soldier Creeks, with reports that both Central American immigrants and Chinese living within the Dangriga area catch these fish in large numbers as a supplemental food source (community consultations, 2006).

Recently, more active enforcement and awareness activities by Fisheries Dept. has reduced the use of 3" seine nets, and the practice of using nets over the creek mouths, which has resulted in an increase in numbers and size of commercial species such as the Goliath Grouper, though populations are still far below their original levels (community consultations, 2006). There is concern, however, over the effect the shrimp boats that fish in the coastal waters may have on recruitment of fish stocks to the lagoon system, and on the possible effect agricultural pollutants may have in the future, with the increase in the agriculture areas along the Coastal Road.

3.5 Hunting

All communities of the Manatee Special Development Area – Gales Point, La Democracia, Gracie Rock and Freetown Sibun, have traditionally hunted in the coastal broadleaf forests and savannas, both for the table and for commerce (Gales Point, Gracie Rock, community consultations). This constant pressure on the game populations has led to the local extinction of the white-lipped peccary, and to the current low population levels of the smaller collared peccary, paca, armadillo and great curassow.

Some species, such as Baird's tapir, were hunted in the past, but are now starting to recover, as increased awareness of the conservation status of this species, of the penalties should hunters be caught, and the decrease in the commercial market, have now afforded this species a measure of protection.

4.0 Review of Current Situation – Areas of Concern

Several areas of concern have been identified for Southern Lagoon and adjoining lands, both in previous reports (FAO, 1978; Horwich, undated; McGill, 1994; Manatee Advisory Team, 1992; Wilson, 1995; Zisman, 1996), and from community consultations. Recognition of the importance and fragility of the ecosystems resulted in the declaration of the area as the Manatee Special Development Area in 1992. This was designed to balance increasing human impacts with protection of the natural resources, and identified a number of ecologically sensitive and unique ecosystems, and highlighted concerns that would need to be addressed through land use planning. It also suggested zoning – for the protection of species, for the protection of natural scenic beauty, and for local development opportunities (particularly in tourism), in an effort to regulate appropriate development whilst still conserving key species of the area, and maintaining the protective coastal bar.

4.1 Southern Lagoon System

This extensive lagoon complex, including Quashie Trap, Buttonwood, Sapodilla and other small lagoons, has been highlighted for its importance for both Antillean manatee and goliath grouper, as well as fly fishing stocks and local commercial species. The system is shallow in depth, and therefore particularly sensitive to chemical runoff, siltation and changes in water quality. Water feeds into the lagoon system from three primary sources, dependent on tidal flows – from the rivers and creeks of the Manatee watershed, from Northern Lagoon through Main Creek, and from the Caribbean Sea, through Bar River. Land use change in any of these areas may disrupt the seagrass and mangroves on which many of the lagoon species are reliant.

Concerns that have been highlighted within this area include:

- Impacts of increasing boat traffic in active manatee travel routes and frequent congregation areas such as Tarpon Hole and Quashie Trap
- Seine nets across creek and river mouths particularly Manatee, Main and Bar Rivers, preventing natural movement of fish through the lagoon system, reducing fish stocks, and a potential threat to manatee, crocodiles and Central America river turtles
- Mangrove clearance or filling for development, removing important juvenile fish habitat
- Development in pine savanna adjacent to Southern Lagoon
- Potential water contamination from septic tank waste, particularly during storm flood events or through poorly designed septic systems
- Potential water contamination from agricultural chemicals
- Dredging and canal digging activities within and adjacent to the lagoon area, potentially causing siltation of the seagrass beds
- Increasing number of fly-fishing guides using limited resources
- Impacts of speeding boats on bank erosion in Main Creek and Bar River, and increased potential for boat collisions
- Disturbance of nesting birds by inexperienced tour guides and increased boat traffic

4.2 Rivers and Creeks

Southern Lagoon is fed by a number of rivers and creeks the majority of which start in the karst hills, then drain the pine savannas, before emptying into the lagoon system.

Concerns that have been highlighted within this area include:

- Clearance of 66' buffer riparian vegetation, with associated bank erosion and problems of increased sediment load
- Agricultural runoff from farmland, particularly in Quamina Creek (which has at times been used for drinking water collection)
- Overfishing with seine nets (particularly by people from outside the area)

4.3 Coastal Lands

Whilst only Bar River and Bar Mouth are located within the Wildlife Sanctuary, approximately 21 miles of coast lie within the SDA, forming an important storm barrier, protecting the lagoon and Gales Point from the storm surges that have accompanied hurricanes in the past. This band of mangrove and swamp, stretching from one and a quarter to two and a half miles wide, also provides an important function in the filtration of sediment runoff before water from the Manatee Watershed reaches the sea and the reef.

Concerns that have been highlighted within this area include:

- Erosion rate of the beach was highlighted in consultations during the SDA development process
- The rate of sinking of the beach was highlighted during community consultations in 2006, resulting in overwash, causing mortality in the turtle eggs
- Potential and active development impacts in the coastal area, particularly in the Hawksbill nesting area, with associated mangrove clearance
- Predation of hawksbill turtle nests by both wild animals and dogs
- Artificial lights impacts on hatchling turtles
- Impact of shrimp boat activity offshore on the recruitment of fish to the lagoon system and the health of the turtle population
- Impact of potential dredging activities on seagrass beds
- Impacts of boat traffic on manatee especially in the Bar River area
- Past fishing impacts by seine net fishermen from outside the Gales Point area (including Honduras)

4.4 Pine Savanna

The pine savannas that surround the lagoon system have been heavily logged historically. Whilst the ecosystem was once predominantly pine forest, it has degraded into an open, short-grass savanna with intermittent clusters of pine, black and white oak and pimenta. The open landscape is also interrupted at times by karst hills cloaked in broadleaf forest, and by *Eleocharis* swamp. The more open nature of the system, with increased fuel loads from the dead grass in dry season, and increased burning from hunting activity, has led to increased fire, further degrading the pine areas. The soil characteristics also lead to sheet soil erosion during the wet season.

Traditional activities within this area are confined primarily to hunting paca, armadillo, iguana and white-tailed deer, with some pimenta collection for construction.

Concerns that have been highlighted within this area include:

- Increasing frequency and severity of fires in the savanna areas, caused primarily by hunters
- Incursions into savanna area by hunters from Cayo, Belmopan and Belize City
- Declining wildlife used to be known as one of the best jaguar areas in Belize, but prey base is now believed to be reduced
- Unsustainable and illegal logging practices

4.5 Karst Hills

The broadleaf forest-covered karst hills within the pine savanna areas add to the scenic beauty of the Southern Lagoon area, and provide forest 'islands' on which many species depend. Cave systems such as Ben Lomond, also add tourism value, providing an additional resource for the Gales Point community.

Concerns that have been highlighted within this area include:

- Forest fragmentation, with removal of pine forest vegetation corridors that have allowed movement of wildlife between karst hills in the past
- Inappropriate tourism development in privately held lands, removing broadleaf forest and causing soil erosion on the steep slopes, removing already fragmenting valuable wildlife habitat, and impacting scenic beauty
- Removal of archaeological artifacts from the cave systems, decreasing touristic value
- Fires set in cave systems, damaging stalactites and stalagmites and other cave formations
- Graffiti on cave walls reducing visitor appeal
- Uncontrolled visitor access damaging cave formations

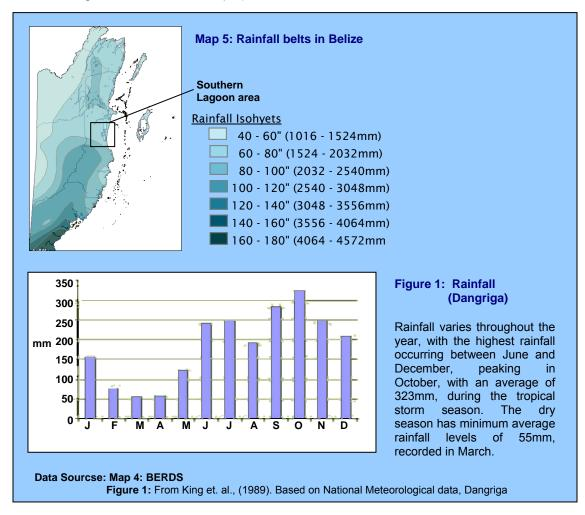
5.0 Physical Characteristics

5.1 Climate

Belize lies within the outer tropical geographical belt – with the relatively high temperature and rainfall patterns associated with the tropics being one of the factors that promote and sustain the high levels of biodiversity within the region. Prevailing winds are easterly from the Caribbean.

5.1.1 Rainfall Patterns

The Southern Lagoon area is situated on the central coastal lowland, an area defined climatically as sub-tropical, with distinct wet and dry seasons. It lies within the second driest rainfall belt in Belize, with an average annual rainfall of 228cm per annum (National Meteorological Service, 2005; Map 5).

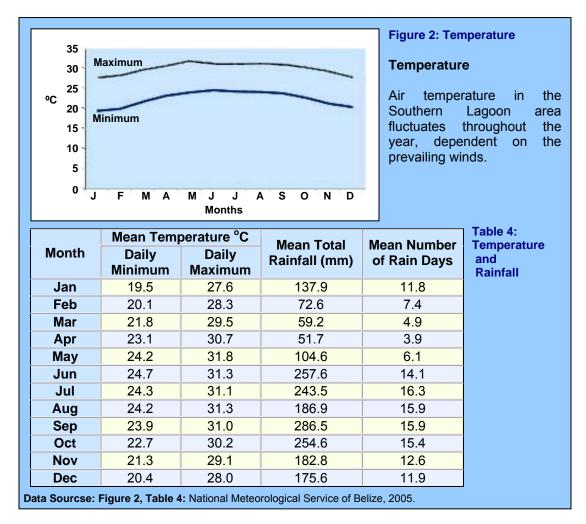


There is a pronounced dry season stretching from February through to the end of May, with minimum monthly rainfall of as low as 55 mm in March, the driest month (Figure 1). The short grass savanna and associated pine also become parched, and as a result are prone to extensive seasonal wildfires, started by hunters seeking to attract game to the ash and regenerating grass shoots. The soil conditions in the limestone karst areas become increasingly xeric during these months.

The dry season is followed by a wetter season (June to December / January) with maximum rainfalls in the region of 280cm, punctuated by a mini dry season in August. The majority of the rain falls within the hurricane season, associated with passing tropical storms (particularly between September and November), resulting in sheet flow on the pine savanna, draining into the lagoon and inundation of the low-lying coastal mangrove. The annual fluctuations in the salinity of the lagoon system are dependent on the interaction between the seasonality of the rainfall, and the daily tidal movements.

5.1.2 Temperature

Lying within the subtropics, annual temperatures in the coastal area of central Belize (including the Southern Lagoon area) average approximately 26°C, with fluctuations throughout the year. Minimum mean temperatures of 19.5°C occur in January, during the cold fronts, whilst maximum mean temperatures of 31.8°C are recorded in May (Figure 2; Table 4; National Metereological Service, 2005).

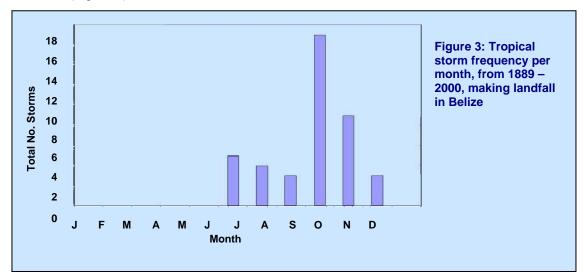


5.1.3 Weather Systems

Belize is affected by three very distinct seasonal weather systems - the Trade Winds (blowing from the east), tropical storms (occurring between June and November), and northers (occurring between October and April), all of which have an influence on the rainfall and temperature patterns.

Tropical Storms

Tropical storms form in the Atlantic Ocean over warm, tropical waters and are non-frontal, developing highly organized circulations. Ranging in scale from tropical depressions and storms (with sustained wind speeds of < 74 mph) to hurricanes (with sustained wind speed > 74 mph), these storms move westward towards the Caribbean, gathering strength until they hit land (Figure 3).



Hurricanes play a major role in the structural development of the coastal forests in Belize, including that of the karstic hills and riverine forest belts of the Southern Lagoon, reflecting the perturbation dependence of forests that lie within the Atlantic hurricane belt. This has resulted in the general term "hurricane climax forest", with a species composition influenced by the cycle of natural disturbance from these tropical storms.

Clearance of land from the creek and river margins for agriculture and tourism development removes the protective vegetation buffer, resulting in the heavy rainfalls associated with hurricanes washing soil into the waterways, increasing sediment load in the creeks and rivers that flow into Southern Lagoon, whilst the strong storm waves during tropical storms alter the sediment distribution within the lagoon system.

The heavy rainfalls associated with these tropical storm events also cause increased river flow and a decrease of salinity within the lagoon system itself, resulting in changes in distribution of freshwater species such as the Central American river turtle (*Dermatemys mawii*), which is known to enter Western Lagoon at times of low salinity, as well as the compostion and biomass of subaquatic vegetation (Wildlife Trust, unpublished data).

The Southern Lagoon area has been affected by a number of hurricanes in the recent past (Table 5) – with Hurricane Hattie in October 1961 being the most severe. This made landfall to the north east of the area, with hurricane force winds estimated at 150mph, and tides of 10 to 15 feet above normal, sweeping salt water many miles inland over the low coastal areas. Gales Point itself was protected from the worst of the storm surge by the coastal bar - though

the strong winds caused the destruction of the majority of the houses, flooding only occurred in the lowest areas of the peninsula.

Table 5: Hurricanes affecting the Southern Lagoon Area				
Year	Hurricane	Speed at Landfall	Date of Landfall	Notes
1961	Hattie	150mph	31/10/1961	Made landfall north east of the Gales Point area, with a tidal surge of between 10 and 15 ft on the coast, and inundation of the lower lying areas of the Gales Point peninsula.
1978	Greta	110mph	19/9/1978	Made landfall just north of Stann Creek, approx. 20km south of the Southern Lagoon area, resulting in a tidal surge of between 4 and 10ft in coastal areas.
2000	Keith	69mph	03/10/2000	Made landfall far north of the Southern Lagoon area, but caused heavy rainfall resulting in substantial flooding of the coastal savanna
Data Source: National Hurricane Centre				

More recently, Hurricane Keith, in October 2000, not only brought flooding, but also resulted in the denudation of the trees in the karst area to the west of Northern and Southern Lagoons (R. Gentle, pers.com.). These are reported to have re-leafed, suggesting that the storm was not as devastating as the more recent Hurricane Iris, which caused wholescale massive damage to forest structure in southern Belize in 2001. There was also substantial flooding of the area as a result of the heavy rainfall associated with the hurricane (32.67 inches being recorded at the Philip Goldson International Airport), causing significant amounts of flooding in riverine areas.

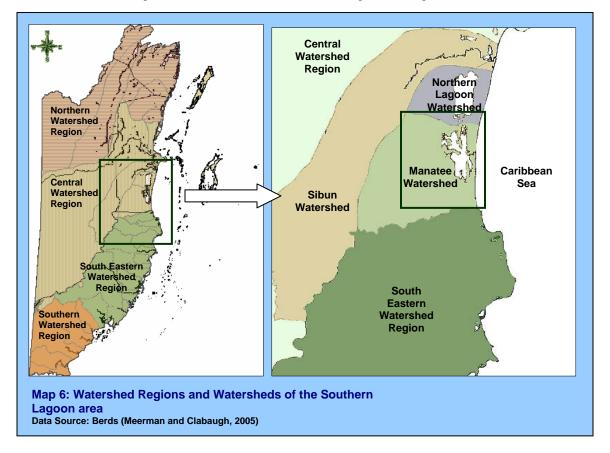
The landscape of the Southern Lagoon area, with caves, hills and sheltered valleys, ensures that the wildlife and forest structure is more sheltered, and better able to withstand hurricane force winds and flooding than in the non-karstic coastal plain broadleaf forest of Toledo, where recent biodiversity assessments indicate that some devastated areas of broadleaf forest now have extremely low vertebrate presence.

Northers

Northers affect the country from October through to April (with highest frequency in December, January and February). These cooler air masses move down from North America, bringing cooler temperatures and, on occasions, heavy rain and winds. These have little effect on the Southern Lagoon area other than the reduction in temperature, possibly reducing herptile activity during the coldest days and nights.

5.2 Hydrology of the Southern Lagoon Area

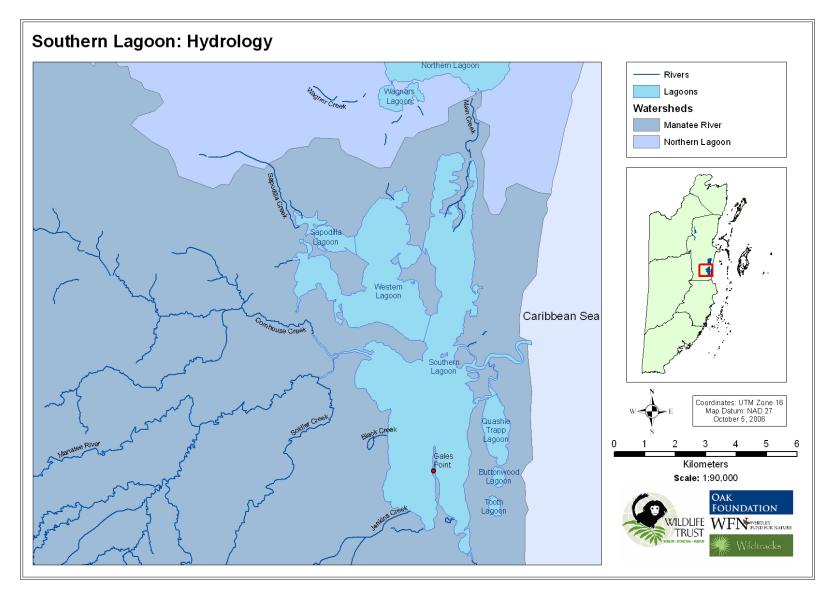
The Southern Lagoon area is located within the Manatee Watershed, which covers approximately 125,400 acres, and lying in the Central Watershed Region (Map 6; BERDS, 2005). Water drains from the surrounding savannas and karst hill slopes into the rivers and creeks that feed into the system – Manatee River, Black Creek, Cornhouse Creek, Sapodilla Creek, Soldier Creek, Jenkins Creek and Quamina Creek (Map 7). Water then flows from the lagoon out to the Caribbean Sea through Bar River, and out to Northern Lagoon through Main Creek.



The convoluted nature of the shoreline of Southern Lagoon has led to the naming of bays and bights within the system – Western Lagoon, Sapodilla Lagoon, and Southern Lagoon all being within the main water body of Gales Point Wildlife Sanctuary, whilst Quashie Trap Lagoon, Buttonwood Lagoon and Katy Pond lie to the east, separated from the main lagoon by an old coastal bar, and from the sea by the most recent beach deposits. These three smaller lagoons are linked north to south to each other, and flow northwards out through Quashie Trap Lagoon and tributary into Bar River to the north and Southern Lagoon to the west (Map 9).

Direction of water flow through Main Creek and Bar River changes depending on the tides, whilst water level within the lagoon system, primarily influenced by tidal patterns (with a variation of water level of between 6 and 10 inches), is also affected by changing wind directions. As with many of the coastal lagoons in Belize, the water level drops with the strong north winds that blow from November to April, and increases later in the year with the strong easterly trade winds.

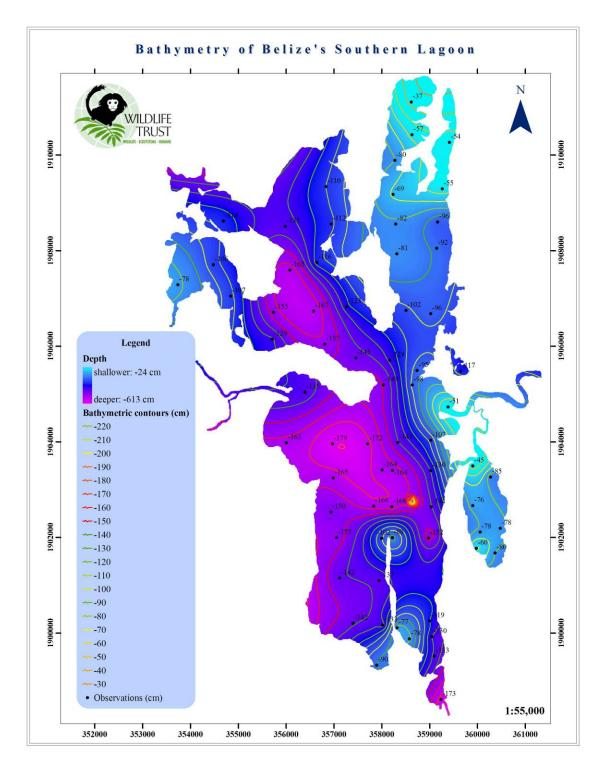
Bathymetry of the system has been mapped under the Wildlife Trust project (Map 8), and clearly highlights the shallow nature of the enclosed lagoon system, with deeper water to the western portion of the lagoon



Map 7: Southern Lagoon: Hydrology

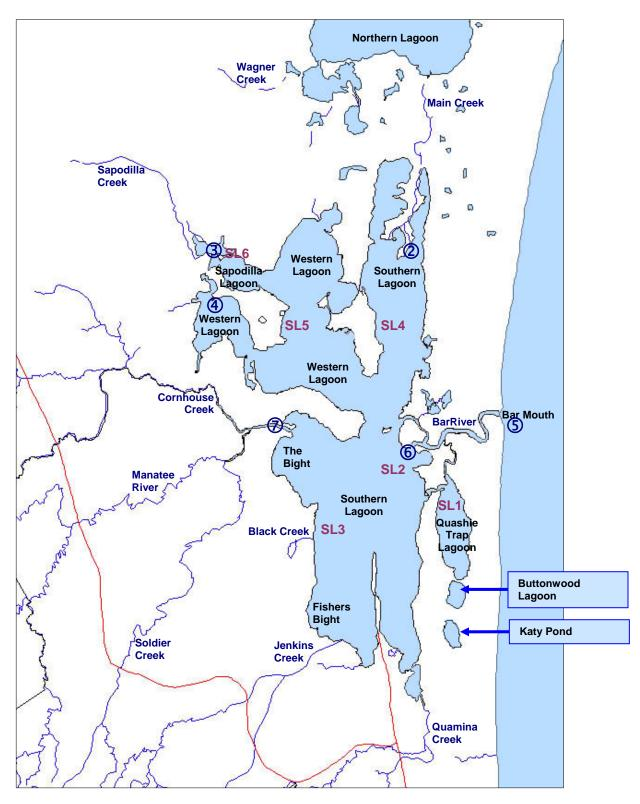
Mapping: A. Lloyd; Wildtracks

Wildtracks...2006



Map 8: Bathymetry of Southern Lagoon

Salinity within the lagoon system is moderated by the freshwater flowing into the system, and is highly variable throughout the system being impacted by surface run off and the reversal of several of the creeks with the tides. It also varies seasonally as rainfall and temperature vary throughout the year.





Wildtracks...2006

5.2.1 Southern Lagoon

Life in Gales Point centers on Southern Lagoon, the largest water body of the Southern Lagoon system (Photograph 1). The beauty and serenity of the lagoon draws tourism to the community, which sits on a narrow peninsula surrounded on three sides by water. Traditionally, fishing has figured prominently in the day to day lives of Gales Point residents. The extensive seagrass beds support a well studied population of Antillean manatees, and in the future, these manatee, the game fish – tarpon and permit among them, and the rich culture of the community – will be relied on to help Gales Point grow as a national tourism resource.



Photograph 1: Southern Lagoon

Most areas of the lagoon are shallow, ranging in depth

from 50cm to 200cm (not including Manatee Hole which is deeper than 10m), with sediment composed predominantly of mud and very find sand (or silt), with coarser sand, small shells and clay in places. Although turbidity is high throughout most of the lagoon system, the shallow depth means that light can penetrate to the bottom in most areas, enabling seagrass and other aquatic vegetation to grow.

Following concerns within the community over a marked decline in fish populations in the lagoon system, Fisheries Department have become more active within the area, enforcing regulations concerning seine nets, leading to a reduction in the level of netting within the lagoon system, and an overall increase in the fish populations – though still far below the original populations that used to support the community.

Active and Potential Impacts:

- Increasing land use change adjacent to the lagoon, with removal of vegetation within the 66' buffer, leading to increased beach erosion and run-off
- Poor sewage disposal, with leaching into the lagoon system, resulting in nutrient enrichment and eutrophication
- Increased boat traffic, with risk of manatee strikes
- Increased agricultural activity on creek and river banks, leading to escalating runoff of agrochemicals and problems of nutrient enrichment
- Seine net use both within the lagoon and across creek access points

Opportunities:

- Scenic vistas, wildlife, and local culture have the potential to attract tourism
- Potential for community management of fish stocks for sustainability
- Attraction of lagoon to researchers through the Wildlife Trust project

5.2.2 Main Creek

Main Creek has provided a transport link between Southern and Northern Lagoon since Europeans settled in the area (Photograph 2). It was important for the early logging industry in the late 1800's and 1900's, when logs and milled wood were floated to Belize City by barge and lighters through Northern Lagoon and then Burdon Canal. Overfishing in the last ten years has led to greater enforcement of fishing regulations by the Fisheries Department, and a decline in the practice of placing seine nets over the creek mouth. Fishermen commented that the reduction of seine netting over creek mouths has led to a noticeable increase in fish numbers (Gales Point community consultations, 2006).

The increase in salinity in April / May, when the easterly trade winds start to blow and consequent running of the *Eugerres plumieri* in the hundreds is recognized by fishermen of Gales

Photograph 2: Main Creek

Point, who time their cast net fishing activities to coincide with the large numbers at this time of year. This traditional haul is

only sustainable if the seine net regulations are strictly enforced, particularly for the north and south Main Creek mouths.

Active and Potential Impacts:

- Threats to the creek inlcude clearance of vegetation from the creek edges, resulting in increased sedimentation, destabilisation of the banks and removal of the mangrove roots, which are recognised as essential as nursery areas for juveniles of many of the commercial fish species.
- With the restricted width of the channel, there is also a significant risk of boat strikes on Antillean manatee, Morelet's and American crocodiles (*Crocodylus moreleti* and *C. acutus*), with past recommendations including creating a slow boat speed zone within the creek area.

5.2.3 Quamina Creek

Traditionally, Quamina Creek has been the drinking water source for the Gales Point community, with people using nonmotorised dories to collect water from upstream. Whilst this use has become less viable with agricultural chemical use upstream, the creek is still used locally for a limited amount of fishing, and for hunting paca, armadillo and green iguana.

Manatees enter the creek occasionally, and Morelet's crocodile is also known to inhabit the upper reaches. With its undisturbed swamp forest and mangrove covered banks, Quamina Creek has potential as a kayaking destination from Gales Point, if managed carefully (Photograph 3).



Photograph 3: Quamina Creek



Active and Potential Impacts:

- Threats to this creek include citrus farming upriver, resulting in chemical herbicide and pesticide washing into the creek during heavy rainfall.
- Past impacts have also been from vehicles traveling on the Coastal Road, which crosses the creek south of the Gales Point junction – a major accidental spill from an oil tanker caused concern of large scale oil pollution in 2000, but was controlled by the Department of the Environment. Oil tanker traffic has increased significantly since then, with tankers transporting oil from Spanish Lookout to Big Creek.
- Past seine netting has reduced both the fish and turtle populations (including the Central American river turtle), but this activity has now been reduced within the Southern Lagoon generally following increased awareness and enforcement activities by Fisheries Department.

5.2.4 Manatee River

Whilst now used primarily for tourism, Manatee River was once important for the transportation of mahogany and cedar logs, floated in rafts downriver and eventually to Belize City (Photograph 4). It was also important for local transport, with many people living on the river bank in the Government Landing area, working river-side plantations and milpas. As the population of Gales Point grew, and that of Manatee River dwindled, the river's importance in the lives of people in the area also diminished. Now the primary use for the river is for fishing and tourism, with boat tours being offered from Belize City and Manatee Lodge. It is also the largest freshwater soure for the lagoon system in the dry season, and is important for species reliant on fresh water such as manatees.



Photograph 4: Manatee River

Active and Potential Impacts:

- The biggest long term threat, both active and potential, to the health of the Manatee River is the clearance of the 66' river bank vegetation, the resulting increase in sedimentation levels,
- Potential threats from increased agricultural chemical use also exist, particularly in areas where bankside vegetation has been removed.
- In-stream sand and gravel mining is also a concern this has taken place near Government Landing, leading to an increase in suspended sediment levels during mining operations.
- The increased tourism boat traffic may present an increased risk of collisions with manatees in the river, and increased erosion of river banks from boat wakes.

5.2.5 Sapodilla and Western Lagoon

It would appear that the majority of local seine net fishing occurs in the Western Lagoon area, with nets being stretched from Tiger Point across the entrance to this north western portion of the Southern Lagoon system. The area is also considered particularly good for fly-fishing, which is one of the potential alternative livelihood options for Gales Point Village tour guides. Tracking data also shows consistent use by female manatees and their offspring in this lagoon area.



Photograph 5: Sapodilla and Western Lagoon Area

Active and Potential Impacts:

- The biggest threat is that of overfishing, primarily through the use of seine nets within the lagoon system.
- Future fly fishing activities may also impact fish stocks if not carefully controlled

5.2.6 Bar River

Important in its function of linking Southern Lagoon with the sea and providing a continual tidal flow into and out of the lagoon system, Bar River is also critical in its role in maintaining local fish stocks (Photograph 6). The basin mangroves that line the river provide essential juvenile nursery areas, and the series of creeks and pools provide shelter for commercial species. This link with the Caribbean Sea is also critical for the manatees, which have been shown to move between the lagoon system and the coastal area.



Photograph 6: Bar River

Active and Potential Impacts:

- Community consultations suggest that past use of seine nets at the Bar Mouth have severely depleted fish stocks within the lagoon system itself
- Off shore shrimp fishing is also thought to be degrading the fish stocks and seagrass viability through trawling activities and poor management of by-catch
- Increasing boat traffic is increasing the risk of manatee strikes
- Poorly managed tourism has the potential to cause disturbance to manatee, nesting birds and other wildlife

5.2.7 Soldier Creek

Representative of the creeks that feed into the lagoon system, this creek supports a representative freshwater fish population, has high tourism value, for swimming, and for the natural beauty of the forest on its banks (Photograph 7).

Active and Potential Impacts:

 Community consultations suggest that small mesh seine nets are being used by Chinese and Central Americans from Dangriga and adjacent communities to catch even the small Astyanax fasciatus to supplement diets



Photograph 7: Solder Creek

- The creek, like the majority of others in this area, are crossed by the Coastal Road, with the inherent dangers of passing vehicles and potential accidents, releasing fuel and oil into the water, and annual flooding undermining the road structure, causing increased sediment load
- Upstream, the creek passes through agricultural lands, at places with land clearance to the waters edge, with increased potential of agrochemical run-off and soil erosion
- Tourism impacts, with increased levels of garbage

5.2.8 Water Quality

Wildlife Trust monitored basic water parameters during intensive sampling periods in 2006, representing the dry (April) and wet (September) seasons (Figure 4).

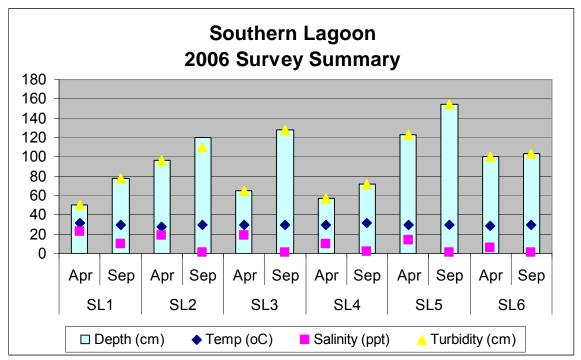


Figure 4: Physical parameters of Southern Lagoon: Collected during vegetation sampling in the dry (April) and wet (September) season for 2006. Depth (cm), temperature (celcius), salinity (parts per thousand) and turbidiy (vertical visibility in centemeters) were recorded.

The depth measurements demonstrated that the deepest points in the lagoon system, excluding the "holes' (depressions in the lagoon bed, found throughout the system) were no greater than 2000cm. During the wet season, water depth throughout the Southern Lagoon system averaged 27.3cm deeper than in the dry season. Water temperature remained relatively stable throughout the year, ranging from 28° to 31°C, with an annual average of 29.9°C (Wildlife Trust).

With water quality being crucial to the health of the lagoon ecosystem – especially to the viability of the seagrass on which the primary focal species, the Antillean manatee, is dependent - a series of water tests were also conducted during this assessment to provide information on basic water parameters for seven sample points (Table 6; Map 9). The samples were analyzed by Belize Water Services Limited, in January, 2006.

Table 6: Water Test Sample Points							
Sample Points							
Sample Point 1	Bird Isle, Northern Lagoon.	UTM Coordinates: 360572; 1918808 (not on map)					
Sample Point 2	Main Creek Mouth (South).	UTM Coordinates: 359071; 1909067					
Sample Point 3	Sapodilla Lagoon Creek.	UTM Coordinates: 353736; 1909751					
Sample Point 4	Western Lagoon.	UTM Coordinates: 353773; 1908068					
Sample Point 5	Bar River (Inner Mouth).	UTM Coordinates: 359152; 1904627					
Sample Point 6	Bar River (Outer Mouth).	UTM Coordinates: 361383; 1905391					
Sample Point 7	Manatee River.	UTM Coordinates: 355284; 1905113					

Conductivity and Salinity

Conductivity (S/cm) and Salinity (ppt)									
Sample Point	1	2	3	4	5	6	7		
Conductivity (S/cm)	8360	8710	17420	23600	25100	26800	330		
Salinity (ppt)	4.7	4.9	10.3	14.3	15.5	16.5	0.2		

Conductivity is a measure of the total concentration of dissolved inorganic salts in the water, through their ability to conduct electricity. It can provide an indication of whether the chemical nature of the aquatic ecosystem is being altered, providing a warning of potential loss of native biodiversity. Fish and other organisms of Southern Lagoon are primarily euryhaline, being adapted to rapid changes in salinity and conductivity with daily tidal patterns superimposed on freshwater flushing during wet season, and concentration of salts during dry season. Estuarine systems are considered to be stable if they show a 5% variation in conductivity from background levels over the year (ANZECC, 1992).

A series of samples were taken from throughout the lagoon system (Table 6), to provide a snapshot of conditions within the system. As expected, salinity (a more specific measure of chlorine ions) is greatest at Bar River mouth (16.5ppt), where the system empties into the Caribbean Sea and lowest at the mouth of the Manatee River (0.2ppt), with varying levels throughout the lagoon system. Year-long monitoring by Wildlife Trust also recorded highest salinity in the Quashie Trap mouth and Bar River at 35ppt in April-May; this consistently when salinity is highest through the system. Salinity within the open lagoons will vary dependent on the tide, increasing as salt water enters the lagoon through Bar River, as the tide comes in, then decreasing as the tide ebbs, and water flows out of Southern Lagoon. Salinity is also lower in Northern Lagoon, the reading for the southern mouth of Main Creek being 4.9ppt.

Moving up Manatee River, salinity decreases with increasing distance from the lagoon, this change also being indicated clearly by changes in the riverine vegetation from mangroves near the river mouth to the riparian forest on the non-saline, rich alluvial soils further upstream. A

similar change is also seen in Quamina Creek, where the mangrove gives way to swamp forest once salinity is 0.0ppt.

Salinity would also be expected to increase sharply during the first major rainfall of the wet season, which will wash salts concentrated in mangrove savanna areas during the dry season into the lagoon system. Increasing rainfall, and inflow from the watershed, will then start to dilute the system, reducing salinity. Another more sustained peak would be expected to occur at the start of the strong easterly trade winds, which will increase the flow of salt water into the lagoon system, resulting in seasonal movements of fish within the system, as seen with the congregation of large numbers of mojarra in Main Creek in April / May. The Central American river turtle also responds to changes in salinity, with local reports suggesting that this species, normally restricted to the freshwater creeks, will enter Sapodilla Lagoon to forage in the seagrass areas during peak wet season, when salinity is at its lowest.

Total Hardness (mg/L)

Hardness (mg/L)							
Sample Point	1	2	3	4	5	6	7
Hardness (mg/L)	931	953	2065	2796	2792	3120	158

Hardness in water is caused primarily by the presence of dissolved calcium and magnesium, derived from limestone (composed of calcium carbonate) and dolomite (composed of calcium carbonate and magnesium). Calcium carbonate sediment, originating in the karstic hill slopes, is carried by the rivers and creeks to the Southern Lagoon system, where it settles out and accumulates to form the lagoon substrate, resulting in all water samples taken within Southern Lagoon being considered hard to very hard (in drinking water, values of 200mg/L and above are considered 'hard'). The presence of *Chara* sp., with its characteristic calcium carbonate encrusted leaves, is considered indicative of the high level of hardness recorded from Southern Lagoon.

Nitrates and Phosphates (mg/L)									
Sample Point	1	2	3	4	5	6	7		
Nitrates (mg/L)	3.54	4.43	4.87	4.43	5.31	8.87	5.31		
Phosphates (mg/L)	0.12	0.12	0.11	0.15	0.11	0.08	0.07		
N:P	30:1	37:1	44:1	30:1	48:1	111:1	76:1		

Nitrogen and Phosphorus

Nitrogen and phosphorus (present primarily as nitrates and phosphates) are essential nutrients for both plants and animals within any water body, and cycle through the natural system. Availability of either one or the other of these compounds is thought to be a limiting factor for plant production in aquatic systems, and an increase in nutrient availability of either compound has the potential to upset the natural balance, resulting in algal blooms and eutrophication.

It is generally accepted that the majority of river systems are phosphorus-limited in the upper, freshwater areas, but become nitrogen-limited downstream in estuarine areas, where the water becomes brackish. This limitation, once thought to be related to salinity, is now considered to be directly related to the total nitrogen (TN) and total phosphorus (TP) concentrations in the water column, and the ratio between the two (TN:TP) (Guildford, 2000). It is generally considered that a TN:TP ratio <20 indicates a nitrogen limited system, whilst ratios > 50 indicate a phosphorus limited system. The majority of the readings lie between the two, suggesting (as with many estuarine systems) that either compound could be limiting dependent on conditions.

Two samples (6 and 7) show higher readings, suggesting phosphorus limitation to plant growth – this is not unexpected for Sample 6, the mouth of Bar River, where it meets the Caribbean Sea.

The reading for Sample 7, however, at the mouth of Manatee River, has a higher than expected ratio, possibly with elevated levels of nitrogen being carried as nitrate (NO_3) in the river from anthropogenic activities upstream.

Nitrate, a naturally occurring form of nitrogen, is normally present at minimal levels within any water body, being released as excreted ammonia or through decomposition, and is often the primary limiting nutrient in marine systems.

Naturally elevated levels of nitrate might be expected adjacent to active bird nesting or roosting sites (such as the two highlighted bird islands in Northern Lagoon), and in the first flush of nutrients leached from the savannas at the start of wet season.

Unnaturally high levels of nitrates may be attributable to agricultural chemicals (fertilizers, herbicides and insecticides) and septic system effluent leaching into the creeks and river system, and from there into Southern Lagoon, and can result in the increased incidence in algal blooms, in increased seagrass epiphyte load, and eventually a decline in the extent and health of seagrass beds within the lagoon system. Levels in Site 7 (Manatee River) are slightly elevated, possibly as a result of agricultural runoff, but do not approach the minimum levels for concern (acceptable nitrate (NO₃) levels in potable water, for example, are 45mg/L). Past research has shown that adverse effects from increased nitrogen loading through agricultural activities or poor sewage disposal have greater impact in areas such as Southern Lagoon, where there is restricted flushing.



Phosphate is also a necessary nutritional component for plant and animal growth, and is considered a limiting factor to seagrass abundance and growth in freshwater systems, and in

Photograph 8: Green algal growth in Southern Lagoon

some estuarine and marine in-shore ecosystems (particularly those with carbonate sediments (Ferdie and Fourqurean, 2004)). As with nitrates, however, too much phosphate can cause excessive seagrass epiphyte growth, reducing light availability, and competition for nutrient availability.

The effects of excessive phosphorus are similar to those of nitrogen loading, also increasing the incidence of green algae, cyanobacteria, and phytoplankton in the water column, all reducing water transparency and the availability of light to seagrass, as well as competing with other organisms for oxygen – especially in such a shallow lagoon ecosystem (Photograph.

The recommended nitrogen concentration for rivers, streams and estuarine systems for avoidance of algal blooms is 0.1 to 1 mg/L, and 0.01 to 0.1 mg/L for phosphorus (a 10:1 ratio of N:P). Higher concentrations are recognised as supporting less diversity (NOAA/EPA, 1988). Any decrease in the distribution and abundance of seagrass within the Southern Lagoon ecosystem as a result in the change of nitrogen and phosphorus concentrations would be considered detrimental to the health of the ecosystem.

General Recommendations

It is important that a baseline of salinity, rainfall, temperature, turbidity and dissolved oxygen, gathered continuously and consistently over several years at pre-defined sample points in the lagoon, should be developed to provide greater understanding of the natural cycles against which changes are being monitored.

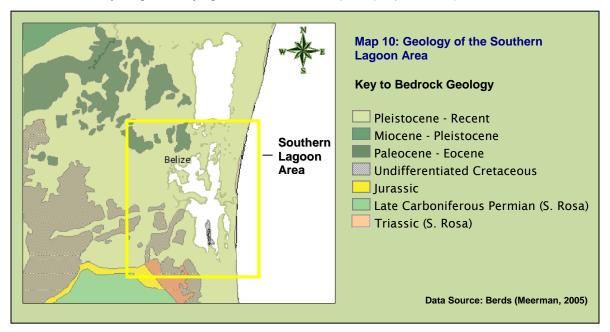
It is also recommended that this be integrated within a comprehensive water quality monitoring programme, with nutrient monitoring being targeted particularly at the creeks and river flowing

from the agricultural areas, and tied into monitoring of seagrass distribution and abundance in Southern Lagoon, and of algal blooms. Phytoplankton levels can be measured through monitoring of chlorophyll a concentrations, to give data on spatial variability and long term trends, for analysis of relationship to nitrate and phosphate levels.

Future water monitoring for nitrates and phosphates should continue, and also include the Manatee River and the major creeks (Quamina, Soldier, Jenkins and Cornhouse) both where they are crossed by the Coastal Road, and 300m upstream from where they enter Southern Lagoon. This is particularly important for Quamina Creek, which is occasionally used as a water source for Gales Point. It should be noted for both phosphate and nitrate monitoring, that the results, whilst useful in measuring and comparing levels of phosphate and nitrate over time, do not distinguish between nutrients that are available for uptake by plants, and those that aren't. Monitoring will also need to account for nutrients stored and released by the lagoon sediment.

5.3 Geology, Soils and Land Use

The Southern Lagoon area is characterized by two main geological features – the low to medium height karst hills formed from Cretaceous limestone rocks of the Campur formation (Miller, 1996), and those of the younger, low lying Pleistocene coastal plain (Maps 10 - 13).



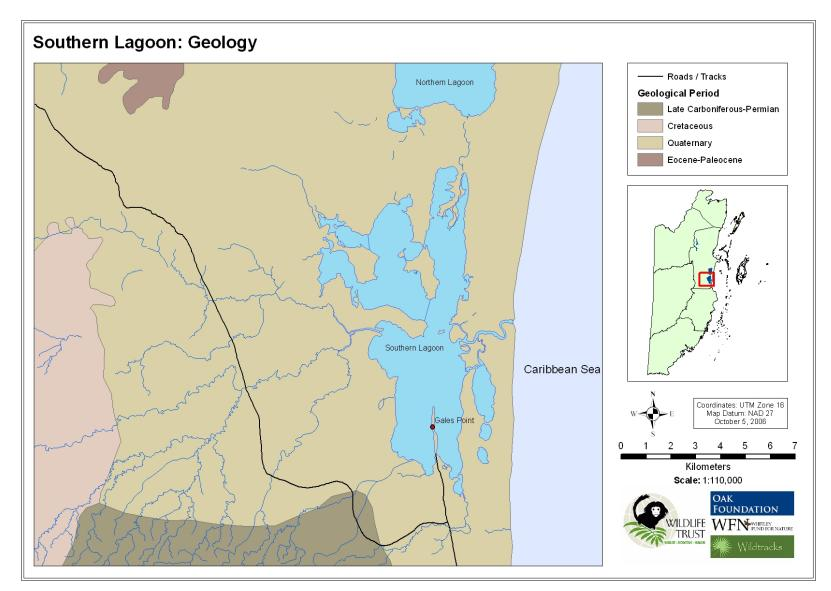
5.3.1 Karst Hills

The north west / west Southern Lagoon area is located in Sibun-Manatee karst region, the most northeasterly of the eight karst regions that have been identified in Belize (Miller, 1996). The area is considered to be an extension of the Boundary Fault region, estimated at 550km², with a maximum relief of 200m (Miller, 1996). Much of the area is tower karst - the final stage in the erosion of limestone deposited on the coastal plain 65 to 125 million years ago, and is indicative of the area being covered by a warm, shallow sea, with calcium carbonate deposition. As dropped, the sedimented sea level limestone bedrock became exposed, and was infiltrated by water, eroding to create sinkholes over time. These increased in



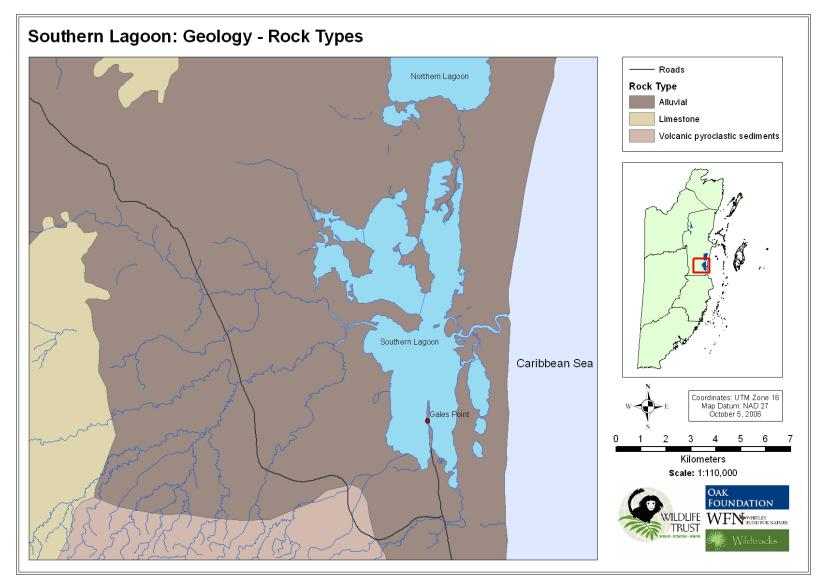
Photograph 9: Cave entrance in typical karst landscape

size over time to gradually join together, leaving only the hardest remnants of the original cretaceous limestone standing as tower karst, rising out of a flat valley floor. The recent nature of the landscape is indicated by the limited amount of colluvium at the base of the towers. Characteristic of this geology are the numerous caves found throughout the area, such as Ben Lomond to the north, as well as sinkholes and underground streams (Photograph 9).



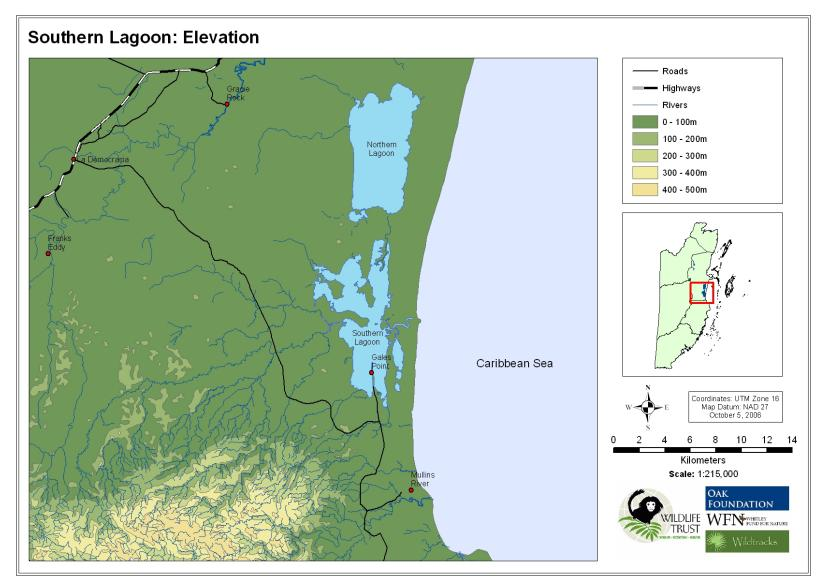
Map 11: Southern Lagoon: Geology (General)

Mapping: A. Lloyd; Wildtracks



Map 12: Southern Lagoon: Rock Types

Mapping: A. Lloyd; Wildtracks



Map 13: Southern Lagoon Area: Elevation

Mapping: A. Lloyd; Wildtracks

The more northerly Peccary Hills area has been described as Tertiary Dolomite (Miller 1996, quoting Cornec, 1986), suggesting it is not a continuation of the karst associated with the Maya Mountains, but a separate formation - this is, however, under debate, and there is little information on whether this is correct, or on how far south this dolomite stretches (whether it extends into the Ben Lomond area).

5.3.2 Pleistocene Plain

The Pleistocene limestone bedrock, deposited by shallow seas between 1.6 million and 8,000 years ago, forms a flat plain lying to the east of the karst hills, and supports a gradient from short grass savanna to open pine forest. It underlies sand-based alluvium deposits derived from the Maya Mountains. The red soils here are acidic, with a low nutrient content and extreme moisture regimes – being saturated in the wet season and droughty in the dry season. Soils are also affected by repeated burning, usually started by hunters during the dry season to attract deer to the ash and new growth. This has also resulted in maintaining the open character of this savanna, with limited regeneration of pine.

Moving north east from the Maya Mountains, across the coastal plain, the underlying limestone get progressively younger, and the neutral to alkaline soils are often very shallow. The youngest soils are found on the coastal deposits, overlying recently exposed coral beds (King et. al., 1993).

Two major soil and land use studies have taken place in Belize – the first a comprehensive study of the whole country by Wright et. al. (1959), looking at soils and associated vegetation assemblages in great detail. The second is a more recent series of studies by King et. al. (1986, 1989 and 1992), based on Wright, but using techniques such as satellite imagery to update the original report.

King et. al. demarcated a number of land regions and systems throughout Belize to classify different soil characteristics. Under this system, three Land Regions and ten Land Systems are recognized within the Southern Lagoon area.

5.3.3 Land Regions

Land Regions are broadscale divisions of the landscape into different units based primarily on topography. The three Land Regions identified within the Southern Lagoon area are the:

- Northern Coastal Plain
- Central Coastal Plain
- Central Foothills

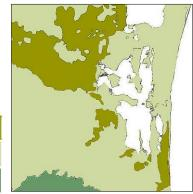
Northern Coastal Plain

The Northern Coastal Plain lies primarily to the north west and west of the Southern Lagoon system (Map 14), and is characterized by isolated karstic hills and valleys of the Paleocene – Eocene era, with shallow, stony, alkali soils, rising out of a flat Pleistocene plain with acidic pine ridge soils.

Northern Coastal Plain

Other Land Regions

Maya Mountain Massif



Map 14: Northern Coastal Plain

Central Coastal Plain

The Central Coastal Plain (Map 15) includes the majority of the land directly surrounding the Southern Lagoon system, stretching into the flood plains of the drainage system that flows into it. These are predominantly young soils – fertile river alluviums and less fertile beach deposits. The former provides good agricultural soils, whilst the latter supporting extensive areas of saline dwarf mangrove savanna.

> Central Coastal Plain Other Land Regions

Maya Mountain Massif

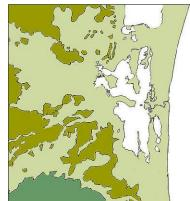


Map 15: Central Coastal Plain

Central Foothills

The steep-sided karst slopes and alluvial plain on which they stand indicate the extent of the Cretaceous limestone that forms the foothills of the Maya Mountain block to the south, and extends into the Sibun-Manatee karst area (Map 16).

> Central Foothills Other Land Regions Maya Mountain Massif



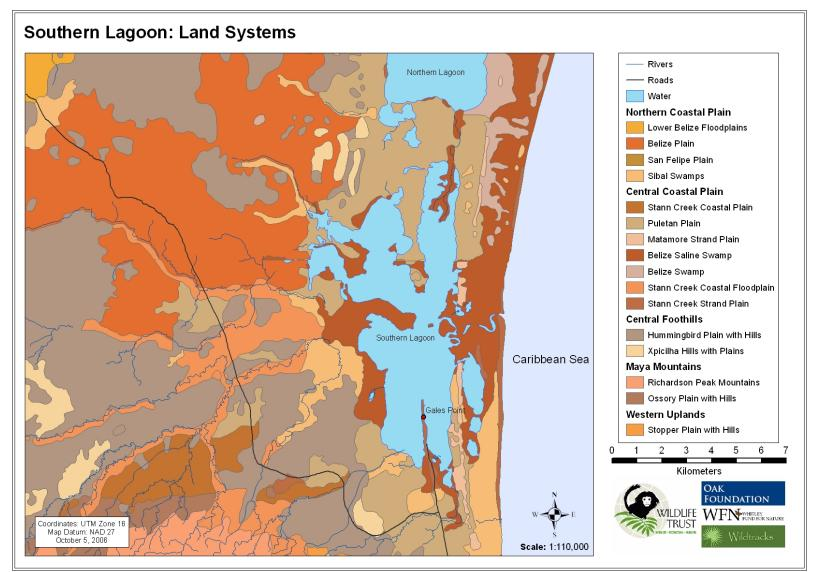
Map 16: Central Foothills

Maya Mountain Massif

Whilst not considered as within the Southern Lagoon area, the presence of the granitic Maya Mountains to the south has played a role in shaping the current land systems, providing alluvial material that is carried by rivers and deposited in the floodplain areas.

5.3.4 Land Systems

Within the Land Regions, classification of Land Systems and soil types are most heavily influenced by the geology and topography of the area, with the parent bedrock and steepness of the terrain playing an important part in soil characteristics. The Southern Lagoon area is categorized as being comprised of ten different Land Systems (Map 17; Table 7; King et. al., 1992).



Map 17: Southern Lagoon: Land Systems

Mapping: A. Lloyd; Wildtracks

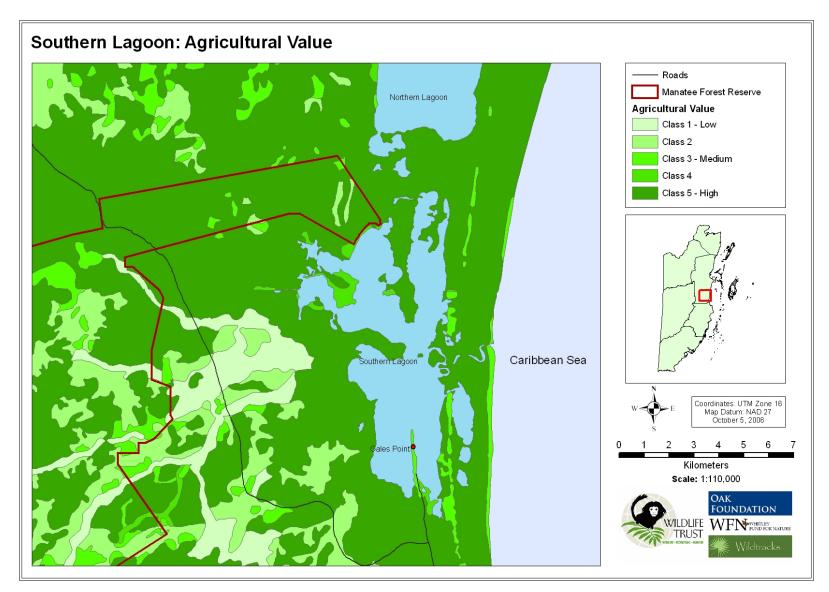
Table 7: Land F	Regions, Land S	ystems and S	oil Types within th	ne Southern Lagoon area	
Land Region	Land System	Subunit	Soil Type Suite: Sub-suite	Characteristics	Location within the Southern Lagoon area
		Pitted Plain	Puletan: *BV: Hattieville + Double Head Cabbage*	Moderately acidic, dry, sandy soils of the deeper deposits of silicaceous old alluvium on the coastal plain, deposited in shallow water. Soils are heavily	Large expanse of low-lying short grass savanna to the west and north west of Western Lagoon, known as Bocotura Pine Ridge. Drains into Cornhouse Creek, the mid reaches of Manatee River, and Sapodilla
	Belize Plain (BP)	Low Plain	<i>Puletan:</i> Bocotura	leached, and waterlog in wet weather, with flooding and surface wash	Creek following heavy rains. Separated from the lagoon front itself by lower lying Puletan Plain. Also
		Braided Plain	<i>Puletan:</i> Bocotura?	occurring. Following heavy rain, sheet wash occurs, collecting in low areas to form temporary swamps and pools	present to the west of Southern Lagoon, south of Horley Point, west of the low tidal flats.
Northern Coastal		Savanna	Tintal:	Permanently waterlogged mineral and	The Savanna Plain subunit follows the course of the
Plain		Plain Herbaceous	Sibal Tintal:	organic soils of freshwater swamps, with a wet peat surface extending to a	creeks draining into Sapodilla Lagoon and a small area adjacent to the confluence of Cornhouse Creek and
		Swamp	Sibal	depth of 50cm or more, overlying	Manatee River. The largest area of Herbaceous
	Sibal Swamp (SW)	Marsh Forest Plain	Tintal: Sibal	waterlogged mineral soils	Swamp forms a broad north-south band to the east to the east and south of Buttonwood Lagoon and Katy Pond. Small patches also occur in low lying areas to the east of Main Creek. Marsh Forest Plain is located to the south of Manatee River, in the Black Creek area, and adjacent to the coast east of Buttonwood Lagoon and Katy Pond
		Flat Plain	Puletan	Sandy topsoils occurring on old coastal deposits, with seasonal waterlogging.	The most extensive area of Puletan Plain lies between Northern and Southern Lagoons, and includes both
	Puletan Plain (TP)	Pitted Plain Very Poorly Drained Basin	<i>Puletan</i> <i>Tintal:</i> Sibal	A wet peat surface extending to a depth of 50cm or more, overlying permanently waterlogged mineral soils	Flat Plain, to the west, and Saline Plain, to the east. To the south west and south east of Southern Lagoon, Saline Plain lies on the edge of the lagoon, giving way to Flat Plain with increasing distance from the water
	Stann Creek Coastal Floodplain (SF)	Low floodplain bench	<i>Melinda:</i> Monkey River	River alluvium with high silt and fine sand content. Soils with moderate nutrient fertility found on floodplain bench supporting riverine forest	This forms the floodplain of the Manatee River, following the course of Cornhouse Creek, Mangrove Creek, Manatee River, Big Creek and Soldier Creek, to the west of Southern Lagoon
Central Coastal Plain	Matamore Strand Plain (SB)	Slightly Undulating Plain	<i>Turneffe:</i> Hopkins + Ycacos + Sibal	Gently undulating bars with poorly drained swales in-between. Deep, pale silicaceous sand coastal deposits that are acidic, base deficient and droughty, and is a relic of past coastal strands	Located in the two coastal ridges – the present east coast beachline south of Bar River (and two areas to the north), and the old coastal ridge that forms the Gales Point peninsula
	Stann Creek Coastal Plain (SP)	Slightly Undulating Plain	<i>Puletan</i> Regalia + Serpon	Old Pleistocene(?) alluvium formed from a combination of coastal and alluvial deposits	Located to the south west of the Southern Lagoon area, adjacent to the Maya Mountains block
	Belize Swamps (BW)		<i>Tintal:</i> Ycacos	Permanent saline and brackish coastal swamps of gleys and peats, with extremely poor drainage, supporting mangrove forest and mangrove savanna	To the north east of Southern Lagoon, forming part of the coastal strip of land that separates Main Creek from the sea
	Belize Saline	Low Tidal Flat	<i>Tintal:</i> Ycacos	On the lower tidal flat areas, deeper, permanently wet mineral and organic saline soils of mangrove swamps. The	Much of the coastal bar separating Southern Lagoon from the sea are low tidal flats, as are the low lying areas from Fisher's Bight north to the southern coast of
	Swamps (TY)	High Tidal Flat	<i>Tintal + Turneffe</i> Ycacos + Hopkins	higher tidal flat areas consist of sandy coastal deposits with beach forest vegetation.	Western Lagoon, and the Main Creek area. High tidal flats are found at Tiger Point, and along part of the north coast of Western Lagoon

Table 7: Land R	Regions, Land S	ystems and S	Soil Types within th	ne Southern Lagoon area (contin	ued)				
Land Region	Land System	Subunit	Soil Type Suite: Sub-suite	Characteristics	Location within the Southern Lagoon area				
		Medium Karst	<i>Chacalte:</i> Cabro > (Xpicilha +San Lucas + Quamina)	Chacalte soils are derived from the limestone karst, with a supply of bases from limestone offset by heavy leaching. Three main subunits are	These soils are located in the karstic region of the Southern Lagoon area.				
Plain with Hill	Hummingbird Plain with Hills (BX)	ingbird Low Karst (Xpic		represented in the area – Cabro, Xpicilha and San Lucas. Cabro soils are the most common in the karst area, and are shallow and bouldery; Xpicilha soils					
Central Foothills		Slightly Undulating Plain	Chacalte: *SC:Regalia + Serpon > Quamina	are of moderate depth, found on lower slopes of the hills; San Lucas are the deepest, found at the base of the hills.	*BV: Belize Valley Soils (Jenkins et. al. 1976) *SC: Stann Creek Soils (King et. al. 1989)				
		Flat Alluvial Plain	<i>Melinda:</i> Quamina > (Puletan + Canquin)	Predominantly weakly developed river alluvium soils					
	Xpicilha Hills with Plains (TX)	High Karst Hills	Chacalte: Cabro	Shallow, stony, dark soils over steep cretaceous limestone karst. Well drained, droughty	Occupies a very small area on the high karstic hills in the Ben Lomond area, to the north of Western Lagoon				
Maya Mountains	Richardson Peak Mountains (TR)	Hill Slope	This occurs outside the bedrock.	This occurs outside the project area, forming a large escarpment south of the karstic hills, formed from uplifting of the granite bedrock.					
Based on: King et. a	I., 1993								

5.3.5 Land Use

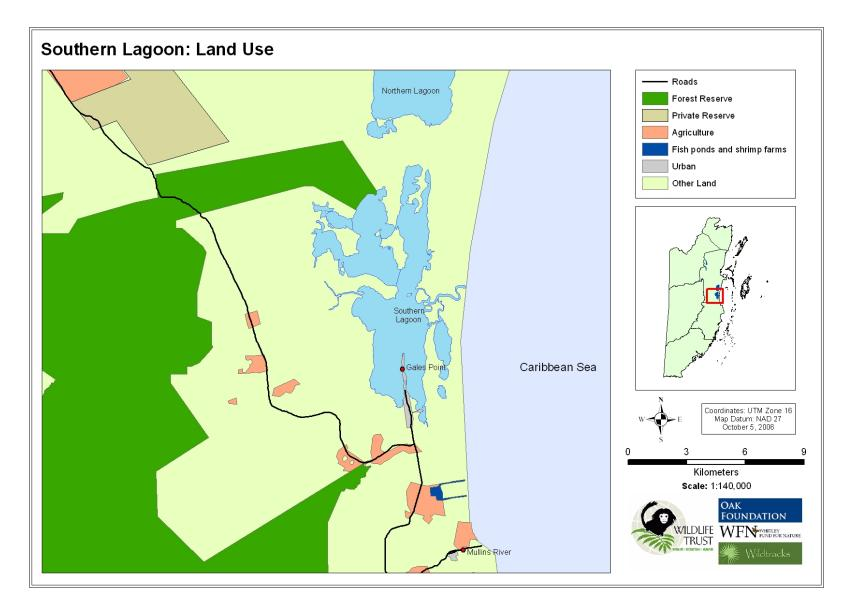
King et. al. (1993) also mapped potential land use, agricultural values and land use limitations within the project area (Table 8; Maps 18 and 19) – the majority of the coastal plain surrounding the lagoon system is of limited agricultural value, with low nutrient content, flooding in wet season and experiencing drought conditions in dry. The old coastal ridges to the east of Southern Lagoon (including Gales Point peninsula itself) form bars of more fertile soils, with recommended land use for citrus and bananas. The more fertile soils of the area lie further from the immediate coastal plain, in areas with alluvial or colluvial soils, along the middle reaches of the rivers and creeks, and in the valleys of the karstic hills. It is these areas that are being used for current agriculture – predominantly for citrus plantations along the Coastal Road.

Table 8: Agricultural Value and Land Use Limitations							
Class	Limiting Factors	Current Land Use Recommended Land Us					
Class 1	Wetness, flooding	Citrus, milpa farming	Citrus, bananas, rice, vegetables				
Class 2	Erosion, shallow soils, variability	None or limited	Protective forest, Milpa farming on lower slopes				
Class 3	Erosion, shallow soils, variability, Nutrients	None or limited	Citrus, banana, rice, vegetables				
Class 4	Wetness, salinity	None or limited residential	Coastal protection				
Class 5	Nutrients, drainage, moisture	Hunting, limited	Pine				



Map 18: Agricultural Value within the Southern Lagoon Area

Mapping: A. Lloyd; Wildtracks



Map 19: Land Use within the Southern Lagoon Area

Mapping: A. Lloyd; Wildtracks

6.0 Biodiversity Assessment

6.1 Introduction

The conservation importance of an area is typically determined through an assessment of its biodiversity, achieved through recording the species presence, species distribution, condition and /or abundance of key species. Where a good baseline exists, a biodiversity assessment can concentrate on the latter, looking at species densities and abundance in different ecosystems, or comparisons with other areas of Belize or the region. In this instance, however, where little baseline data exists, the primary biodiversity assessment requirement is for data on species presence and distributions, to provide a baseline for future work on abundance during the development of a conservation plan.

Baseline data for Southern Lagoon itself is not well collated, with no central repository of information. Reports from the initial development of the Manatee Special Development Area, provided by the Gales Point Wildlife Sanctuary Community Management Committee, were invaluable for providing an overview of the biodiversity of the area, but are significantly outdated in view of the development that has taken place in the area over the last ten years. Data was also accessed from Environmental Impact Assessments conducted within the area, and from studies conducted by Wildlife Trust.

The aquatic component of the biodiversity assessment covered both the brackish lagoon systems and the freshwater streams and rivers in the immediate vicinity. As well as diurnal and nocturnal point observations in a wide variety of water bodies, and snorkel transects within Main Creek, Quamina Creek, Soldier Creek and Manatee River, data was also gathered from previous reports, from the local fishermen, from analysis of fish catch, and from sports fishermen using the area.

The terrestrial vegetation component of the current biological assessment of the Southern Lagoon area focused largely upon the collection of validated data on vegetation types, from transects, ground-truthing point surveys, aerial reconnaissance and photography, to determine the actual vegetation types, their location, and extent, and to generate an updated ecosystem map for the area. Predominant and / or characteristic species of flora, and relative abundances associated with each habitat were identified and listed where possible.

Preliminary site visits to each of the main habitat types within the area of interest highlighted by the Gales Point community participants were used to ground-truth existing ecosystem mapping (Meerman & Sabido, 2001 & 2004), and identify principal discrepancies, and develop preliminary lists of predominant plant species for each ecosystem. Resultant data was then used to re-evaluate the existing ecosystem map, and identify the locations for point stops where further ground-truthing would be required.

Point surveys were conducted within each of the identified ecosystems, and across ecoclines, noting habitat structure, predominant species, relative abundance, and drainage characteristics, to provide additional and broader coverage within the survey time available.

The major vertebrate groups were surveyed using a variety of techniques – a series of transects and point surveys were used to initiate a bird species list for the area, and data was also analyzed from field studies in the adjacent Runaway Creek private reserve. Mammals were recorded from opportunistic sightings, from signs of their presence (tracks and faeces), and from nocturnal surveys. Reliable local reports were also noted, as were past survey results (primarily Meerman, 1996; Greenlee, 1994; McAnanay and Thomas, 2003). Amphibians were surveyed

along nocturnal transects, and reptiles were surveyed largely opportunistically during ecosystem ground-truthing.



Photograph 10: Fish identification using dichotomous keys

Training for community members in the various field techniques was integrated into the biodiversity assessment framework, with community representatives taking part in all field surveys (Photograph 10).

This provided an opportunity to train community participants in the use of dichotomous keys, identification guides, and diurnal and nocturnal transects and point surveys, whilst also giving a forum for exchange of information, and full community input into the development of the biodiversity assessment, accessing the broad knowledge base of stakeholders such as Kevin Andrewin.

6.2 Ecoregions and Ecosystems of the Southern Lagoon Area

6.2.1 Ecoregions

Ecoregions are defined as "*large areas of relatively uniform climate that harbour a characteristic set of species and ecological communities*" (WWF Ecoregion Program, 2001), and are used to describe broad associations of ecosystems.

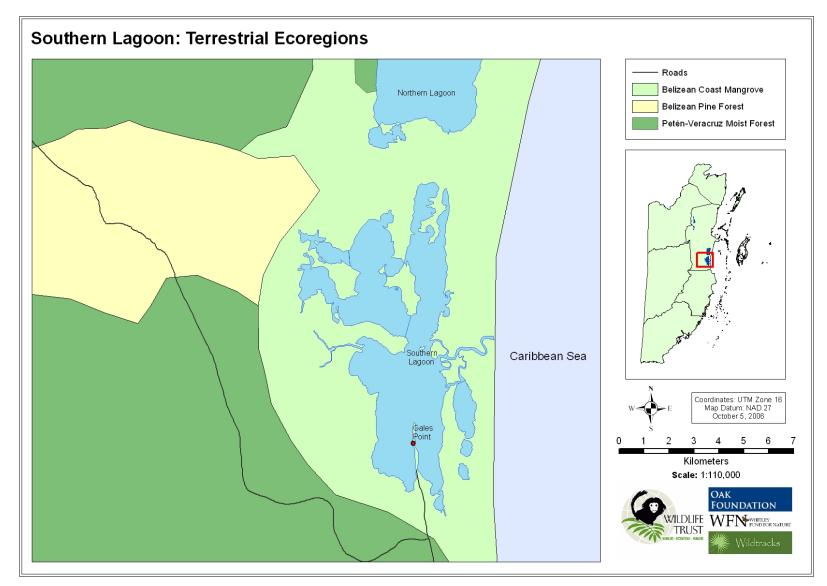


Photograph 11: Southern Lagoon

Southern Lagoon (Photograph 11), with its associated coastal wetlands, lagoons, seagrass beds and mangroves, lies within the **Mesoamerican** Caribbean Reef ecoregion (WWF 200 Ecoregion #235), one of four ecoregions defined within the Western Tropical Atlantic under the WWF 200 Ecoregion Programme). This ecoregion, stretching from the northern tip of the Yucatan Peninsula in Mexico to the Bay Islands in Honduras, provides critical habitat for many threatened species, including the Antillean manatee (Trichechus manatus manatus), and the critically endancered goliath grouper (Epinephelus itajara), Central American river turtle (Dermatemys mawii) and hawksbill turtle (Eretmochelys imbricata).

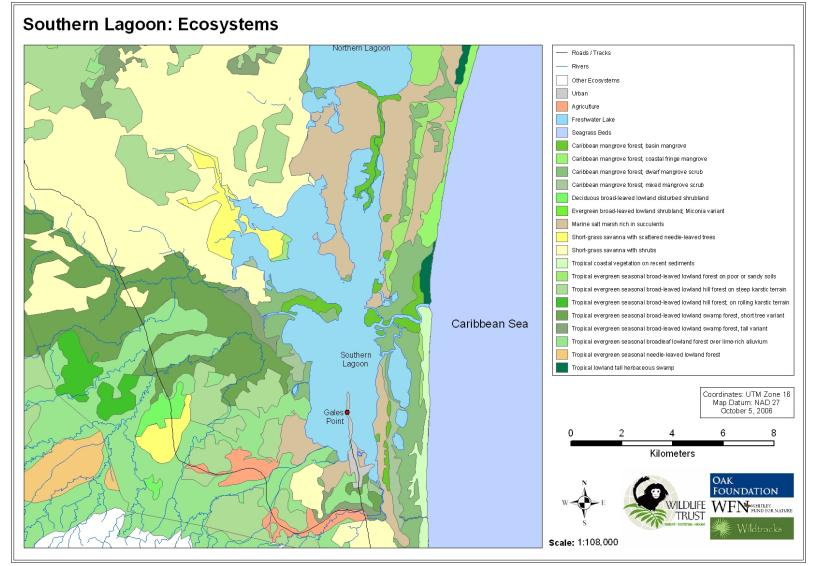
Within the Southern Lagoon system, the predominant vegetation is *Halodule*, an aquatic flowering plant that provides shelter and food resources for a large number of commercial marine fin-fish species (in the Gulf of Mexico, it is estimated that between 70 and 90 percent of commercial fish species spend some part of their life in the seagrass habitat (FDEP, 2001)).

Under the WWF Terrestrial Ecosystem initiative, the tropical and subtropical moist forest biome of the Neotropical biogeographic region is further subdivided into eighty Ecoregions, of which three are represented within the terrestrial component of the Southern Lagoon area – the **Petén-Veracruz Moist Forest**, the **Belizean Pine Savanna** and **Belize Coastal Mangrove** (Map 20). Gales Point Wildlife Sanctuary itself lies within the Belize Coastal Mangrove Ecoregion, with Belizean Pine Savanna and Petén-Veracruz Moist Forest to the west.



Map 20: Ecoregions (WWF)

Mapping: A. Lloyd; Wildtracks



Map 21: Southern Lagoon: Ecosystems (after Meerman, 2005)

Mapping: A. Lloyd; Wildtracks

6.2.2 Ecosystems

Twenty two ecosystems have been identified in the area under the UNESCO classification system – twenty terrestrial ecosystems and two aquatic systems (including a third, seagrass beds, as a nested system) (Map 21; Table 9).

Table 9:	Terrestrial Ecosystems of the Southern Lagoon Area
Legend	UNESCO classification
19	Tropical evergreen seasonal broadleaf lowland forest over rolling calcareous hills
20	Tropical evergreen seasonal broadleaf lowland forest over steep calcareous hills
28	Tropical evergreen seasonal broadleaf lowland forest over calcium-rich alluvium
29	Tropical evergreen seasonal broadleaf lowland forest over poor or sandy soils
42	Tropical evergreen seasonal broadleaf lowland swamp forest: high variant
43	Tropical evergreen seasonal broadleaf lowland swamp forest: low variant
47	Dwarf Mangrove Scrub
49	Caribbean mangrove forest: mixed mangrove scrub
50	Caribbean mangrove forest: coastal fringe mangrove
51	Caribbean mangrove forest: riverine mangrove
52	Caribbean mangrove forest: basin mangrove
56	Evergreen broad-leaved lowland shrubland: Miconia variant
58	Deciduous broad-leaved lowland disturbed shrubland
60	Deciduous lowland riparian shrubland of the plains
62	Short-grass savanna with scattered needle-leaved trees
63	Short-grass savanna with shrubs
65	Eleocharis marsh
66	Marine salt marsh rich in succulents
69	Tropical coastal vegetation on recent sediments
71	Tropical lowland tall herbaceous swamp
74	Rooted underwater communities of flowing water
761	Brackish / Saline Lagoon

Marine Ecosystems

The principle aquatic ecosystem of the project area – the brackish coastal lagoon - provides food resources and shelter for many plant and animal species, supporting complex food webs. This ecosystem, along with the associated estuarine and wetland areas, also provides important ecosystem services, such as providing sediment filtration and flood and erosion control.

Brackish / saline lagoon (UNESCO code 761)

This ecosystem category encompasses Southern Lagoon and the associated water bodies in the area. In the estuarine system of Southern Lagoon, salinity varies daily and seasonally, with tidal and climatic influences – which impact flow rate and direction through the various creeks and channels, and the abundance of the seagrass and algae.

The lagoon supports a large biomass of aquatic vegetation, including sizeable areas of the predominant fegetation - shoal grass (*Halodule wrightii*), considered to be the primary

manatee food resource for these obligate grazers, the only herbivorous aquatic mammal within the lagoon. Shoal grass, a submerged flowering plant, is patchily distributed throughout the lagoon at all depths and is found in a range of salinities. It appears to be most abundant in the shallow waters of Quashie Trap Lagoon (Map 9; SL1), and almost absent from Sapodilla Lagoon. Grazing, boat propellers and other physical disturbance contribute to the patchiness of distribution – a typical feature of seagrass beds.



Photograph 12: Wigeon grass (*Ruppia maritima*)

A second seagrass species, Wigeon grass (*Ruppia maritima*), first identified by Wildlife Trust in 2005 (Auil, pers. com.) is also found in the lagoon and has been highlighted in the United States for its importance for waterfowl (Photograph 12). It is similar in appearance to shoal grass but is less widespread in this ecosystem. Patches of this species, also thought to be an important food plant for manatees, have been found close to Tiger Point in Western Lagoon (Auil, 2005). Both the seagrass species that inhabit the lagoon are euryhaline and eurythermal - capable of growing in shallow lagoon waters that may vary dramatically in salinity and temperature.

A number of species of algae also occur in the lagoon, including a filamentous green alga (*Chaetomorpha* sp.?), present in Sapodilla Lagoon. This genus grows in mats, and is often found in high nutrient areas (such as around bird colony islands) – it's presence in Sapodilla Lagoon, however, does not appear to be linked to such activity. *Chara* sp. (species

unknown – likely more than one) is the second most common species, and is also abundant in Sapodilla lagoon, where seagrass is apparently absent – this lagoon has a very low salinity which, though not beyond the tolerance threshold of the seagrass species, may give the algae a competitive advantage.

Green algae of the Dasycladaceae family are found in Western Lagoon, near Tiger Point, and are also abundant on mangrove roots in Main Creek. Species such as *Bataphora sp.* grow on hard substrates, and were recorded in most areas where rocks were present in the lagoon. It is expected that further survey work in the area will show this species to be present wherever there is suitable substrate for its growth.

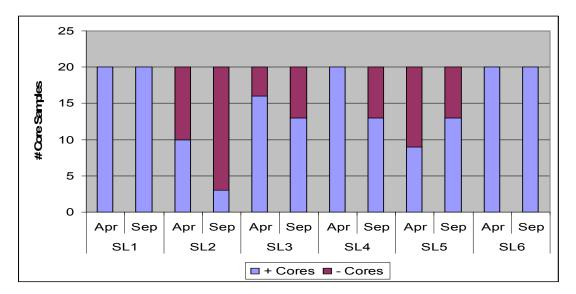


Figure 5: Vegetation Sampling Results: Number of core samples with vegetation (any species) during dry (April) and wet (September) vegetation sampling.

Southern Lagoon has more available food (in terms of types and biomass) for manatees than does the Northern Lagoon. As the water salinity decreases in the wet season, available vegetation decreases (Figure 5, September results) (though algae abundance in some sites does increase with increased rain / decreased salinity). With the excessive rainfall experienced in the latter part of 2006 and early 2007, vegetation was less abundant than expected from research in previous years, and the larger animals likely traveled outside of the lagoon system to forage on the *Thalassia*-rich seagrass beds located off-shore and south of the lagoon, near Mullin's River, where many manatees have been observed during aerial surveys.

Future analysis will be conducted looking at correlations between the physical water parameters with vegetation availability and changes in established, long-term manatee distribution patterns (N. Auil, pers. com.).

Terrestrial Ecosystems

In order to develop more extensive baseline data on the system as a whole, to assess the natural resources within each system, and to feed information into the proposed management planning and community tourism development planning processes, the terrestrial ecosystems in the focal area surrounding the Southern Lagoon complex, were included in this survey, at the request of the Wildlife Trust and the Gales Point Community.

The terminology of ecosystem classification used in the Belize Ecosystems Map (Meerman & Sabido, 2001; Meerman, 2004) has been applied in this assessment, to facilitate future assessment of conservation importance of the various ecosystems in this location (within the national context), and to help in the prioritization of research and conservation actions. Of the 18 ecosystems previously identified and mapped under the Central American Ecosystem Map (Meerman & Sabido, 2001; Meerman, 2004), one (tropical evergreen seasonal needle-leaved lowland forest) is now discounted. Three others (tropical evergreen seasonal broadleaf lowland swamp forest: tall tree variant; dwarf mangrove scrub, and Eleocharis marsh) were added during the current biodiversity assessment.

Previous ecosystem mapping exercises covering this project area include those of Wright et. al. (1959), Lyon et. al. (1999), Meerman & Sabido (2001) and Meerman (2004). Of these, the work of Lyon et. al. is the most accurate – being based on more extensive groundwork. All are incorporated to a greater or lesser extent within this updated assessment, errors are corrected where possible, and further ground-truthing was conducted to verify validity of the ecosystem characterizations and mapping. As the UNESCO ecosystem categories are generally at a finer scale than those of Lyon et. al., there is often no direct 'translation' from one to the other – though in fact the rather broader system used by Lyon et. al. may be rather more meaningful on the ground.

Tropical evergreen seasonal broad-leaf lowland forest over rolling calcareous hills (UNESCO code 19)



This ecosystem occurs around the lower limits of some of the steep karst hills – generally in a narrow band of as little as 25-40m, ending abruptly as the steep limestone cliffs and rock outcrops emerge from the foothills Photographs 13 and 14). The system is intermediate in terms of species composition and forest structure between that of the steep karst slopes and that of the alluvial plans. This habitat can be defined by its canopy height, with tree height higher than on the steeper slopes, with many trees up to 25m or more. It is also defined by the presence of *Dialium guianense* (largely absent from the flat alluvial plain), and by the absence of *Gaussia maya* and *Plumeria obtusa* (largely confined to the steep karst hills ecosystem). This ecosystem is considered to be significantly under-represented within the currently protected areas system of Belize (Meerman, 2005), with only




29,400 acres protected nationally – as compared with the national target of 55,500.



Photograph 13: (Above) The broadleaf forest on the karst hills west of GPWS has a mature stature, with open understoryPhotograph 14: (Below) The vegetation of the short-grass

savanna ends abruptly at the base of the karst hills.

 Tropical evergreen seasonal broad-leaf lowland hill forest over steep calcareous hills (UNESCO code 20)



Photograph 15: Lowland Hill Forest over steep calcareous hills, with limestone cliff face

Predominant or common species include: Attalea cohune, Aspidosperma megalocarpon, Astronium graveolens, Bernoullia flammea. Brosimum Caesalpinia alicastrum, Bursera simaruba, gaumeri, Cecropia peltata, Ceiba pentandra, neurochlamvs. Coccoloba Chamaedorea Crvosophila belizensis. Cordia alliodora. stauracantha. Cupania Desmoncus sp., Dialium guianense, Dracaena orthacanthos. americana, Gaussia maya, Ficus sp., Guazuma ulmifolia, Heliconia spissa, Manilkara staminodella, Metopium brownei, Pimenta dioica, Piper hispidum, Pouteria sp., Protium copal, Sabal mauritiiformis, Schizolobium parahyba, Simarouba glauca, Spondias radlkoferi, Vitex gaumeri, Vitis tiliifolia, Xylopia frutescens, Zamia polymorpha, Zanthoxylum sp. and Zuelania guidonia. Ground cover plants include Adiantum tenerum, Anthurium schlechtendalii, Begonia sericoneura, Tradescantia spathacea and Selaginella sp.. Towards the tops of the hills, species such as Lysiloma latisiliquum, Plumeria obtusa and the orchids Catasetum integerrimum, Encyclia cochleata and Myrmecophila tibicinis become more abundant (Photograph 15).

Tropical evergreen seasonal broadleaf lowland forest over calcium-rich alluvium (UNESCO code 28)



Photograph 16: Riparian forest -Broadleaf lowland forest over calcium rich alluvium, on the banks of the Manatee River Located in the flat lowlands between the karst hills, to the west of the savannas, and along the rivers, this ecosystem shows significant variation in stature and species composition, reflecting variation in hydrology and past land use. Undisturbed areas have a very high canopy, with emergents reaching 30m in height – some of the tallest forest in Belize. Species richness is high. Forest on this soil-type is one of those most favoured for farming.

Species within this ecosystem include: Acacia collinsii, Acacia dolichostachya, Acosmium panamense, Aechmea bracteata, Alibertia edulis, Anthurium sp., Ardisia sp., Aristolochia spp., Aspidosperma megalocarpon, Attalea cohune, Bactris major, Bactris mexicana, Balizia leucocalyx, Bauhinia herrerae, Bauhinia jenningsii, Bromelia

plumieri, Brosimum alicastrum, Bucida buceras, Bursera simaruba, Caesalpinia gaumeri, Calophyllum brasiliense, Cassia grandis, Cecropia peltata, Cedrela odorata, Ceiba pentandra, Chrysophyllum mexicanum, Coccoloba barbadensis, Coccoloba belizensis, Cochlospermum vitifolium, Cojoba arborea, Costus pulverulentus, Cryosophila stauracantha, Cupania belizensis, Dalbergia stevensonii, Desmoncus orthacanthos, Dioscorea sp., Encyclia cochleata, Epidendrum nocturnum, Epidendrum rigidum, Eugenia sp., Ficus spp., Gouania sp., Guazuma ulmifolia, Guettarda combsii, Hampea trilobata, Helicteres quazumifolia, Inga pinetorum, Licania platypus, Lonchocarpus quatemalensis, Luehea speciosa, Manilkara staminodella, Manilkara zapota, Metopium brownei, Miconia argentea, Passiflora biflora, Passiflora coriacea, Philodendron spp., Piper amalago, Piper auritum, Piper hispidum, Piper peltatum, Pimenta dioica, Piscidia piscipula, Pisonia aculeata, Pithocellobium sp., Polypodium sp., Pouteria campechiana, Protium copal, Psychotria poeppigiana, Quararibea funebris, Renealmia sp., Roupala montana, Roystonea regia, Sabal mauritiiformis, Sapindus saponaria, Schizolobium parahyba, Selaginella sp., Siparuna thecaphora, Spondias radlkoferi, Stemmadenia donnell-smithii, Swartzia cubensis, Swietenia macrophylla, Smilax sp., Solanum sp., Syngonium sp., Tabebuia rosea, Tabernaemontana alba, Tabernaemontana arborea, Thevetia ahouai, Trichospermum grewiifolium, Trophis racemosa, Vanilla sp., Virola koschnyi, Vismia camparaguey, Vitex gaumeri, Vitis tiliifolia, Zamia polymorpha, Zanthoxylum sp. and Zuelania guidoni.

Regionally, this ecosystem has been greatly reduced from historical range – having greater agricultural potential than ecosystems occurring on many other soil types. In Belize, only 61% of the target of 33,670 acres is currently protected.

Tropical evergreen seasonal broad-leaf lowland forest on poor or sandy soils (UNESCO code 29)

This ecosystem lies east of Southern Lagoon, but was not visited in the course of the current survey. Species likely to occur here include *Attalea cohune, Bactris mexicana, Bucida buceras, Calophyllum brasiliense, Coccoloba spp., Miconia spp., Simarouba glauca, Terminalia amazonia, Virola koschnyi, Vochysia hondurensis* and *Xylopia frutescens*. This is another ecosystem that is under-represented by 38% within the national protected areas system, with the target level of protection being approximately 33,000 acres.

Tropical evergreen seasonal broadleaf lowland swamp forest: high variant (UNESCO code 42)



Photograph 17: Lowland swamp forest (high variant) lining Quamina Creek

The swamp forest in this locality grades from the low variant in a rather ill-defined ecocline. Predominant plant species include: *Bactris major, Bucida buceras, Calophyllum brasiliense, Coccoloba belizense, Cryosophila stauracantha, Desmoncus orthacanthos, Ficus sp., Metopium brownei, Pachira aquatica, Pterocarpus officinalis, and Swietenia macrophylla.* The ground is evidently flooded for several months of the year, with very extensive hogwallow relief. Tracts of this forest type occur along the southern portions of Quamina Creek (Photograph 17).

Tropical evergreen seasonal broad-leaved lowland swamp forest: low variant (UNESCO code 43)

Good examples of this ecosystem can be seen along and to the south of Manatee River and in the lower reaches of Soldier Creek. Species such as *Acoelorraphe wrightii, Bucida buceras, Cameraria latifolia, Chrysobalanus icaco* are common epiphytic *Aechmea sp.* and *Tillandsia spp.* bromeliads are locally common. *Pachira aquatica* is present in low densities, as is *Manilkara zapota. Coccoloba belizensis* and *Sabal mauritiformis* are present in the slightly less waterlogged areas. This ecosystem also occurs to the south of Southern Lagoon along portions of Quamina Creek, where it grades into tropical evergreen seasonal broadleaf lowland swamp forest: tall tree variant. Where these creeks and rivers meet



Photograph 18: Lowland swamp forest (low variant) on Quamina

the saline lagoon, a transition zone is indicated by the presence of red mangrove (Photograph 18).

Dwarf mangrove scrub (UNESCO code 47)

Extensive tracts of this ecosystem occur within the Southern Lagoon area - this ecosystem was identified with marine salt marsh rich in succulent plants in the Belize Ecosystems Map (Meerman & Sabido, 2001; Meerman 2004), from which it differs largely in having a much lower species richness. It tends to have a low and relatively uniform canopy of 1 - 1.5m, and characteristically occurs on saline mudflats. With a minimal increase in elevation (generally no more than 5-10cm), this system becomes more species rich and grades into the marine salt marsh (Photograph 19). The dominant species is *Rhizophora mangle*.



Photograph 19: Dwarf Mangrove Scrub

Caribbean mangrove forest: mixed mangrove scrub (UNESCO code 49)

Often bordering dwarf mangrove scrub mudflats or marine salt marshes, this ecosystem has a rather higher canopy (2-6m), and has a greater diversity of woody species – including the three mangroves (*Avicennia germinans, Laguncularia racemosa* and *Rhizophora mangle*) as well as *Conocarpus erecta* and *Myrica cerifera*, usually with a dense ground cover of sedges and grasses.

Caribbean mangrove forest: coastal fringe mangrove (UNESCO code 50)

Occurring along sections of the river near Bar Mouth, and along portions of the beach, this ecosystem is dominated by *Rhizophora mangle*, with looping stilt roots stretching out into the water.

Caribbean mangrove forest: riverine mangrove (UNESCO code 51)

Occurring along lower portions of Manatee River, this ecosystem is dominated by *Rhizophora mangle*, with a canopy up to 15-18m, on permanently waterlogged soils. This ecosystem is severely under-represented within the protected areas of Belize, with only 16% of the 9,520 acres targeted for inclusion within the protected areas currently protected (Meerman, 2005).



Photograph 20: Riverine Mangrove lining Bar River

Caribbean mangrove forest: Basin mangrove (UNESCO code 52)

This ecosystem occurs in low-lying depressions in several areas – and can be seen on the bar northeast of the mouth of Manatee River, and at the entrance to Bar River. Most stands are tall, with a canopy height of at least 10-15m, and are primarily dominated by *Rhizophora mangle*, interspersed with specimens of *Avicennia germinans*. Species predominance

appears to be dictated by the dynamics of seasonal flooding and by salinity. Structurally, this system differs little from riverine mangrove.

 Evergreen broad-leaved lowland shrubland, Miconia variant (UNESCO code 56)



Photograph 21: Lowland shrubland (Miconia variant)

icaco, Eugenia spp., Miconia spp., Piper amalgo and *Xylopia frutescens* being abundant. *Symphonia globulifera* and *Terminalia amazonia* were recorded in the transition zone with the forest of the steep karstic hills. Small areas of this system do occur along the savanna margins – for example on the trail to Ben Lomond's cave (Photograph 21). Only 47% of the

This ecosystem characteristically occurs at the foot of karst hills bordering onto savanna habitats, with *Acoelorraphe wrightii, Bucida buceras, Chrysobalanus*

national target area for protection of this system is met by the current protected areas system.

Deciduous broad-leaved lowland disturbed shrubland (UNESCO code 58)

An area of this system has been mapped along a section of the middle-reaches of Soldier Creek (Meerman, 2004) – this shrubland is in early successional regeneration from past farming activities. Much of the area has in fact now regenerated to a low forest (over 5m tall), such that the extent of disturbed shrubland is rather more limited than in the earlier mapping.

Deciduous lowland riparian shrubland of the plains (UNESCO code 60)

Small patches of this ecosystem occur along the banks of Manatee River and Soldier Creek, and include a mosaic of tall reeds, rushes, grasses and sedges interspersed with shrubs. These areas are ones that have been exposed to past disturbances, with the vegetation including a high proportion of early colonizing species. Whilst some of these disturbances may have been natural – from riparian erosion, the majority lie within the areas once farmed by the inhabitants of Gales Point and demonstrate the relatively slow regeneration from anthropogenic clearance and fires in such conditions. The patches were too small to be mapped within the resolution of the current survey.

Short-grass savanna with scattered needle-leaved trees (UNESCO code 62)

This open, grassland savanna is dominated by scattered, low-density *Pinus caribaea* and *Quercus oleoides*. The grasslands harbour quite a diverse assemblage of graminoids and herbaceous plants, with the terrestrial orchid *Bletia purpurea* and passionflower *Passiflora urbaniana* adding another highly visible component to the herbaceous ground-cover, along with the cycad *Zamia polymorpha*. Stands of *Acoelorraphe wrightii, Byrsonima crassifolia, Curatella americana* and *Gliricidia sepium* are interspersed amongst the pines and oaks. This ecosystem now covers an area that is evidently



Photograph 22: A stand of Caribbean pine within short grass savanna Wildtracks...2006

significantly reduced from historical coverage, frequent anthropogenic fires having eradicated pine from areas where they occurred as recently as 20 years previously, leaving a 'shortgrass savanna with shrubs'. With the degradation of this ecosystem in relatively recent history, and without significant fire management, and habitat replenishment, it is unlikely that this ecosystem will continue to support breeding populations of key species such as the endangered yellow-headed parrot.

A little under half the area of this ecosystem targeted for conservation management is met by the current protected areas system of Belize (Meerman, 2005). Additionally, another significant conservation concern regarding this ecosystem is the steady, almost annual degradation that is taking place – frequent anthropogenic fires push the system towards that of short-grass savanna with shrubs, as the populations of pine trees are unable to withstand the frequent fires.

Short grass savanna with shrubs (UNESCO code 63)

Actual coverage of this ecosystem is dynamic, and is increasing over its historical extent as a result of anthropogenic fire, with pines previously occurring over a larger portion of the savanna habitat than is currently the case. Short-grass savanna with shrubs is a complex mosaic of species assemblages, each reflecting micro-topography, soil hydrology, soil acidity & nutrient availability, fire regime and seed source (Photograph 23). In this locality, much of the short-grass savanna is open grassland. *Cameraria latifolia, Chrysobalanus icaco, Curatella americana,*



Gliricidia sepium and *Quercus oleoides* occur at low density throughout much of the ecosystem, often as dwarfed specimens regenerating from

Photograph 23: Short grass savanna with karst hills behind

past fires. Lower areas frequently support stands of Acoelorraphe wrightii, or Eleocharis sp.

Eleocharis marsh (UNESCO code 65)

Previously unmapped within the project area, this ecosystem occurs predominantly in waterlogged or flooded hollows in the short-grass savanna. Generally, the extent of each patch is too small to be mapped at national scale (as was the case for the Belize Ecosystems Map). *Eleocharis* reeds form an almost mono-specific community, with only very low-density occurrence of other herbaceous species. Whilst these reed marshes are afforded their own categorization under the UNESCO classification species assemblage within the short-grass savanna ecosystem.



Photograph 24: Eleocharis marsh

Marine salt marsh rich in succulents (UNESCO code 66)

This ecosystem occurs in some areas between the dwarf mangrove scrub and the vegetation on slightly drier ground. Around Southern Lagoon, it tends to be dominated by stunted *Rhizophora mangle*, but has a significant ground cover of grasses and sedges and a variety of low succulent plants. It is interspersed with rather stunted *Conocarpus erecta*. Extent is significantly less than previously mapped by Meerman (2004), as much of that area is in fact dwarf mangrove scrub.

Tropical coastal vegetation on recent sediments (UNESCO code 69)



Photograph 25: Coastal Vegetation

This highly threatened ecosystem formerly occurred along several kilometers of coastal shoreline south of Bar Mouth, immediately behind the turtle-nesting beach (Photograph 25). Herbaceous beach vegetation is a highly threatened component of this ecosystem with less than 15% of the national target area for protection being met. It occurs on the seaward side of much of the coconut areas on Manatee Bar, this ecosystem is regenerating – but is negatively impacted by large amounts of sea-borne garbage. This habitat is essential for the continued nesting of the critically endangered hawksbill turtle. Whilst visited only briefly during the survey (being outside the Wildlife Sanctuary itself), it is clear that it

has suffered extensive and significant anthropogenic impacts. Historically, much of this area had been converted to coconut plantation, albeit with some degree of regeneration of littoral forest species, and the clearance for the construction of permanent buildings further down the coast poses a significant threat to nesting success of marine turtles unless development, light-management and domesticated animal guidelines are put in place and strictly adhered to.

Tropical lowland tall herbaceous swamp (UNESCO code 71)

This ecosystem occurs in a narrow belt on the coast north of Bar Mouth. Course graminoids form a dense ground-cover to approx 0.7m in height, with a relatively dense shrub component dominated by *Acoelorraphe wrightii, Crescentia cujete* and *Concocarpus erectus*.

6.3 Flora of the Southern Lagoon Area

Using data collected during fieldwork, and from other reports on plant species in the area (Lyon, 1994; Meerman, 1998), 246 plant species have been identified within the Southern Lagoon area (Table 11) Three species are considered to be of global concern, two of these being commercial timber species (cedar and mahogany) (Table 10)



Photograph 26: The insectivorous Sundew of the seasonally inundated short grass savanna

Table 10: Plant Species of National and International Concern of the Southern Lagoon area							
	Gaussia Palm	Gaussia maya					
Vulnerable	Spanish cedar	Cedrela odorata					
	Mahogany	Swietenia macrophylla					
Near Threatened	Palmita	Zamia polymorpha					

Family	Species	Common name	2006	1998	1994	IUCN
Acanthaceae	Aphelandra scabra			х	х	
Adiantaceae	Acrostichum aureum	Mangrove fern		Х	Х	
	Adiantum tenerum	Maidenhair fern	x			
Amaranthaceae	Alternanthera flavescens			x	Х	
Amaryllidaceae	Hymenocallis littoralis	Spider lily	x	X	Х	
Anacardiaceae	Anacardium occidentale	Cashew		X	х	
	Astronium graveolens	Jobillo, Glassy wood		Х	Х	
	Mangifera indica	Mango		Х	Х	
	Metopium brownei	Black Poisonwood, Chechem	Х	Х	Х	
	Spondias mombin	Hogplum			Х	
	Spondias radlkoferi	Hogplum	x	X		
Annonaceae	Malmea depressa	Elemui			х	
	Xylopia frutescens	Polewood	Х	х	Х	
Apocynaceae	Aspidosperma megalocarpon	Mylady		x	X	
• •	Cameraria latifolia	White poisonwood	х	Х	Х	
	Plumeria rubra			Х		
	Stemmadenia donnell-smithii	Cojeton	Х		Х	
	Tabernaemontana alba	Dog balls	Х			
	Tabernaemontana arborea		Х			
	Thevetia ahouai	Dog balls, Cojon de mico	Х			

1994: Lyons – species list for Gales Point Natural Resource Project

Family	Species	Common name	2006	1998	1994	IUCN
Araceae	Anthurium sp.	Birds' nest 'fern'	х			
	Anthurium schlechtendalii	Pheasant's tail	Х			
	Montrichardia arborescens ?	Upright riparian aroid	Х			
	Philodendron tripartitum	Three-lobed philodendron	Х			
	Syngonium sp.		х			
Araliaceae	Dendropanax arboreus	Mano de lion, White Chaca	х			
Arecaceae	Acoelorraphe wrightii	Tasiste, pimenta	х	x	Х	
	Acrocomia aculeata	Supa palm, coco-yol		х		
	Attalea cohune	Cohune	Х	х	Х	
	Bactris major	Pokenoboy - black fruit	Х			
	Bactris mexicana	Pokenoboy -red fruit	Х			
	Chamaedorea neurochlamys	Monkey-tail	Х			
	Cocos nucifera	Coconut	Х		Х	
	Cryosophila stauracantha	Escoba palm, Give-and-take	Х	Х	Х	
	Desmoncus orthacanthos	Basket tie tie, stay-a-while	х	х	Х	
	Gaussia maya	Palmasito, Gaussia palm	Х			
	Manicaria saccifera	Confra			х	
	Reinhardtia gracilis	Jon-chib, fish-tail		Х		
	Roystonea regia	Royal palm, Cabbage palm	Х			
	Sabal mauritiiformis	Bay-leaf, Botan	Х	Х	Х	
	Schippia concolor	Mountain palmeto, Mis		Х		
	Thrinax radiata	Chit	Х		Х	
Aristolochiaceae	Aristolochia sp.	Contribo	Х			
Asteraceae	Ageratum littorale			x	x	
Actoraceae	Neurolaena lobata	Jackass bitters	Х	~	χ	
	Wedelia sp.		~		х	
D						
Begoniaceae	Begonia sericoneura	Begonia	Х			
Bignoniaceae	Amphitecna sp.				х	
	Anemopaegma chrysoleucum			Х	Х	
	Crescentia cujete	Calabash	Х	Х	Х	
	Tabebuia rosea	Mayflower	Х	X	Х	
Bixaceae	Cochlospermum vitifolium	Wild cotton, (yellow) cotton flower		х	х	
Bombacaceae	Bernoullia flammea	Mapola / Santo Domingo	х			
	Ceiba pentandra	Ceiba / cotton tree	X	х	х	
	Ochroma pyramidale	Balsa		х	Х	
	Pachira aquatica	Provision bark, Santo domingo	Х		X	
	Quararibea funebris	Coco mama	X			
Boradinaceao	Cordia alliadara	Salmwood Samwood	v			
Boraginaceae	Cordia alliodora Tournefortia gnaphaloides	Salmwood, Samwood	X X		х	

Family	Species	Common name	2006	1998	1994	IUCN
Brassicaceae	Cakile lanceolata			х	х	
Bromeliaceae	Aechmea bracteata	Bromeliad (red-flowering)	х			
	Aechmea magdalenae		х	Х		
	Bromelia plumieri		х			
	Tillandsia bulbosa		Х			
	Tillandsia spp.	Air-plants	Х			
Burseraceae	Bursera simaruba	Gumbo limbo	Х	Х	Х	
	Protium copal	Copal	х	х	х	
Cactaceae	Selenicereus testudo	Devil's gut cactus	X			
Cannaceae	Canna indica	Canna	x			
Cocupringogoo			×	v		
Casuarinaceae	Casuarina equisetifolia	Casuarina	X	X	X	
Cecropiaceae	Cecropia obtusfolia	Trumpet	Х			
	Cecropia peltata	Trumpet, Warumo	X	x	Х	
Chrysobalanaceae	Chrysobalanus icaco	Cocoplum	x	x	x	
	Hirtella americana (?)	Pigeon plum		X	X	
	Licania platypus	Monkey apple	x			
Clethraceae	Clehtra occidentalis			x		
Clusiaceae	Calophyllum brasiliense	Santa maria	Х	Х	х	
	Clusia sp.		Х			
Clusiaceae	Symphonia globulifera	Waika chew-stick	Х	Х	Х	
	Vismia camparaguey	Wild annato	Х	Х	Х	
	Vismia macrophylla	Ringworm tree	X			
Combretaceae	Bucida buceras	Bullet Tree, Pucte	x		x	
	Conocarpus erecta	Buttonwood	Х	х	х	
	Laguncularia racemosa	White Mangrove	Х	Х	х	
	Terminalia amazonia	Nargusta	х	х	х	
Commelinaceae	Tradescantia spathacea	Moses-in-a-basket	x			
Convolvulaceae	Ipomoea alba		Х	Х	х	
	Jaquemontia havanensis			x	Х	
Costaceae	Costus pulverulentus	Costus	x			
Cyperaceae	Cladium jamaicense	Sawgrass	x			
	Cyperus planifolius	<u> </u>			х	
	Eleocharis sp.	Freshwater reed	Х		l	1

Family	Species	Common name	2006	1998	1994	IUCN
Cyperaceae (cont.)	Fimbristylis cymosa			х	х	
	Fimbristylis spadicea			х	Х	
	Rhynchospora cephalotes	Armadillo grass	Х			
	Scleria bracteata	Cutting grass	Х			
Dennstaedtiaceae	Pteridium caudatum	Pteridium, Bracken	Х			
Dilleniaceae	Curatella americana	Yaha, Sandpaper tree	х	х	Х	
	Davilla kunthii	Chaparro		х	х	
	Davilla sp.		х			
	Tetracera volubilis	Lavaplatos		х		
Dioscoreaceae	Dioscorea sp.	Chiny yam	Х			
	Dioscorea hondurensis				Х	
Dracaenaceae	Dracaena americana	Candlewood, Dracaena		Х	Х	
Droseraceae	Drosera capillaris	Red sundew	Х			
Euphorbiaceae	Alchornea latifolia	Teem che		Х		
	Plukenetia penninervia	Liana		Х		
Fabaceae						
Caesalpinioideae	Bauhinia herrerae	Pata de Vaca, Bauhinia vine	X			
	Bauhinia jenningii	Cow tongue	X			
	Caesalpinia gaumeri	Wareewood	X			
	Cassia grandis	Bukut	X			
	Dialium guianense	Ironwood	X		X	
	Schizolobium parahyba	Quamwood	X	X	Х	
	Senna papilliosa		~	X		
Mimooidoo	Senna spectabilis	Pisabed	X			
Mimosidae	Acacia collinsii	Subin	X		v	
	Acacia cookii		x		X	
	Acacia dolichostachya	Wild tamarind	~		x	
	Acacia glomerosa (?)	Subin-like Mimosoid	x		^	
	Balizia leucocalyx	Wild tamarind	X			
	Cojoba arborea	Barba jalote	X		x	
	Inga affinis	Bri-bri	^	x	X	
	Inga pavoniana	Toma toma	x	^	^	
	Inga pinetorum	Tama-tama	X			
	Lysiloma latisiliquum	Salam Dormilona, Sensitive weed	^	x	x	
	Mimosa hondurana		x	X	^	
	Mimosa watsonii Pithocollobium sp	Haulback	X	^		
	Pithocellobium sp. Pithecellobium winzerlingii	+	+ ^		x	

2006: Walker - fieldwork for this biodiversity assmessent
1998: Meerman – species list for White Ridge area, BERDS
1994: Lyons – species list for Gales Point Natural Resource Project
Nomenclature based on Balick et. al., 2000

Family	Species	Common name	2006	1998	1994	IUCN
Fabaceae (cont.)						
Mimosidae (cont.)	Sphinga platyloba	red fowl	Х			
	Zygia cognata	Turtle-bone		Х	Х	
	Zygia conzattii	Turtle bone		Х	Х	
Papilionoideae	Acosmium panamense	Billy webb			х	
	Andira inermis	Bastard cabbage bark, carbon			Х	
	Dalbergia stevensonii	Rosewood	Х			
	Gliricidia sepium	Madre de Cacao	Х		Х	
	Lonchocarpus castilloi	Cabbage Bark, machich	Х			
	Lonchocarpus guatemalensis	Dogwood, Turtle-bone		X	X	
	Lonchocarpus hondurensis	Turtle-bone, Swamp dogwood			Х	
	Mucuna sp.	Deer eye, horse eye	X			
	Piscidia piscipula	Jabin, dogwood	Х			
	Pterocarpus officinalis	Kaway	X	X	X	
	Pterocarpus rohrii	Mountain kaway	X			
	Swartzia cubensis	Lleurosangre	Х			
-	Vigna luteola			X	X	
Fagaceae	Quercus insignis			X	X	
	Quercus elliptica		X	X	X	
	Quercus oleoides	Oak, Live oak	Х	X	X	
Flacourtiaceae	Caseria arborea				х	
	Xylosma flexuosa				Х	
	Zuelania guidonia	Water Wood, Tamai, John Crow Wood			x	
Gleicheniaceae	Dicranopteris pectinata	Tiger fern		x		
Heliconiaceae	Heliconia aurantiaca			x		
	Heliconia latispatha	Platanillo,	х	X		
	Heliconia spissa					
	Heliconia vaginalis	Waha leaf, red	х			
Lamiaceae	Hyptis verticillata			x	x	
Lauraceae	Cassytha filiformis	Scorn de earth, jaundice tie-tie	Х			
	Siparuna thecaphora	Wild coffee	Х			
Malpighiaceae	Bunchosia sp.				x	
	Byrsonima crassifolia	Sacpa, Nancen	х	x	X	
	Malpighia glabra	Wild craboo	Λ	X	x	
Malvaceae	Hampea trilobata	Majua, salt water moho	Х			
	Hibiscus pernambucensis			Х	х	
	Malvaviscus arboreus	Turk's cap hibiscus	Х			
	Pavonia sp.				х	
	Sida acuta ork for this biodiversity assme			Х	Х	

Family	Species	Common name	2006	1998	1994	IUCN
Marantaceae	Calathea sp.	Waha leaf	Х			
Melastomaceae	Bellucia pentamera	Мауа			х	
	Miconia albicans	Pine ridge sirin		Х		
	Miconia argentea	White Maya	Х	х	х	
	Miconia hondurensis	Chigger nuts, blossom berry	Х			
	Miconia sp.	Miconia	Х			
	Mouriri exilis	Cacho venado embra		Х	х	
	Mouriri myrtilloides	Granadillo		Х	Х	
Meliaceae	Cedrela odorata	Spanish cedar			Х	VU
	Guarea glabra	Cramante			Х	
	Swietenia macrophylla	Mahogany	Х	Х	Х	VU
	Trichilia havanensis	Bastard lime			Х	
	Trichilia minutiflora	Wild ime			Х	
Moraceae	Brosimum alicastrum	Ramon, Breadnut	Х	Х	Х	
	Ficus sp.	Fig	Х			
	Trophis racemosa	Yaxox, Red breadnut, White ramon	х			
			Λ			
Myricaceae	Myrica cerifera	Tea bark, tea box	Х	х	х	
ingrioacouo			X	~	~	
Myristicaceae	Virola koschnyi	Banak			х	
		Barran				
Myrsinaceae	Ardisia sp.	Blossomberry	х			
Myrtaceae	Eugenia sp.	Eugenia	Х			
•						
Nyctaginaceae	Neea psychotroides			Х	х	
	Pisonia aculeata	Tiger claw	Х			
	Pimenta dioica	Allspice				
Nymphaeaceae	Nymphaea sp.	Water lily	Х			
Orchidaceae	Bletia purpurea	Pink terrestrial orchid	Х			
	Brassavola nodosa	orchid	Х			
	Catasetum integerrimum		Х			
	Encyclia cochleata		Х			
	Epidendrum nocturnum		Х			
	Epidendrum rigidum		Х			
	Myrmecophila tibicinis	cow-horn orchid	Х			
	Nidema boothii			х		
	Rhyncholaela digbyana	digbyana orchid	Х			

1994: Lyons – species list for Gales Point Natural Resource Project

Family	Species	Common name	2006	1998	1994	IUCN
Passifloraceae	Passiflora ambigua	Granadillo		х		
	Passiflora biflora	Granadillo		Х		
	Passiflora coriacea	Batwing	Х			
	Passiflora foetida	Passionflower	Х			
	Passiflora lancetillensis			х		
	Passiflora urbaniana		х	х		
	Passiflora xiikzodz	Narrow-leaved batwing		x		
Phytolaccaceae	Rivina humilis			x	x	
Pinaceae	Pinus caribaea	Caribbean pine	х	х	х	
Dinaraaaa	D'a an ann da ma	Operatoria	×			
Piperaceae	Piper amalago	Cordonzillo	X X	x	x	}
	Piper auritum	Cowfoot, Xmacolan	X	X	~	<u> </u>
	Piper hispidum Piper peltatum	Cordoncillo	X			
	Piper peitatum Piper schiedeanum	Santiago, Sweet cowfoot Cordoncillo	^			
	Andreastan				x	
Poaceae	Andropogon sp.		x		~	
	Bambusa vulgaris	Cultivated bamboo	^	x	x	
	Distichlis spicata	Salt marsh grass		^	x	
	Eragrastis ciliaris Guadua longifolia	Dinarian hambaa	x		^	
	Paspalum sp.	Riparian bamboo	^		х	
	Spartina spartinae	Swordgrass		x	x	
	Sporobolus virginicus	Sworugrass		X	X	
Podocarpaceae	Podocarpus guatemalensis	Mountain cypress		x	~	
Polygonaceae	Coccoloba barbadensis	Wild grape	х	х	х	
	Coccoloba belizensis	Bob	Х			
	Coccoloba sp.		Х			
	Coccoloba uvifera	Sea-grape	X		x	
Polypodiaceae	Polpodium sp.	Fern	x			
Dertulaceses	Destada en alterra en a			x	×	
Portulacaceae	Protulaca oleracea			~	X	
Proteaceae	Roupala montana			Х		
Rhamnaceae	Gouania sp.		x			
Rhizophoraceae	Rhizophora mangle	Red Mangrove	x	x	x	
Rubiaceae	Alibertia edulis	Wild guava	x	x	x	
	Allseis yucatanensis	Cacao-che, Wild mamey		X	X	
	Amaioua corymbosa	Wild coffee	x			1
	Erithalis fruticosa			x	x	
	lwork for this biodiversity assm species list for White Ridge are			1	1	

Rubiaceae (cont.)	Species Ernodea littoralis Guettarda combsii Guettarda elliptica Hamelia patens Lindenia rivalis Psychotria elata Psychotria poeppigiana Spermacoce assurgens Zanthoxylum kellermanii Zanthoxylum riedelianum Zanthoxylum sp.	Glassy wood, tastab Polly red head, Ixcanan Hot lips Prickly yellow		X X X X X X X X	X X X X	
	Guettarda elliptica Hamelia patens Lindenia rivalis Psychotria elata Psychotria poeppigiana Spermacoce assurgens Zanthoxylum kellermanii Zanthoxylum riedelianum	Polly red head, Ixcanan Hot lips		X X X X X	х	
	Hamelia patens Lindenia rivalis Psychotria elata Psychotria poeppigiana Spermacoce assurgens Zanthoxylum kellermanii Zanthoxylum riedelianum	Hot lips	X	X X X X		
	Lindenia rivalis Psychotria elata Psychotria poeppigiana Spermacoce assurgens Zanthoxylum kellermanii Zanthoxylum riedelianum	Hot lips	X	X X X	X	
	Psychotria elata Psychotria poeppigiana Spermacoce assurgens Zanthoxylum kellermanii Zanthoxylum riedelianum		X	X X		
	Psychotria poeppigiana Spermacoce assurgens Zanthoxylum kellermanii Zanthoxylum riedelianum		X	х		
	Spermacoce assurgens Zanthoxylum kellermanii Zanthoxylum riedelianum		X			
	Zanthoxylum kellermanii Zanthoxylum riedelianum	Prickly yellow		X		
	Zanthoxylum riedelianum	Prickly yellow				
Continutanona	Zanthoxylum riedelianum				x	
Continuing				х		
Comin do o o o		Prickly yellow	Х			
	Oumania kalizanaia	Oranda hattu nala sarkan	x	x		
Sapindaceae	Cupania belizensis	Grande betty, palo carbon	X	^		
	Sapindus saponaria	Soap berry	^			
Sapotaceae	Chrysophyllum mexicanum	Chiceh	х			
	Manilkara chicle	Sapodilla macho		х	х	
	Manilkara staminodella	Chiquibul sapote	Х			
	Manilkara zapota	Sapote	Х			
	Pouteria campechiana	Mammee cerillo	Х	Х	Х	
	Pouteria sapota	Mamey apple	Х			
	Pouteria sp.		Х			
	Sideroxylon americanum			Х	Х	
Selaginellaceae	Selaginella sp.	Selaginella	x			
Simaroubaceae	Simarouba glauca	Negrito	x	x	х	
0						
Smilacaceae	Smilax sp	Chinee yam, Chinee root	X			
Solanaceae	Solanum sp.		х			
	Solanum diphyllum	Bocano		х	Х	
Sterculiaceae	0	Davidari aliyoo	×	x	х	
Stercullaceae	Guazuma ulmifolia Helicteres guazumifolia	Bay cedar, pixoy	X X	^	^	
	Helicleres guazurniolia		^			
Surianaceae	Suriana maritima			Х	Х	
Theophrastaceae	Jaquinia macrocarpa	Xcansic, Jaquinia	x			
Tiliaceae	Luehea seemannii (?)	Mapola	X			
	Luehea speciosa		X			
	Trichospermum grewiifolium	Balsa wood, Moho		X	Х	
Turneraceae	Erblichia odorata			Х	Х	
2006: Walker fieldwa	ork for this biodiversity assme	 assent				

Family	Species	Common name	2006	1998	1994	IUCN
Ulmaceae	Ampelocera hottlei	Bullhoof		Х		
Verbenaceae	Aegiphila monstrosa			x	x	
	Avicennia germinans	Black Mangrove	x	X	X	
	Lantana involucrate			х	х	
	Vitex gaumeri	Yaxnik	Х			
Vitaceae	Vitis tiliifolia	Water vine		x	x	
Vochysiaceae	Vochysia hondurensis	Yemeri, San Juan	x	x	x	
Zamiaceae	Zamia polymorpha	Palmita	x	x		NT
Zingiberaceae	Renealmia sp.	Wild ginger sp.	x			
1998: Meerman –	Renealmia sp. dwork for this biodiversity ass species list for White Ridge a ccies list for Gales Point Natu	smessent irea, BERDS	X			

Nomenclature based on Balick et. al., 2000

6.4 Fauna of the Southern Lagoon area

6.4.1 Mammals of the Southern Lagoon area

Mammals were recorded opportunistically throughout the survey period, during both diurnal and nocturnal transects, from sightings, tracks, calls, from local reports (confirmed and unconfirmed), and from previous survey work, both in the Southern Lagoon area and in adjacent areas (Greenlee, 1994; BERDS, 2006; Walker and Walker, 2005).

A total of twenty-five confirmed mammal species were recorded within the Southern Lagoon area (Table 13), with a species composition representative of the tropical broadleaf forests, savanna and coastal lagoon ecosystems of Belize.

- Four of these species were observed directly during the survey (Antillean manatee, nine banded armadillo, northern raccoon and grey fox)
- Four species were recorded during the survey from their tracks or calls (Common/Virginia opossum, paca, Baird's tapir, Yucatan black howler)
- Seventeen species were confirmed as present from previous survey work (Greenlee, 1994; BERDS, 2006)

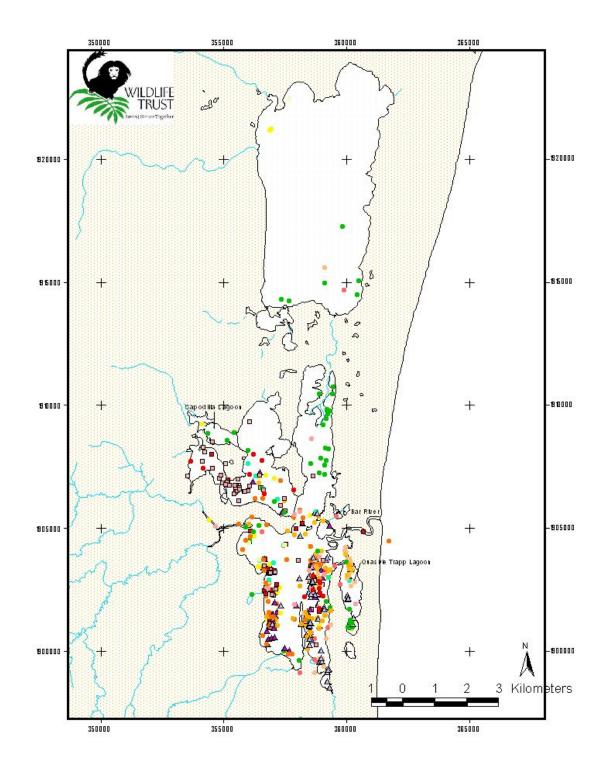
A further twelve species potentially occur within the area, based on information gathered from local reports, and Greenlee (1994). Three of these are also confirmed for the adjacent Peccary Hills area, but require verification for the Southern Lagoon area. Two further species are reported as present by local residents of Gales Point, but these reports also need confirmation.

Of the twenty-five confirmed species, five (20%) are considered to be species of international concern (Table 12), with two species, the Yucatan howler monkey and Baird's tapir, listed as Endangered (IUCN, 2006). One species is considered Vulnerable (the Antillean manatee), whilst one is classified as Near Threatened' (jaguar). One species, the Neotropical river otter, is listed as Data Deficient (IUCN, 2006) - potentially at risk, but for which there is insufficient data on abundance and/or distribution to allow an assessment of viability.

Three of the non-Red List species (jaguarundi, ocelot and margay) are listed in Appendix I of the Convention of International Trade in Endangered Species, with strict regulation of international trade, in recognition of their threatened populations. These three species are also highlighted in the provisional national list of critical species (Meerman, 2005).

There are three Yucatan endemics recorded within the area - the Yucatan and Deppe's squirrels, and the Yucatan black howler monkey, with ranges restricted to Mexico, Belize and Northern Guatemala. It is possible that further work on small mammals such as rodents and bats may show the presence of other regional endemics. The sub-species of Central American spider monkey (*Ateles geoffroyi yucatanensis*) is also restricted to this region, and is considered Vulnerable at sub-species level (IUCN, 2006).

Belize is particularly important for maintenance of viable populations of the Antillean manatee, having the largest population its range (Quintana-Rizzo and Reynolds, in review). The Antillean manatee is considered threatened throughout its range, and is listed as Vulnerable under the IUCN categories (IUCN 2006). Based on aerial survey counts and other surveys, Belize reportedly has the largest population of this subspecies within the Wider Caribbean (Auil 1998; Quintana-Rizzo & Reynolds in review), with an estimated population of about 1000 individuals (Auil, pers. com.). Within Belize, six sites have been identified as priorities for manatee conservation Belize, based on high probability of animal presence and favourable habitat. Southern Lagoon has been highlighted as one of six areas that has been



Map 22: Distribution of tracked Antillean Manatees in Southern Lagoon, 2003 - 2007 Each color represents one animal. Triangular points represent dame F02 (dark purple) and its calf F03 (light purple); square points represent dame F29 (red) and its calves F28 and F57 (shades of pink).

found to be consistently important to manatees (Auil, 1998; O'Shea and Salisbury 1991), with the availability of freshwater, seagrass and sheltered areas, with a resident population estimated at approximately 150 individuals (Auil, pers. com.). Comprehensive long term monitoring of the manatee populations within the lagoon system is being conducted by Wildlife Trust (Map 22), with a long-term research project which began in 1996 (the longest standing Antillean manatee research site in the Western Caribbean.)

In order to be able to manage the Southern Lagoon as an effective conservation area for manatees, it is important to collect information on how manatees use the lagoon system. Wildlife Trust has been recording data on 23 manatees tagged and tracked within the Southern Lagoon area, from January 21, 2003 to May 3, 2007. This includes 11 mother-calf pairs, and the location is considered to be preferred for calf rearing due to its availability of freshwater and vegetation, relatively low anthropogenic impacts (including pollution and boat traffic) and its protection from storms. Animals tracked show high site fidelity to Southern Lagoon and to a lesser extent, Northern Lagoon, although they are also known to travel less than 15km southward to Mullins River, probably to access the more abundant seagrass there.

The majority of sightings and tracking recordings within Southern Lagoon are made in the southeast portion, where the "Manatee Hole" is located. This depression in the lagoon floor is over 10m deep, with increasing salinity and temperature (to over 33°C) with increasing depth. Up to 20 animals have been seen aggregating in this resource site at any one time, usually when the water temperature drops below 26°C.

Tracking of mothers and calves has led to a better understanding of the behaviour of these mammals. The first mother / calf pair, F02 and calf F03 (triangles in Map 22), were captured and tagged in 1997, and tracked until 2004. During that time, they were most frequently recorded in the southeast area of the lagoon system. The calf, F03, remained with her mother for two years, until becoming fully weaned and independent. Even following weaning, however, the calf demonstrated similar habitat use as the mother, and continued to utilize the southeast portion of the lagoon.

This is in contrast to the movements observed between the second reproductive female, F29 and her calves (F28 and F57). F29 has been recorded utilizing primarily the southern portion of the lagoon, particularly the southwest region. Whilst her first calf, F28, was recorded moving with her in this area during his first two years, following weaning he displayed very different site specific preference, becoming a resident of the northwestern part of the lagoon. His sister, F57 (tagged in 2006), also seems to have adopted a similar residency pattern.

Long-distance travel has also been recorded, the first documentation of trans-boundary movement of a free-ranging Antillean manatee occurring in April 2006. Satellite data has indicated that four male manatees tagged in Mexico have traveled to Belize – two directly to the Southern Lagoon (~200km south from where they were tagged), one to Placencia, and one to the Belize City area. One of the largest males tagged in the Southern Lagoon has shown a similar pattern, traveling north of Belize City, then onward to Mexico, staying there for one month before returning to Belize waters. It is suspected that this may continue to be a common occurrence as manatee populations respond to changes in habitats and react to influences due to anthropomorphic threats.

Table 12: Mammal Spec	ies of Natio	nal and Internati	ional Concern of the So	uthern		
Lagoon area*						
Endangered	Yucatan Bla Monkey	ack Howler	Alouatta pigra			
	Baird's Tap	ir	Tapirus bairdii			
Vulnerable	Water Opos	ssum	Chironectes minimus			
	Central Am Opossum	erican Wooly	Caluromys derbianus			
	Antillean Ma	anatee	Trichechus manatus manatus			
Near Threatened	Jaguar		Panthera onca			
	Puma		Puma concolor			
Provisional Status in Beliz	e (Meerman,	2005)		Criteria		
Vulnerable	Central Am Monkey	erican Spider	Ateles geoffroyi	4		
	Neotropical	River Otter	Lontra longicaudis	5		
	Ocelot		Leopardus pardalis	1,4,5		
	Margay		Leopardus weidii	1,4,5		
Least Concern	Jaguarundi		Herpailurus yaguarondi	5		
IUCN Categories EN Endangered VU Vulnerable		species listing (Me 1 Hunted - Fished	r restricted number of nesting lo			
NT Near Threatened DD Data Deficient		 4 Charismatic species drawing national and international attention 5 Persecuted as a perceived pest 6 Requires a large range 				
* Including Runaway Creek		7 Genetically different	ent from South American count	erpart		

The majority of the terrestrial mammal species were recorded within the karstic broadleaf forest area.

Three species of Didelphidae have been listed as confirmed for the Southern Lagoon area. Tracks of either the Virginia opossum (*D. virginiana*) or common opossum (*D. marsupialis*) (or both) were observed in the broadleaf forest and short grass savanna areas, and previous work in the area (Greenlee, 1994) confirmed the presence of both species, as well as the gray four-eyed opossum (*Philander opossum*). The Near Threatened water opossum (*Chironectes minimus*) and the Central American woolly opossum (*Caluromys derbianus*), listed as Vulnerable (IUCN, 2006) have both been reported locally, though there is no confirmed sighting of this species to date within the area.

The smaller Mexican and Robinson's mouse opossums (*Marmosa mexicana* and *M. robinsoni*) are reported to potentially occur within the area (Greenlee, 1994), though their presence will probably not be confirmed until specific research techniques target the smaller non-volant mammals.

Two species of Edentata were recorded - the northern tamandua (*Tamandua mexicana*) during community consultations, and the nine-banded armadillo (*Dasypus novemcinctus*) confirmed through observation during fieldwork. *T. mexicana* is considered to be relatively common in the broadleaf forest areas, whilst *D. novemcinctus* is known to use both the forested areas and the more open savanna (Gales Point community consultations, 2006). The armadillo was highlighted as a favoured game species, with populations being heavily impacted by hunting pressure in the savanna areas, people from Gales Point hunting as far north as Freshwater and Tum Tum Creek (Gales Point community, pers. com.; Gracie Rock community, pers. com.). Both these species were also confirmed by past fieldwork (Greenlee, 1994).

Two species of primates are present in Belize, the Central American spider monkey (*Ateles geoffroyi*) and the Yucatan black howler (*Alouatta pigra*), and both were reported as present within the karst areas north west of Sapodilla and Western lagoons (community consultations, 2006), and the White Ridge area to the south (BERDS, 2006). The Yucatan howler monkey is restricted to the broadleaf forest, and shows a further preference for the forested river-edge vegetation within the Southern Lagoon area. The spider monkey, also found only within the broadleaf forest, was reported as being present throughout the more northern karst area.

Local reports indicate that both species experienced reduced populations during the yellow fever epidemic of 1956/57, and from the effects of Hurricane Hattie in 1961, but have recovered to some extent since then. During the fieldwork, the presence of the Yucatan black howler was established through its distinctive call, though the spider monkey was never confirmed visually during the survey, but was confirmed from previous reports (Augusta and Andrewin, 1993; Greenlee, 1994), from local consultations, and through fieldwork in the adjacent Peccary Hills area (Walker and Walker, 2005).

Ateles geoffroyi appears to be particularly vulnerable to human disturbance in Belize, requiring a large area of relatively undisturbed forest in order for viable populations to occur. This species is established within the karst hills of the Peccary Hills area, spreading into northern Manatee Forest Reserve and Runaway Creek (private reserve), and through the broadleaf forest areas of the Southern Lagoon watershed. Local reports suggest that there are small groups located along the banks of Cornhouse Creek, Manatee River and the lower reaches of Soldier Creek, as well as on the Ben Lomond karst outcrops.

Historically, large numbers of spider monkeys were known to have congregated north of the Manatee River, but currently numbers in the area are known to be much lower, with small, scattered groups, suggesting that populations are not yet fully recovered. Following recognition of increasing habitat fragmentation and loss, the regional subspecies (*A. g. yuctanensis*) has recently been upgraded to Vulnerable (IUCN, 2006), as the population is projected to decline by 35% over the next 30 years. This fragmentation is also affecting populations at the local level, especially with the increased scope and severity of fire on the savannas, reducing the vegetation to a low scrub with vast expanses of short grass, breaking any forest corridors that previously allowed these monkeys to move between the broadleaf forest of the isolated karst areas.

The Yucatan black howler monkey is a regional endemic, being found only in a relatively small area of Belize, Mexico and Guatemala. As with *Ateles geoffroyi*, the increasing rate of forest fragmentation, and the continued conversion of forest to agriculture, especially along the river and creek sides, is placing this species at increased risk of local extinction. Within the project area, howlers are reported to be present within most broadleaf forest fragments – both associated with karst outcrops, and with riverine vegetation. On balance, local consultations suggest that whilst both species of primate are found north of the Manatee River, only howler monkeys are considered to be in good numbers south of the river, with few reports of spider monkeys.

Whilst forest connectivity is of major concern for arboreal species such as these, *Alouatta pigra* (unlike *Ateles geoffroyi*) have been reported swimming across rivers in Belize, and have been observed crossing savannas with scattered pine trees in the Manatee Forest Reserve area (Gales Point resident, pers. com.). The construction of the Coastal Road and subsequent roadside development for agriculture has impacted connectivity for these primate populations between the Southern Lagoon area and the remaining western portion of the Manatee Forest Reserve.

Two species of squirrel - Deppe's and the Yucatan squirrel (*Sciurus deppei* and *Sciurus yucatanensis*) - are reported to be present within the Southern Lagoon area (local consultations, 2006; Greenlee, 1994). Throughout Belize, Deppe's squirrel appears to show a preference for cohune dominated areas of the broadleaf forest, and can therefore be expected to be primarily within the karst areas and river bank vegetation. The Yucatan squirrel does, however, appear to be much more of a generalist, utilizing a wide range of ecosystems within the Southern Lagoon area, including agricultural and broadleaf forest.

Three species of larger rodent are known to occur in the area – the paca (*Agouti paca*), Central American agouti (*Dasyprocta punctata*), and the Mexican porcupine (*Coendou mexicanus*). Paca tracks were recorded during the survey, and agouti and Mexican porcupine were confirmed as present in the adjacent Peccary Hills area, and through consultations in Gales Point. The Mexican porcupine and Central American agouti are reported to be present in the broadleaf forest areas, though the latter is considered to be in reduced numbers, a reflection of the hunting pressure within the area. The presence of caches of cohune nuts confirmed local reports that paca inhabit the numerous cave systems, and community consultations suggest that they are enthusiastically hunted along the creek and river edges (Gales Point community, 2006).

There has been no long term research to date on the small rodent species present within the Southern Lagoon area, but Greenlee confirmed the presence of the roof rat (*Rattus rattus*), a human commensal, within the area, and included the hispid cotton rat (*Sigmodon hispidus*) as potentially present, but requiring confirmation.

Based on local reports, present and past survey work, seven species of non-Felidae carnivores are considered to be present or potentially present within the Southern Lagoon area. The gray fox (*Urocyon cinereoargenteus*) was recorded during the fieldwork, as was the northern raccoon (*Procyon lotor*), which was sighted in the White Ridge area. Reports suggest that both these species are abundant within the area. While-nosed coati (*Nasua narica*) were reported during local consultations and confirmed by past survey work (Greenlee, 1994). They were also highlighted as predators of hawksbill turtle nests within the coastal area, as was the striped hog-nosed skunk (*Conepatus semistriatus*) (K. Andrewin, pers. com.). The kinkajou (*Potos flavus*) is reported to be present within the broadleaf forest, and has been confirmed in the adjacent Peccary Hills area (Walker and Walker, 2005). The Neotropical river otter (*Lutra longicaudis*) was recorded during the 1994 survey work, and its presence in the freshwater creeks and river was also confirmed during the community consultations, though it it suggested that desities are low.

All five of the cat species present in Belize have the potential to inhabit the Southern Lagoon area, with Greenlee confirming the presence of ocelot (*Leopardus pardalis*), jaguarondi (*Herpailurus yagouaroundi*) and jaguar (*Panthera onca*). Puma (*Puma concolor*) has been confirmed from surveys in the adjacent White Ridge and Peccary Hills areas (BERDS, 2006; Walker and Walker, 2005), and based on the minimum area required for a viable population, is considered to be present in the Southern Lagoon area as well.

Baird's tapir (*Tapirus bairdii*) is the largest herbivore present on the coastal plain, and tends to be associated with the creeks, freshwater inundation areas and riverside, where it grazes on the herbaceous vegetation. Whilst shy and infrequently seen, its tracks were recorded during the fieldwork on the savannah and broadleaf forest areas in the Ben Lomond area, in the White Ridge area (BERDS, 2006), and community consultations suggest that this species is found throughout the area. It is listed as Endangered (IUCN, 2004), but is thought to be widespread and relatively common in Belize, where it is seldom hunted. The main threat to this species is the increasing rate of habitat fragmentation and conversion to agriculture. The protection of significant tracts of unfragmented riparian vegetation and other suitable habitats (such as those adjacent to Manatee River and the numerous creeks), is a priority for its continued survival.

Of the two peccary species recorded in Belize, only the collared peccary (*Tayassu tajacu*) occurs within the Southern Lagoon area. White-lipped peccary (*Dicotyles pecari*) are reported to have occurred throughout the area until extensive flooding (following Hurricane Greta, in 1978) combined with intensive hunting pressure, is thought to have caused the local extinction of this species throughout the coastal savanna surrounding both Northern and Southern Lagoons, and the broadleaf forest areas of Manatee Forest Reserve, south to Gales Point. Coupled with the increasing fragmentation of forest habitat, the construction of the coastal Road and the increased traffic, hunting and clearance associated with it, this species is unlikely to be able to recolonize the area without human intervention.

T. tajacu has been reported from both the broadleaf forest and short grass savanna areas. Local reports suggest that this species sometimes utilizes the caves of the karst slopes for shelter, though also that numbers are somewhat reduced. This is particularly so in the savanna areas, where it comes under pressure from hunters from Gales Point and La Democracia to the north, as well as hunting parties from Belize City, Belmopan and even San Ignacio, accessing the area from the Coastal Road during the dry season.

Two deer species are confirmed as present in the Southern Lagoon area. The larger of the two, the white-tailed deer (*Odocoileus virginianus*), is favoured by hunters, and comes under intense pressure during dry season. It prefers the savannah ecosystems, and is lured to newly burnt areas for the minerals in ash, and the new shoots, encouraging hunters to set fires throughout the coastal plain. The smaller red brockett (*Mazama americana*) was reported in the White Ridge area (BERDS, 2006), and is a forest species, rarely venturing into the open areas, so is confined to the broadleaf forest of the karst areas.

Areas of Concern:

- Fragmentation of broadleaf forest areas through land clearance for agriculture and tourism development
- Increasing clearance of vegetation along creeks and rivers, removing connectivity of forest corridor – of particular importance to spider monkeys and howler monkeys
- Continued high scope and severity of fires on the savanna, reducing forest connectivity between broadleaf forest of karst areas, affecting many mammal species – especially Central American spider monkeys
- Increasing impact on water quality from agro-chemicals, potential oil spills, and increased sediment load affecting seagrass and reducing fish populations and impacting the Antillean manatee and Neotropical river otter
- High hunting pressure from both Gales Point and other communities, reducing viability of prey species
- Increased boat traffic in Southern Lagoon, Bar River and Main Creek, increasing probability of manatee strikes
- Threat of manatee drowning in seine nets especially those placed across creeks and rivers with active manatee travel
- Unregulated tourism disturbing wildlife particularly the Antillean manatee

Common Name	Scientific Name	Walkers 2006	1998	1994	2005 Peccary Hills	Local reports	IUCN Status	CITES Status
Didelphimorphia								
Didelphidae								
Common Opossum	Didelphis marsupialis	— т		х	х	х		
Virginia Opossum	Didelphis virginiana	1		х	х	х		
Grey Four-eyed Opossum	Philander opossum			х	х	х		
Water Opossum	Chironectes minimus			?	х	х	NT	
CA Wooly Opossum	Caluromys derbianus			?			VU	
Robinson's Mouse Opossum	Marmosa robinsoni			?				
Mexican Mouse Opossum	Marmosa meicana			?				
Edentata								
Myrmecophagidae								
Northern Tamandua	Tamandua mexicana			x	х	х		
Dasypodidae								
Nine-banded Armadillo	Dasypus novemcinctus	х		x	х	х		
Insectivora								
Soricidae								
Least Shrew	Cryptotis parvis			?				
Primates								
Cebidae								
Yucatan Black Howler	Alouatta pigra	Н	х	х	х	х	EN	Ι
Central American Spider Monkey	Ateles geoffroyi		х	x	х	х		
Lagomorpha								
Leporidae								
Brazilian Rabbit	Sylvilagus braziliensis			x				
Rodentia								
Sciuridae								
Yucatan Squirrel	Sciurus yucatanenis			х	х	х		
Deppe's Squirrel	Sciurus deppei			х	х	х		
Muridae								
Roof rat	Rattus rattus			x	х			
Hispid Cotton Rat	Sigmodon hispidus			?				
Erethizontidae								
Mexican Porcupine	Coendou mexicanus			?	x	х		
Dasyproctidae								
Central American Agouti	Dasyprocta punctata		х		х	х		İ
Agoutidae	•							
Paca	Agouti paca	Т	х	x	х	х		
2005: Peccary Hills: Biodiversit 998: Data from BERDS, 2006; 994: Data from Greenlee, 199 Heard; T Tracks UCN Status: CR Critically Endang	Meerman survey of White		m area					

Common Name	Scientific Name	Walkers 2006	1998	1994	2005 Peccary Hills	Local reports	IUCN Status	CITES Status
Carnivora								
Canidae								
Grey Fox	Urocyon cinereoargenteus	х		х	х	х		
Procyonidae								
Northern Racoon	Procyon lotor	х		х	х	х		
White-nosed Coati	Nasua narica			х	х	х		
Kinkajou	Potos flavus			?	x			
Mustelidae								
Striped Hog-nosed Skunk	Conepatus semistriatus					x		
Spotted Skunk	Spilogale putorius					x		
Neotropical River Otter	Lutra longicaudis			х	х	x	DD	Ι
Тауга	Eira barbara			x		x		
Grison	Galictis vitattus			?				
Long-tailed weasel	Mustela frenata			?		x		
Felidae						~		
Ocelot	Leopardus pardalis			v	v	x		Ι
Margay	Leopardus viedii	_		x ?	х			I
Jaquarundi	Herpailurus yagouaroundi			-		X X		I
Puma	Puma concolor		х	x ?	x	x	NT	I
Jaguar	Panthera onca		^	· X	x	x	NT	I
oaguai				~	~	^		1
Perissodactyla								
Tapiridae								
Baird's tapir	Tapirus bairdii	Т	х	х	х	х	EN	Ι
Artiodactyla								
Tayassuidae								
Collard Peccary	Tayassu tajacu			x	х	x		
Cervidae								
White-tailed Deer	Odocoileus virginianus			х	х	х		
Red brocket Deer	Mazama americana		Х	х	х	х		
Sirenia								
Trichechidae								
Antillean manatee	Trichechus manatus	х	Х	х	х	х	VU	Ι
	ersity Assessment (Walker and 2006; Meerman survey of White			in 1008	1	1	<u> </u>	<u> </u>

H Heard; T Tracks

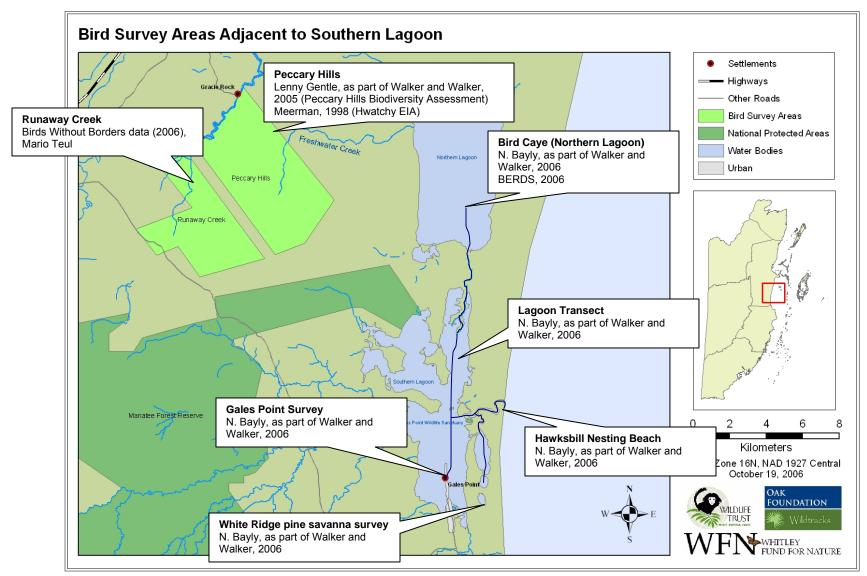
IUCN Status: CR Critically Endangered EN Endangered VU Vulnerable NT Near Threatened

6.4.2 Birds

A total of 315 species of birds have been listed for the Southern Lagoon watershed and adjacent area, 73% of these (230 species) are considered permanent residents (Table 15; Jones, 2003). Birds were surveyed using both lagoon and terrestrial transects and point surveys, with recordings of opportunistic sightings by all members of the fieldwork team, and input from community consultations (Map 23). Data was also analyzed from adjacent areas – particularly from Runaway Creek Nature Preserve to the north, where Birds without Borders (a project of the Zoological Society of Milwaukee), has been conducting a long-term survey of resident and migratory bird species, between 1999 and 2002. Using mist netting and banding both in the karst and savanna, this study has provided significant data on the bird species that use the area. With the similarities in ecosystem types and proximity of sites, there is expected to be complete overlap between the bird fauna with that of the western pine savanna and karst to the west of Southern Lagoon. Data has also been available from surveys within the Peccary Hills area immediately to the north (BERDS, 2006; Walker and Walker, 2005) (Map 23).

Five bird species (the yellow-headed parrot (*Amazona oratrix*), cerulean warbler (*Dendroica cerulean*), great curassow (*Crax rubra*), black catbird (*Melanoptila glabirostris*) and painted bunting (*Passerina ciris*)) have been highlighted for their status as species of international concern (Table 14; IUCN, 2006).

Table 14: Bird Species of	of National and	I Internation	nal Concern of the Southe	ern
Lagoon area*				
Endangered	Yellow-headed I	Parrot	Amazona oratrix	
Vulnerable	Cerulean Warble	er	Dendroica cerulea	
Near Threatened	Great Curassow	1	Crux rubra	
	Black Catbird		Melanoptila glabrirostris	
	Painted Bunting		Passerina ciris	
Provisional Status in Beliz	e (Meerman, 200)5)		Criteria
Vulnerable	Agami Heron		Agamia agami	2,3
	Yellow-lored Pa		Amazona xanthlora	5
	Great Blue Hero	n	Ardea herodias	1,5
	Muscovy Duck		Cairina moschata	1
	Black-bellied Wh	nistling-Duck	Dendrocygna autumnalis	1,5
	Snowy Egret		Egretta thula	2,5
	Tricolored Heror	า	Egretta tricolor	2,5
	White Ibis		Eudocimus albus	2
	Magnificent Frig	atebird	Fregata magnificens	2
	Jabiru		Jabiru mycteria	1,4,5,6,7
	Wood Stork		Mycteria Americana	1,2,5
	Yellow-crowned		Nyctanassa violacea	2
	Black-crowned	Night-Heron	Nycticorax nycticorax	2
	Brown Pelican		Pelecanus occidentalis	2,5
	Crested Guan		Penelope purpurascens	1
	Neotropic Corm	orant	Phalacrocorax brasilianus	1,2,5
	King Vulture		Sarcoramphus papa	3,4,6
IUCN Categories			inclusion in provisional nation ng (Meerman, 2005)	nal critical
-		1 Hunted - F	ished	
EN Endangered			eder or restricted number of nesti	ng
VU Vulnerable		locations		
NT Near Threatened DD Data Deficient			d ecological requirements ic species drawing national and in	tornational
		attention	ic species trawing national and in	lenialional
			d as a perceived pest	
* In a la d'a a Damana a C			a large range	
* Including Runaway Creek			y different from South American co	ounterpart



Map 23: Bird Survey Locations of the Southern Lagoon Area

Mapping: A. Lloyd; Wildtracks

A further species, the jabiru stork (*Jabiru mycteria*), has also been highlighted through its listing in CITES Appendix I. On the national level, a provisional list of 46 critical bird species has been generated (Meerman, 2005), of which twenty three (50%) have been recorded within the Southern Lagoon / Runaway Creek / Peccary Hills area.

The Southern Lagoon system, with its complex mosaic of creeks, lagoons and large expanses of red mangrove, provides a wilderness with a wide range of foraging habitats available to water birds (shallow water, shaded creeks, inundated mangrove flats and riverine edge) resulting in a rich and varied water bird population. The basin mangrove lining Bar River, and the isolated mangrove cayes, provide an excellent structure for nesting birds such as night herons and tiger herons, and refuge for kingfishers and green herons.

The black catbird (*Melanoptila gabrirostris*), listed as Near Threatened (IUCN, 2006), is a Yucatan endemic, restricted to the scrubby woodlands and mangrove of the Yucatan and north east Belize. Whilst the Southern Lagoon area is considered beyond the southern-most range of this species within Belize, this species has been recorded further south in Paynes Creek, Toledo, and both the numbers and the southward range are thought to be increasing (Jones, 2003), despite the rate of land use change for coastal development. This species, whilst not recorded during the survey, is considered likely to be present.

This focus on coastal development has also increased the risk to colony nesting birds, highlighted as national critical species. Many of these species use mangrove cayes, such as the two bird sanctuaries in Northern Lagoon, for colonial nesting, concentrating populations within a small area during nesting season. The increased clearance, human presence, and disturbance from boat activity has the potential to have a negative impact on these species unless mitigation measures are put in place.



Photograph 27: Boat-billed heron (Cochlearius cochlearius)

The bird caye of Northern Lagoon was one of five bird nesting cayes designated as crown reserves in 1977, under the Crown Lands Ordinance (1926), and has been included within the survey, at the request of the Gales Point community and Wildlife Trust. Its inclusion in this protected area category is a reflection of its value as a nesting colony site for magnificent frigatebirds (*Fregata magnificens*), great egrets (*Ardea alba*), boat billed herons (*Cochlearius cochlearius*), white ibis (*Eudocimus albus*), cattle egrets (*Bubulcus ibis*) and cormorants (*Phalacrocorax purpurascens*).

Whilst Southern Lagoon itself is important for many waterbirds, the surrounding savannas and broadleaf forests also provide a critical mosaic of habitat for other species.

One bird of the coastal pine savanna areas adjacent to Southern Lagoon is the yellow headed parrot (*Amazon oratrix*), classified

globally as Endangered following a rapid population decline of 90% throughout its range since the 1970's. An estimated 7,000 individuals remained in the region in 1994 (Birdlife, 2005 IUCN, 2006), and in the last ten years alone, the population is thought to have declined by a further 68%. Significant rates of decline are expected in the future, with increased habitat destruction for development, increased man-made fires over the pine savanna areas, and the theft of nestlings for the pet trade.

The sub-species *Amazona oratrix belizensis* is restricted to the pine savanna of Belize and northern Honduras, and has been recorded within the Runaway Creek area. Once common throughout the coastal savannas of Belize, the range of this species has contracted to small, fragmented pockets, primarily in north west Belize and the Paynes Creek area in the south. Local reports from Gales Point suggest that this species has always been scarce within the

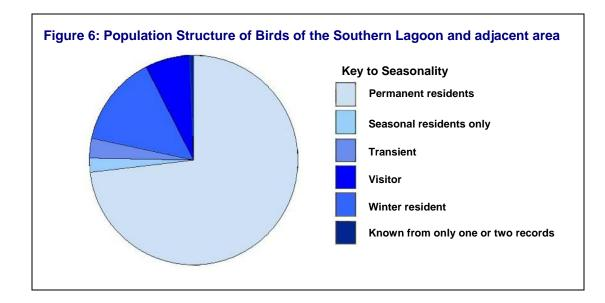
area, though there is general agreement that it is still present within the pine savanna areas south of Gales Point. The degradation of the pine savanna through increased frequency of fires may well have been the primary threat responsible for the decline of this species in the area in the past, removing the majority of large pine trees used by the parrots for nesting. Harvesting of nestlings as pets and for the local pet trade, has also been responsible for reductions in the population N. Auil, pers. com.). Without strategies in place to prevent further such impacts, there is nothing to prevent further decline of this species, and local extinction.

The threat of increasing frequency of fire in the savanna areas faces not only the yellowheaded parrots, but other savanna specialists too – such as the aplomado falcon, and forktailed flycatcher, black-throated bobwhite, and savanna sparrows – species that nest low down within the grass layer. Another bird that has been observed frequenting the savanna and is known to nest within the Southern Lagoon area is the jabiru stork, listed as a CITES Appendix I species, and considered to be genetically isolated from that of South America, resulting in a limited gene pool available for viability (Figueroa, 2005). However the jabiru relies on tall trees, generally located on or adjacent to savanna, to provide safe nesting sites – trees that are becoming increasingly scarce with past and present logging pressure, and the increased scope and severity of fire.

The broadleaf forests of the karst hills and river and creek banks provide an ecosystem that is important for many species. The great curassow (*Crax rubra*), highlighted as a high global priority in the Cracid Action Plan, 2000 – 2004 (Brooks and Strahl, 2000), has a wide regional distribution, stretching from Mexico southwards to Ecuador, though it is restricted to broadleaf forest areas. This species is found in the karst areas of the Southern Lagoon area. This species is becoming uncommon to rare through much of its range, and in parts, locally extinct (Birdlife, 2005). Throughout the Neotropics, great curassow are heavily persecuted as game species, and populations in Belize are no exception, coming under serious hunting pressure (Belize is highlighted within the Cracid Action Plan (Brooks et. al. 2000) as one of the few countries where hunting of this species is still legal). Within the broadleaf forests of the Southern Lagoon area, populations are considered to be seriously reduced, with heavy hunting pressure from Gales Point, and also from hunting parties originating from Dangriga, Belmopan, Belize City and even San Ignacio. Community consultations suggest that this species is no longer as common as it was twenty years ago.

The second large gamebird species in the area, the crested guan (*Penelope purpurascens*), is also declining in numbers and range in Belize generally, and is unlikely to recover in the Southern Lagoon area unless there is serious control of hunting. This species is considered of intermediate priority in the Cracid Action Plan, with recommendations for additional fieldwork to determine the status and monitor population numbers.

The Southern Lagoon area is also important for migratory birds, with winter residents and transients comprising 21% of the recorded species (Figure 6). This is increasingly true with the high rates of deforestation further inland, reducing the area of quality stopping points for migrants heading further south, and with the movement of transient birds following the coastline.



Areas of Concern:

- Fragmentation of broadleaf forest areas through land clearance for agriculture and tourism development
- Increasing clearance of vegetation along creeks and rivers, removing connectivity of forest corridor – of particular importance to riparian specialists such as the shy agami heron (*Agami agami*) and muscovy duck (*Cairina moschata*)
- Continued high scope and severity of fires on the savanna, reducing forest connectivity between broadleaf forest of karst areas, and reducing nesting viability of savanna specialists – including the 'endangered' yellow-headed parrot (*Amazona oratrix*) and the jabiru (*Jabiru mycteria*)
- High hunting pressure from both Gales Point and other communities, reducing viability of prey species such as the 'near threatened' great curassow (*Crax rubra*), and the crested guan (*Penelope purpurascens*)
- Unregulated tourism disturbing wildlife particularly of bird nesting colonies on the mangrove cayes

Spacias		Status	Habitats	Southern		Runaway	IUCN
Species	Tinomuo moior		DEI	Lagoon	Hills	Creek	
Great Tinamou	Tinamus major	fP	BFL			X	
	Crypturellus soui	fP	SC		Х	X	
Thicket Tinamou	Crypturellus cinnamomeus	IP	BFL			X	
Slaty-breasted Tinamou	Crypturellus boucardi	fP	BFL			Х	
Least Grebe	Tachybaptus dominicus	IP	WL,LA			X	
Brown Pelican	Pelecanus occidentalis	vV	0	X		х	
Neotropic Cormorant	Phalacrocorax brasilianus	oV	LA	Х		х	
Anhinga	Anhinga anhinga	fP	LA	Х	Х	X	
Magnificent Frigatebird	Fregata magnificens	vP	0	х		х	
Bare-throated Tiger-Heron	Tigrisoma mexicanum	uP	WL,LA			х	
Great Blue Heron	Ardea herodius	cV	WL, LA	х		Х	
Great Egret	Ardea alba	vP	LA	x	х	x	
Snowy Egret	Egretta thula	oV	WL,LA	х		x	
Little Blue Heron	Egretta caerula	vV	WL,LA	х	х	х	
Tricolored Heron	Egretta tricolor	cV	LA	x	х		
Cattle Egret	Bubulcus ibis	fV	SC	x		x	
Green Heron	Butorides virescens	cP	LA	х	х	х	
Agami Heron	Agamia agami	uV	LA			х	
Black-crowned Night-Heron	Nycticorax nycticorax	fW	LA		х	х	
Yellow-crowned Night-Heron	Nyctanassa violacea	IP	LA	х		х	
Boat-billed Heron	Cochlearius cochlearius	IP	LA	х	х	x	
White Ibis	Eudocimus albus	cP	MF, LA	x			
Limpkin	Aramus guarauna	cP	LA	~	х	x	
Jabiru	Jabiru mycteria	IP	SA		~	x	
Wood Stork	Mycteria americana	fV	LA			x	
Black Vulture	Coragyps atratus	vP	SA,O	X ¹	x	x	
Turkey Vulture	Cathartes aura	vP	SA,0	x ¹			
		fP			х	X	
Lesser Yellowheaded Vulture	Cathartes burrovianus		SA	X		X	
King Vulture	Sarcoramphus papa	uP	0		Х	X	
Black-bellied Whistling-Duck	Dendrocygna bicolor	cP	WL			Х	
Muscovy Duck	Cairina moschata	uP	LA			X	
Osprey	Pandion haliaetus	fP	MF, LA	X	Х	X	
Gray-headed Kite	Leptodon cayanensis	uP	BFL			х	
Swallow-tailed Kite	Elanoides forficatus	uS	BFL,O			х	
White-tailed Kite	Elanus leucurus	uP	WL,SC			х	
Snail Kite	Rostrhamus sociabilis	fP	WL, LA	Х		х	
Double-toothed Kite	Harpagus bidentatus	uP	BFL			x	
Plumbeous Kite	Ictinia plumbea	uS	BFL,O			х	
Black-collared Hawk	Busarellus nigricollis	uP	LA			х	
White Hawk	Leucopternis albicollis	uP	BFL,O			x	
Gray Hawk	Asturina nitida	fP	BFL,SC,O			x	
Common Black-Hawk	Buteogallus anthracinus	uP	SC,O	х		х	
Great Black-Hawk	Buteogallus urubitinga	uP	BFL,O	1		х	
Roadside Hawk	Buteo magnirostris	cP	SC,SA,O	X ¹	х	x	

				Southern	Peccarv	Runaway	
Species		Status	Habitats	Lagoon	Hills	Creek	IUCN
White-tailed Hawk	Buteo albicaudatus	uP	uP	x		х	
Zone-tailed Hawk	Buteo albonotatus	oW	oW			х	
Black Hawk-Eagle	Spizaetus tyrannus	uP	BFL,O	1		х	
Ornate Hawk-Eagle	Spizaetus ornatus	rP	BFL,O			х	
Barred Forest-Falcon	Micrastur ruficollis	uP	BFL			х	
Collared Forest-Falcom	Micrastur semitorquatus	uP	BFL			х	
Laughing Falcon	Herpetotheres cachinnans	fP	SC,SA		х	x	
Bat Falcon	Falco rufigularis	fP	SC,O		х	х	
Aplomado Falcon	Falco femoralis	uP	SA		х	x	
Plain Chachalaca	Ortalis vetula	сP	BFL, SC		х	x	
Crested Guan	Penelope purpurascens	IP	BFL		х	x	
Great curassow	Crax rubra	IP	BFL		х	x	NT
Black-throated Bobwhite	Colinus nigrogularis	IP	SA		х	x	
Spotted Wood-Quail	Odontophorus guttatus	uP	BFL			x	
Ruddy Crake	Laterallus ruber	IP	SC			x	
Gray-necked Woodrail	Aramides cajanea	fP	LA		х	x	
Sungrebe	Heliornis fulica	IP	LA			x	
Limpkin	Aramus guarauna	IP	WL,LA			x	
Black-bellied Plover	Pluvialis squatarola	fW	LA	х			
Semi-palmated Plover	Charadrius semipalmatus	fW	LA	х			
Killdeer	Charadrius vociferus	fW	WL			x	
Northern Jacana	Jacana spinosa	сP	LA		х	x	
Solitary Sandpiper	Tringa solitaria	fW	WL		х	х	
Spotted Sandpiper	Actitis macularia	fW	LA			x	
Least Sandpiper	Calidris minutilla	vW	LA	х			
Wilson's Snipe	Galiinago gallinago	х	SA	х			
Royal Tern	Sterna maxima	cV	LA	х			
Pale-vented Pigeon	Columba cayennensis	vP	BFL, PFL, MF		х	x	
Scaled Pigeon	Columba speciosa	uP	BFL			x	
Short-billed Pigeon	Columba nigrirostris	vP	BFL		х	x	
Red-billed Pigeon	Columba flavirostris	uP	BFL	x	х	x	
Plain-breasted Ground-Dove	Columbina minuta	cP	SA	x		x	
Ruddy Ground-Dove	Columbina talpacoti	vP	SC	x	х	x	
Blue Ground-Dove	Claravis pretiosa	uP	BFL		х	x	
White-tipped Dove	Leptotila verreauxi	cP	BFL		х	x	
Gray-fronted Dove	Leptotila rufaxilla	cP	BFL			x	
Gray-chested Dove	Leptotila cassini	mP	BFL			x	
Ruddy Quail-Dove	Geotrygon montana	uP	BFL			x	
Olive-throated Parakeet	Aratinga nana	vP	BFL,SC	X ¹	х	x	
Brown-hooded Parrot	Pionopsitta haematotis	сP	BF			x	
White-crowned Parrot	Pionus senilis	cP	BFL		х	x	
White-fronted Parrot	Amazona albifrons	vP	BFL,SA	x	х	х	
Yellow-lored Parrot	Amazona xantholora	fP	BFL, SA			х	_
Red-lored Parrot	Amazona autumnalis	vP	BFL		х	х	
Mealy Parrot	Amazona farinosa	IP	BFL		х	x	

Species		Status	Habitats	Southern Lagoon	Peccary Hills	Runaway Creek	IUCN
Yellow-headed Parrot	Amazona oratrix	fP	PFL, SA			x	EN
Yellow-billed Cuckoo	Coccyzus americanus	uT	BFL, MF			х	
Squirrel Cuckoo	Piaya cayana	cP	BFL		х	х	
Striped Cuckoo	Tapera naevia	uP	SC			х	
Pheasant Cuckoo	Dromococcyx phasianellus	rP	BFL,SC			х	
Groove-billed Ani	Crotophaga sulcirostris	vP	SC	х	х	х	
/ermiculated Screech-Owl	Otus guatemalae	uP	BFL			х	
Ferruginous Pygmy-Owl	Glaucidium brasilianum	IP	BFL,SC			х	
Vottled Owl	Ciccaba virgata	cP	BFL			x	
Striped Owl	Pseudoscops clamator	uP	SA			x	
Common Pauraque	Nyctidromus albicollis	cP	BFL	х	х	x	
Common Nighthawk	Chordeiles minor	оТ	SA,O			x	
esser Nighthawk	Chordeiles acutipennis	fP	SA		х	x	
Northern Potoo	Nyctibius jamaicensis	uP	SA	x			
White-collared Swift	Streptoprocne zonaris	fP	0			x	
/aux's Swift	Chaetura vauxi	cP	0			x	
esser Swallow-tailed Swift	Panyptila cayennensis	uP	0		х	x	
_ong-tailed Hermit	Phaethornis supercilious	uP	BFL, SC		х	x	
Little Hermit	Phaethornis longuemareus	fP	BFL		х	x	
Scaly-breasted Hummingbird	Phaeochroa cuvieri	uP	BFL			x	
Nedge-tailed Sabrewing	Campylopterus curvipennis	cP	BFL			x	
White-necked Jacobin	Florisuga mellivora	fP	BFL,LA			x	
Green-breasted Mango	Anthracothorax prevostii	uP	SC			x	
Canivet's Emerald	Chlorostilbon canivetii	uP	SA,SC	х		x	
White-bellied Emerald	Amazilia candida	fP	BFL		х	x	
Azure-crowned Hummingbird	Amazilia cyanocephala	vP	PFL		х	x	
Rufous-tailed Hummingbird	Amazilia tzacatl	cP	SC,SA	1		x	
Buff-bellied Hummingbird	Amazilia yucatanensis	IP	SC,SA			x	
Cinnamon Hummingbird	Amazilia rutila	IP	MF	х		x	
Purple-crowned Fairy	Heliothryx barroti	mP	BFL			x	
ong-billed Starthroat	Heliomaster longirostris	x	SC			x	
Ruby-throated Hummingbird	Archilochus colibris	uW	SC			x	
Black-headed Trogon	Trogon melanocephalus	cP	BFL. PFL		х	x	
/iolaceous Trogon	Trogon violaceus	cP	,BFL		х	x	
Slaty-tailed Trogon	Trogon massena	cP	,BFL		х	x	
Fody Motmot	Hylomanes momotula	?P	BFL			x	
Blue-crowned Motmot	Momotus momota	cP	BFL	1	х	x	
Ringed Kingfisher	Ceryle torquata	IP	LA	x		x	
Belted Kingfisher	Ceryle alcyon	fW	LA	х		x	
Amazon Kingfisher	Chloroceryle amazona	cP	LA		х	x	
Green Kingfisher	Chloroceryle americana	cP	LA	x	х		
American Pygmy Kingfisher	Chloroceryle aenea	cP	LA	x	х	x	
White-necked Puffbird	Notharchus macrorhynchos	uP	SC			x	
Rufous-tailed Jacamar	Galbula ruficauda	fP	BFL			x	
Collared Aracari	Pteroglossus torquatus	cP	BFL		х	х	

Table 15: Birds of the Sou	thern Lagoon Area (cont	inued)	1				
Species		Status	Habitats	Southern Lagoon	Peccary Hills	Runaway Creek	IUCN
Keel-billed Toucan	Ramphastos sulfuratus	cP	BFL	X ¹	x	X	
Acorn Woodpecker	Melanerpes formicivorus	cP	PFL	x	x	x	
Black-cheeked Woodpecker	Melanerpes pucherani	cP	BFL	~	~	x	
Red-vented Woodpecker	Melanerpes pygmaeus	fP	BFL			x	
Golden-fronted Woodpecker	Melanerpes aurifrons	cP	SC		x	x	
Yellow-bellied Sapsucker	Sphyrapicus varius	uW	BFL		~	x	
Ladder-backed Woodpecker	Picoides sclaris	fP	PFL			x	
Smoky-brown Woodpecker	Veniliornis fumigatus	fP	BFL			x	
Golden-olive Woodpecker	Piculus rubiginosus	fP	BFL			x	
Chestnut-colored Woodpecker	Celeus castaneus	uP	BFL			x	
Lineated Woodpecker	Dryocopus lineatus	cP	BFL		x	x	
Pale-billed Woodpecker	Campephilus guatemalensis	cP	BFL		x	x	
Rufous breasted Spinetail	Synallaxis erythrothorax	fP	SC	1	x	x	
Plain Xenops	Xenops minutus	fP	BFL	1	x	x	
Scaly-throated Leaftosser	Sclerurus guatemalensis	uP	FM,BFL	1		x	
Tawny-winged Woodcreeper	Dendrocincla anabatina	fP	BFL	1	x	x	
Ruddy Woodcreeper	Dendrocincla homochroa	uP	BFL	1	x	x	
Olivaceous Woodcreeper	Sittasomus griseicapillus	fP	BFL		x	x	
Wedge-billed Woodcreeper	Glyphorynchus spirurus	fP	BFL		^	x	
Northern Barred-Woodcreeper	Dendrocolaptes sanctithomae	fP	BFL, PFL			x	
Ivory-billed Woodcreeper	Xiphorhynchus flavigaster	cP	BFL			x	
Streak-headed Woodcreeper	Lepidocolaptes souleyetii	uP	BFL		x	x	
Great Antshrike	Taraba major	IP	SC		^	x	
Barred Antshrike	Thamnophilus doliatus	cP	SC		x	x	
Dot-winged Antwren	Microrhopias quixensis	cP	BFL		x	x	
Dusky Antbird	Cercomacra tyrannina	cP	SC		~		
Black-faced Antthursh	Formicarius analis	cP	BFL		v	x	
Yellow-bellied Tyrannulet	Ornithion semiflavum	fP	BFL		X	X	
Northern Beardless Tyrannulet		fP	PFL, SC, SA	×		x	
Greenish Elaenia	Camptostoma imberbe	fP	BFL	x	~	x	
Yellow-bellied Elaenia	Myiopagis viridicta Elaenia flavogaster	vP	PFL,SA	~	×	x	
Ochre-bellied Flycatcher	Mionectes oleagineus	CP	BFL	x	X	x	
Sepia-capped Flycatcher		fP	BFL	+	ļ	x	
Northern Bentbill	Leptopogon amaurocephalus Oncostoma cinereigulare	cP	BFL	+	ļ	x	
Slate-headed Tody-Flycatcher	Poecilotriccus sylvia	uP	SC	+	ļ	x	
Common Tody-Flycatcher	Todirostrum cinereum	cP	SC,SA	~		x	
Eye-ringed Flatbill		uP		X		X	
	Rhynchocyclus brevirostris Tolmomyias suphurescens		BFL	1		x	
Yellow-olive Flycatcher	· · · · ·	cP fD	BFL	-		X	
Stub-tailed Spadebill	Platyrinchus cancrominus	fP	BFL	-	Х	x	
Royal Flycatcher	Onychorhynchus coronatus	uP	BFL	-		X	
Sulphur-rumped Flycatcher	Myiobius sulphureipygius	cP	BFL			X	
Eastern Wood-Pewee	Contopus virens	cT fD	BFL			X	
Tropical Pewee	Contopus cinereus	fP	BFL			X	
Yellow-bellied Flycatcher	Empidonax flaviventris	fW	BFL	-		X	
_east Flycatcher	Empidonax minimus	fW	SC			Х	

Table 15: Birds of the Sout	hern Lagoon Area (cont	inued)					
Species		Status	Habitats	Southern Lagoon	Peccary Hills	Runaway Creek	IUCN
Black Phoebe	Sayornis nigricans	IP	LA	Lagoon	11115	x	
Vermilion Flycatcher	Pyrocephalus rubinus	IP	SA,SC			x	
Bright-rumped Attila	Attila spadiceus	IP	BFL		х	x	
Yucatan Flycatcher	Myiarchus yucatanensis	uP	BFL, SC			x	
Dusky-capped Flycatcher	Myiarchus tuberculifer	cP	BFL	x	х	x	
Great Crested Flycatcher	Myiarchus crinitus	fW	BFL			x	
Brown-crested Flycatcher	Myiarchus tyrannulus	cS	BFL,PFL			x	
Great Kiskadee	Pitangus sulphuratus	vP	SC	X ¹	х	x	
Boat-billed Flycatcher	Megarynchus pitangua	сP	BFL			x	
Social Flycatcher	Myiozetetes similes	vP	SC	х	х	x	
Sulphur-bellied Flycatcher	Myiodynastes luteiventris	cS	BFL		х	x	
Piratic Flycatcher	Legatus leucophaius	cS	BFL			x	
Tropical Kingbird	Tyrannus melancholicus	vP	PFL,SA	х	х	x	
Couch's Kingbird	Tyrannus couchii	сP	PFL,SA	?		x	
Eastern Kingbird	Tyrannus tyrannus	vT	BFL	х	х	x	
Fork-tailed Flycatcher	Tyrannus savanna	сP	SA	х	х	x	
Thrushlike Schiffornis	Schiffornis turdinus	сP	BFL		х	x	
White-winged Becard	Pachyramphus polychopterus	uP	SC			x	
Gray–collared Becard	Pachyramphus major	rP	BFL			x	
Rose-throated Becard	Pachyramphus aglaiae	uP	BFL,PFL			x	
Masked Tityra	Tityra semifasciata	сP	BFL		х	x	
White-collared Manakin	Manacus candei	сP	BFL		х	x	
Red-capped Manakin	Pipra mentalis	fP	BFL		х	x	
White-eyed Vireo	Vireo griseus	cW	SC		x	x	
Mangrove Vireo	Vireo pallens	cP	SC	x		x	
Yellow-throated Vireo	Vireo flavifrons	fW	BFL		х	x	
Red-eyed Vireo	Vireo olivaceus	сТ	BFL			х	
Yellow-green Vireo	Vireo flavoviridis	cS	BFL		х	х	
Tawny-crowned Greenlet	Hylophilus ochraceiceps	cP	BFL			х	
Lesser Greenlet	Hylophilus decurtatus	vP	BFL		х	х	
Rufous-browed Peppershrike	Cyclarhis gujanensis	сP	SA,SC	x		x	
Green Jay	Cyanocorax yncas	uP	BFL,PFL			x	
Brown Jay	Cyanocorax morio	vP	BFL,PFL	X ¹	х	x	
Yucatan Jay	Cyanocorax yucatanicus	IP	BFL, PFL	х		x	
Purple Martin	Progne subis	сТ	0			х	
Gray-breasted Martin	Progne chalybea	cS	0			х	
Tree Swallow	Tachycineta bicolor	oW	LA			x	
Mangrove Swallow	Tachycineta albilinea	cP	LA	х	х	х	
Northern Rough-winged Swallow	Steigidopteryx serripennis	cW	BFL,SA		х	x	
Ridgeways Rough-winged Swallow	Steigidopteryx ridgwayi	cW	BFL, PFL,SA				
Barn Swallow	Hirundo rustica	vT	SA,WL,LA	x		x	
Spot-breasted Wren	Thryothorus maculipectus	vP	BFL		х	x	
House Wren	Troglodytes aedon	cP	SC			x	
White-bellied Wren	Uropsila leucogastra	fP	BFL, PFL			x	
White-breasted Wood-Wren	Henicorhina leucosticta	cP	BFL		х	х	

Table 15: Birds of the Sou	uthern Lagoon Area (cor	ntinued)					
Species		Status	Habitats	Southern Lagoon	Peccary Hills	Runaway Creek	IUNN
Long-billed Gnatwren	Pamphocaenus melanurus	fP	BFL			x	
Blue-grey Gnatcatcher	Polioptila caerulea	сP	SC	x	х	x	
Tropical Gnatcatcher	Polioptila plumbea	uP	BFL			x	
Veery	Catharus fuscescens	оТ	BFL			x	
Gray-cheeked Thrush	Catharus minimus	uT	BFL			x	
Swainson's Thrush	Catharus ustulatus	uT	BFL			x	
Wood Thrush	Hylocichla mustelina	cW	BFL			x	
Clay-colored Robin	Turdus grayi	сP	BFL,SC		х	х	
White-throated Robin	Turdus assimilis	сP	BFL			x	
Gray Catbird	Dumetella caronlinensis	cW	BFL, PFL	x		x	
Black Catbird	Melanoptila glabirostris	IP	MF			x	NT
Tropical Mockingbird	Mimus gilvus	vP	SA	X1	х	x	
Blue-winged Warbler	Vermivora pinus	uW	BFL,SC			x	
Tennessee Warbler	Vermivora peregrina	сТ	BFL,SC			x	
Orange-crowned Warbler	Vermivora celata	?W	BFL, SC			x	
Northern Parula	Parula americana	оТ	BFL,PFL	х		x	
Yellow Warbler	Dendroica petechia	cW	SC	х	х	x	
Chestnut-sided Warbler	Dendroica pensylvanica	cW	BFL,SC			х	
Magnolia Warbler	Dendroica magnolia	cW	BFL,SC	х		х	
Black-throated Green Warbler	Dendroica virens	fW	PFL,SC		х	x	
Yellow-rumped Warbler	Dendroica coronata	fW	PFL,SA	х			
Blackburnian Warbler	Dendroica fusca	uT	BFL			x	
Yellow-throated Warbler	Dendroica dominica	fW	BFL,PFL	х		x	
Grace's Warbler	Dendroica graciae	IP	PFL			x	
Bay-breasted Warbler	Dendroica castanea	uT	BFL			x	
Cerulean Warbler	Dendroica cerulea	uT	BFL			х	VU
Black-and-white Warbler	Mniotilta varia	cW	BFL	х	х	х	
American Redstart	Setophaga ruticilla	cW	SA	х			
Prothonotary Warbler	Protonotaria citrea	uT	BFL,LA			х	
Worm-eating Warbler	Helmitheros vermivorus	uW	BFL			х	
Swainson's Warbler	Limnothlypis swainsonii	rW	BFL			x	
Ovenbird	Seiurus aurocapillus	fW	BFL			x	
Northern Waterthrush	Seiurus noveboracensis	cW	LA	х	х	x	
Louisiana Waterthrush	Seiurus motacilla	uW	LA			х	
Kentucky Warbler	Oporornis formosus	cW	BFL			х	
Common Yellowthroat	Geothlypis trichas	cW	SC	х		х	
Gray-crowned Yellowthroat	Geothlypis poliocephala	IP	PFL,SA			х	
Hooded Warbler	Wilsonia citrina	cW	BFL	х	х	x	
Golden-crowned Warbler	Basileuterus culicivorus	cP	BFL			x	
Yellow-breasted Chat	Icteria virens	uW	SC			x	
Gray-throated Chat	Granatellus sallaei	uP	BFL			x	
Gray-headed Tanager	Eucometis penicillata	fP	BFL			x	
Black-throated Shrike-Tanager	Lanio aurantius	uP	BFL			x	
Red-crowned Ant-Tanager	Habia rubica	cP	BFL			x	
Red-throated Ant-Tanager	Habia fuscicauda	vP	BFL		х	x	

Table 15: Birds of the S	outhern Lagoon Area (cont	inued)				1	
Species		Status	Habitats	Southern Lagoon	Peccary Hills	Runaway Creek	IUCN
Rose-throated Tanager	Piranga roseogularis	IP	BFL			x	
Hepatic Tanager	Piranga flava	IP	PFL	x		x	
Summer Tanager	Piranga rubra	cW	BFL	x		x	
Scarlet Tanager	Piranga olivacea	fT	BFL			x	
Crimson-collared Tanager	Ramphocelus sanguinolentus	fP	SC			х	
Passerini's Tanager	Ramphocelus passerinii	fP	SC			х	
Blue-gray Tanager	Thraupis episcopus	cP	BFL,PFL	x		x	
Yellow-winged Tanager	Thraupis abbas	cP	BFL			х	
Scrub Euphonia	Euphonia affinis	fP	SC		х	х	
Yellow-throated Euphonia	Euphonia hirundinacea	сP	BFL	x	х	х	
Olive-backed Euphonia	Euphonia gouldi	cP	BFL			х	
Red-legged Honeycreeper	Cyanerpes cyaneus	сP	BFL			х	
Blue-black Grassquit	Volatinia jacarina	vP	SC		х	x	
Variable Seedeater	Sporophila americana	cP	SC,SA			x	
White-collared Seedeater	Sporophila torqueola	cP	SC	x	х	x	
Thick-billed Seed-Finch	Oryzoborus funereus	fP	PFL,SC,SA			х	
Blue Seedeater	Amaurospiza concolor	IP	SC			х	
Yellow-faced Grassquit	Tiaris olivacea	IP	SC			х	
Olive Sparrow	Arremonops chloronotus	cP	PFL, SA			x	
Green-backed Sparrow	Arremonops chloronotus	cP	BFL,SC		х	x	
Chipping Sparrow	Spizella passerina	fP	PFL	1		х	
Savanna Sparrow	Passerculus sandwichensis	oW	SA			x	
Grasshopper Sparrow	Ammodramus savannarum	сP	SA			x	
Gravish Saltator	Saltator coerulescens	cP	SC			x	
Buff-throated Saltator	Saltator maximus	fP	BFL			х	
Black-headed Saltator	Saltator atriceps	cP	BFL	x	х	x	
Black-faced Grosbeak	Caryothraustes poliogaster	cP	BFL			x	
Northern Cardinal	Cardinalis cardinalis	fP	PFL, SC			x	
Rose-breasted Grosbeak	Pheuticus Iudovicianus	сТ	BFL			x	
Blue-black Grosbeak	Cyanocompsa cyanoides	cP	BFL			x	
Blue Bunting	Cyanocompsa parellina	fP	fP			x	
Blue Grosbeak	Passerina caerulea	cT	SC			x	
Indigo Bunting	Passerina cyanea	сТ	SC			x	
Painted Bunting	Passerina ciris	oT	SC			x	NT
Dickcissel	Spiza americana	uT	SC,WL			x	
Eastern Meadowlark	Sturnella magna	cP	SA			x	
Melodious Blackbird	Dives dives	vP	SC	x	х	x	
Great-tailed Grackle	Quiscalus mexicanus	vP	WL	x	~	x	
Giant Cowbird	Molothrus oryzivorus	uP	SC	~		x	
Black-cowled Oriole	Icterus prosthemelas	cP	BFL, PFL,SA	x		x	
Orchard Oriole	Icterus spurious	cW	SC, WL	~		x	
Yellow-backed Oriole	Icterus chrysater	fP	00, WL	x		x	
Yellow-tailed Oriole	Icterus mesomelas	fP	LA			x	
Baltimore Oriole	Icterus glabula	cW	BFL	x	<u> </u>	x	
Yellow-billed Cacique	Amblycercus holosericeus	cP	BFL,PFL	^	х	x	

Southern Lagoon - Biodiversity Assessment..92

Table 15: Birds of the	Southern Lagoon Area (con	tinued	l)				
Species		Status	Habitats	Southern Lagoon	Peccary Hills	Runaway Creek	IUCN
Montezuma Oropendola	Psarocolius montezuma	сP	BFL	x	x	x	
Peccary Hills: Lenny Ge	RDS species records for White Rid ntle, 2005 (Peccary Hills Biodivers Vithout Borders ringing data, Maric	sity Ass	essment) and Jan M		996 (Hwa	Itchy Prop	erty EIA)
Status	Habitat Preferences						
Legend		Legen	d (Adapted from Jone	es and Valle	ely, 2001)		
v = very common	P = permanent resident	BFL	Lowland broadleaf for	rest	0 0	/erhead/aei	ial
c = common	S = seasonal resident	PFL	Lowland pine forest				
f = fairly common	V = visitor	SC	Scrub, low second gr	owth			
u = uncommon	T = transient (migrant)	SA	Savanna				
o = occasional	W = winter resident	WL	 Wetland habitats with emergent vegetation 				
I = local	X = one or two records only	LA	Lagoons, ponds, rive	rs, streams	-		

6.4.3 Amphibians and Reptiles

Twenty-nine species of reptile and amphibian were recorded during this survey – either as direct observations or as reliable local reports (Table 17). A further 24 species not encountered in the survey have previously been collected within the survey area, and are known from museum records (Lee, 1996) – giving a known herpetofauna to date of 53 species, approximately half of the likely total. The total number of species that can reasonably be predicted to occur within the immediate environs of the Gales Point Wildlife Sanctuary and adjacent broadleaf-forests of the karst hills and coastal beaches, is up to 103, based on existing ground surveys and known species distributions and habitat requirements (Table 18). An additional 11 species are not predicted to occur within the area from current mapping efforts, but have ranges that are close – these would not be entirely unexpected as range extensions.

Of the 103 species likely to occur in the area, 17 are amphibians, 2 are crocodilians, 3 are sea turtles, 8 are freshwater turtles, 30 are lizards and 43 are snakes. This high herpetofaunal species diversity is largely a reflection of the inclusion of the 66' lacustrine and riparian buffer area, and adjacent short grass savanna and karst hillslopes, without which the herpetofauna of the Gales Point Wildlife Sanctuary would be very much lower indeed.

In the context of herpetofauna, it is necessary to examine the Gales Point Wildlife Sanctuary and adjacent area at three levels in terms of the herpetofaunal habitat potential:

- The brackish Southern Lagoon system, Bar River and associated tributaries, the approximately 3.6km of Manatee River and Cornhouse Creek within the Sanctuary boundaries, as well as the 66' terrestrial element of the Sanctuary surrounding the lagoons.
- Adjacent turtle nesting beaches south of the Bar River mouth the protection of which is provided also by villagers from Gales Point with the support of the Wildlife Trust.
- Connectivity with the surrounding ecosystems, beyond the 66' terrestrial portion, including those within the Manatee Forest Reserve.

Approximately 10% of the likely overall herpetofauna of the Southern Lagoon area is considered threatened (IUCN, 2006). Of these 10 threatened species, 8 are turtles and 2 are crocodilians, none of the snake, lizard or amphibian species of this area are considered at risk, though the boa is CITES listed (limiting its international trade). Of the threatened species, two are Critically Endangered (hawksbill turtle (*Eretmochelys imbricate*) and Central American river turtle or 'hicatee' (*Dermatemys mawii*)) and two are Endangered (loggerhead turtle (*Caretta caretta*) and green turtle (*Chelonia mydas*)) (Table 16).

Table 16: Herptile Species of Concern for the Southern Lagoon Area					
Critically Endangered	Eretmochelys imbricata	Hawksbill Turtle			
, 0	Dermatemys mawii	Central American River Turtle			
Endangered	Caretta caretta	Loggerhead Turtle			
-	Chelonia mydas	Green Turtle			
Vulnerable	Crocodylus acutus	American Crocodile			
Lower Risk	Claudius angustatus	Narrowbridge Musk Turtle			
	Staurotypus triporcatus	Mexican Giant Musk Turtle			
	Kinosternon acutum	Tabasco Mud turtle			
	Trachemys scripta	Slider			
	Crocodylus moreletii	Morelet's Crocodile			

Regarding overall herpetofaunal considerations, by far the most important national and regional function of the Gales Point Wildlife Sanctuary and its immediate environs is its role in assisting


the regional conservation of two critically endangered turtles: the marine hawksbill turtle, and the freshwater Central American River Turtle.

Manatee Bar, immediately south of the mouth of Bar River, is one of the six most important nesting beaches in the Caribbean for the hawksbill turtle (Smith, et al., 1992), with over 100 active nests having been recorded there in a single year. Recorded nests have however dropped by over 50% in the last ten years (Majil, 2005). With very high nesting beach fidelity, and extremely limited migration between Caribbean populations, the population of hawksbills nesting on Manatee Bar appears to be in sharp decline and is clearly in immediate need of highly effective conservation measures to address and reverse the current trend if this regionally important population is not to be lost permanently within the next 10-20 years.

Manatee Bar is also recognized as an important nesting site of loggerhead turtles (Majil, 2005), though numbers are far smaller. Whilst not noted as an important nesting site for green turtles, this species is listed as being exposed to nest depredation at this site (Majil, 2005), the implication being that the species does nest there but not in nationally important numbers.

Whilst the Manatee Bar turtle nesting beach has received significant conservation attention (initiated by Greg Smith, Kevin Andrewin and Lincoln McSweeney), and sporadic support from a number of national and international conservation agencies, nesting success remains low, with very low recruitment even into the juvenile population. Nest predation by raccoons, skunks and possibly coatis, and periodic over-washing (resulting in chilled and/or drowned eggs) have been identified as the primary causes of low nesting success (K. Andrewin, pers. com.). There is a need for conservation management planning for the Gales Point Wildlife Sanctuary and its immediate environs, to highlight the urgency of re-inforcing the ongoing sea turtle work being





Photograph 28 (Above): Hatchling hawksill turtle Photograph 29 (Below) Surveying hatching success

undertaken by the Gales Point Community and its conservation partners, and build the capacity, infrastructure and finance to be able to more comprehensively implement identified conservation actions, determine if additional measures are needed, and to implement them. Current measures are very positive, but need to be reviewed in terms of setting and reaching goals for increased nesting success – to increase recruitment into the turtle population. Wildlife Trust is taking a lead role in formally monitoring and managing the data for the nesting beach, in collaboration with the Community.

The 2006 beach surveys, conducted between June and October, resulted in the protection of 32 nests, with an additional 33 nests reported as destroyed by predators. The majority (65%) of the eggs from within protected nests hatched successfully; although about a quarter (23%) were depredated (physically destroyed.) A smaller number were either dead hatchlings (those that emerged from the egg but died before reaching the sea), or developed eggs (developed hatchlings that did not emerge successfully from their eggs) or undeveloped (eggs which did not develop into hatchlings.) A species identification was not confirmed for all protected nests, but most nests were likely laid by hawksbill turtles. With 65 total nests recorded, given a nest frequency of about 4 per season per species (hawksbill or loggerhead), the 6-mile beach likely supports less than 20 females.

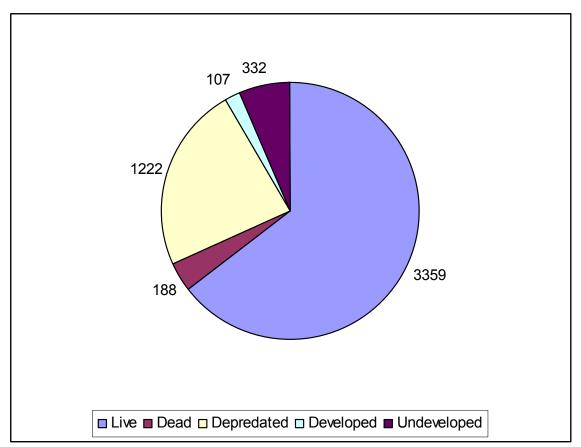


Figure 7: Hatchling success for 2006: 6 miles of beach south of Manatee Bar mouth.

The global conservation status of the Central American River Turtle has recently been upgraded from Endangered to Critically Endangered following a recent assessment of distribution and abundance (IUCN, 2006), in recognition of the plummeting populations, and broadscale local extinctions. Whilst isolated remnant populations have recently been discovered in the Peten, it is believed that few viable populations exist outside Belize. Within Belize however, the Central American River Turtle is also in sharp decline, with many areas having been effectively hunted out in recent years (Walker, P. pers. obs.). The remaining populations of this species within the Manatee River, Cornhouse Creek, Soldier Creek and the western drainage of Sapodilla Lagoon should figure prominently in national and regional initiatives to prevent the extinction of this species. Numbers within these creeks are reported to have declined significantly in recent years by local hunters and fishermen – but populations apparently remain viable to date.

The American Crocodile (IUCN: Vulnerable) is known to nest on the Manatee Bar north of the Bar River (Platt & Thorbjarnarson, 1997; K. Andrewin, pers. com.). This is one of the few nesting beaches known for this species on the Belize mainland, and will become increasingly important for this species nationally as preferred beaches on the offshore cayes are increasingly developed for tourism.

Gales Point Wildlife Sanctuary itself encompasses critical areas for the conservation of the Central American river turtle, and the adjacent coastal beach (lying outside the Sanctuary) is of regional importance in the conservation of the marine hawksbill turtle. Additionally, the importance of these two areas should not be under-estimated in terms of the conservation of Belize's two crocodilians. If effective management and adequate enforcement of the protected area legislation can be initiated and maintained, then the value of the Sanctuary on a national scale would take on greater meaning for a far broader herpetofaunal community. Full protection

and management of the 66' lagoon shore and riparian terrestrial components of the Sanctuary potentially provide the habitat connectivity that will be critical to the long-term survival of the 100+ herptiles likely to exist in the area. The 2005 de-reservation of a significant portion of the Manatee Forest Reserve will result in a significant decrease in this core conservation area of the coastal plain and abutting karst hills: the need for the connectivity of the terrestrial component of the Gales Point Wildlife Sanctuary is therefore accentuated in helping mitigate imminent habitat fragmentation. The Sanctuary itself does not include sufficient terrestrial habitat to maintain viable populations of the diverse herpetofauna found there, but if connectivity is maintained both within this narrow strip of vegetation and with that of the Manatee Forest Reserve and that within the lands of environmentally-sensitive landowners, then long-term viability may be maintained.

Areas of Concern:

- Land-use change (and associated impacts) in areas adjacent to marine turtle and American crocodile nesting beach areas
- Current poor nesting success and population recruitment of marine turtles, especially the critically endangered hawksbill turtle
- High hunting pressure from both Gales Point and other communities, reducing viability of prey species – including the critically endangered Central American river turtle, the lower risk Mexican giant musk turtle (also known as the freshwater loggerhead), the lower risk slider, as well as the green iguana
- Fragmentation of broadleaf forest areas through land clearance for agriculture and tourism development
- Increasing clearance of vegetation along creeks and rivers, removing connectivity of forest corridor
- Continued high scope and severity of fires on the savanna, reducing forest connectivity between broadleaf forest of karst areas, affecting both savanna and broadleaf species
- Increasing impact on water quality from agro-chemicals, potential oil spills
- Potential direct kills of amphibians from agro-chemical pollution, as well as potential feminizing of males by atrazine-based herbicides
- Threat of crocodile and turtle drowning in seine nets especially those placed across creeks and rivers
- Unregulated tourism disturbing wildlife particularly the Central American river turtle

Family	Species		Observed	Reported	IUC
Plethodontidae	Bolitoglossa Mexicana	Mexican Mushroomtongue Salamander		х	
Leptodactylidae	Leptodactylus melanonotus	Sabinal Frog	x		
	Leptodactylus fragilis	White-lipped Frog	x		
Bufonidae	Bufo marinus	Cane Toad	X	X	
	Bufo valliceps	Gulf Coast Toad	X		
Hylidae	Agalychnis callidryas	Red-eyed Treefrog	x	x	
-	Dendropsophus microcephala	Yellow Treefrog	x		
	Trachycephalus venulosa	Veined Treefrog	х		
	Scinax staufferi	Stauffer's Treefrog	x		
	Smilisca baudinii	Common Mexican Treefrog	x	x	
Crocodylidae	Crocodylus moreletii	Morelet's Crocodile	x	x	NT
Crocouyiluae	Crocodylus noreletin Crocodylus acutus	American Crocodile	x	^	VU
			^		v0
Cheloniidae	Caretta caretta	Loggerhead Turtle		x	EN
	Chelonia mydas	Green Turtle		х	EN
	Eretmochelys imbricata	Hawksbill Turtle	x	x	CR
Dermatemydidae	Dermatemys mawii	Central American River Turtle	x	x	CR
Chelydridae	Claudius angustatus	Narrowbridge Musk Turtle	x	x	LR
,	Staurotypus triporcatus	Mexican Giant Musk Turtle		x	LR
Kinosternidae	Rhinoclemmys areolata	Furrowed Turtle	Х		
	Trachemys scripta	Slider	X		LR
Eublepharidae	Coleonyx elegans	Yucatan Banded Gecko	x	x	
O al la sui da s		Duraf Oadur			
Gekkonidae	Sphaerodactylus glaucus	Dwarf Gecko		X	
	Sphaerodactylus millepunctatus	Spotted Dwarf Gecko		Х	
	Hemidactylus frenatus	House Gecko	X		
Corytophanidae	Basilicsus vittatus	Brown Basilisk	x	x	
	Corytophanes cristatus	Smoothhead Helmeted Basilisk		х	
Iguanidae	Ctenosaura similis	Black Iguana	x	x	
Iuuaiiiuae		Green Iguana	x	x	

Family	Species		Observed	Reported	IUCN
Polychrotidae	Anolis capito	Bighead Anole	х	х	
	Anolis lemurinus	Ghost Anole	x		
	Anolis sagrei	Brown Anole	x		
	Anolis tropidonotus	Greater Scaley Anole		х	
	Anolis rodriguezii	Smooth Anole	x		
Teiidae	Ameiva undulata	Rainbow Ameiva	x	x	
	Cnemidophorus angusticeps	Yucatan Whiptail	x		
	Cnemidophorus cozumela	Cozumel Whiptail		x	
Boidae	Boa constrictor	Boa Constrictor	x	x	
Colubridae	Coniophanes fissidens	White-lipped Spotbelly Snake		x	
	Drymarchon corais	Indigo Snake		х	
	Drymobius margaritiferus	Speckled Racer		х	
	Imantodes cenchoa	Blunthead Tree Snake		х	
	Lampropeltis triangulum	Milk Snake		х	
	Leptodeira frenata	Rain Forest Cat-eyed Snake		х	
	Leptodeira septentrionalis	Northern Cat-eyed Snake		х	
	Leptophis ahaetulla	Parrot Snake		х	
	Leptophis mexicanus	Mexican Parrot Snake		х	
	Ninia sebae	Redback Coffee Snake		х	
	Oxybelis aeneus	Mexican Vine Snake		х	
	Oxybelis fulgidus	Green Vine Snake		х	
	Spilotes pullatus	Tiger Tree Snake		x	
Elapidae	Micrurus diastema	Variable Coral Snake	x	x	
Viperidae	Bothrops asper	Fer-de-Lance		x	
	Crotalus durissus	Neotropical Rattlesnake		x	
Reports include: Lo	ee, 1996; BERDS (Meerman, 1998); C	Community consultations		<u> </u>	

Rhinophrynus dorsalis Burrowing Toad Leptodactylidae Craugastor Ioki Polymorphic Robber Rainfrog Hylldae Tialohyla Joquax Mahogany Treefrog Microhyllidae Gastrophryne elegans Elegant Narrowmouth Frog Ranidae Rana berlandieri Rio Grande Leopard Frog Ranidae Rana vaillanti (palmipes) Rainforest Frog Kinostermon acutum Tabasco Mud turtle Kinostermon acutum Tabasco Mud turtle Kinostermon scorpiodes Scorpion Mud Turtle Gekkonidae Aristelliger georgeensis St. George Island Gecko Hemidactylus frenatus House Gecko Interadactylus repicauda Turnip Tail Gecko Trainip Tail Gecko Interadactylus repicauda Corytophanes hernandezii Hermandez's Helmeted Basilisk Interadactylus repicauda Laemanctus longipes Eastern Casquehead Iguana Phylodactylus Intelli Lundell's Spiny Lizard Sceloporus unidelli Lundell's Spiny Lizard Sceloporus variablis Rosebelly Lizard Intellis rodriguezii Anolis briorcatus Neotropical Green Anole Intelis uniformis	amily	Species		IUCN
Hylidae Tialohyla loquax Mahogany Treefrog Microhylidae Gastrophyne elegans Elegant Narrowmouth Frog Ranidae Rana vaillanti (palmipes) Rainforest Frog Kinosternidae Kinosternon acutum Tabasco Mud turtle Kinosternidae Kinosternon leucostomum White-lipped Mud Turtle Kinosternon leucostomum White-lipped Mud Turtle Kinosternon scorpiodes Gekkonidae Aristelliger georgeensis St. George Island Gecko Hernidactylus trenatus House Gecko Herniandez/lus rapicauda Turip Tail Gecko Corytophanidae Corytophane hernandezii Hernandezi S Helmeted Basilisk Laemanctus longipes Eastern Casquehead Iguana Phynosomatidae Sceloporus kinyaostictus Yucatan Spiny Lizard Sceloporus variablis Rosebelly Lizard Polychrotidae Anolis pentaprion Lichen Anole Anolis pentaprion Anolis pentaprion Lichen Anole Anolis codriguezii Scincidae Eumeces sumatrati Sumothrast's Skink Eumeces sumatrati Scincidae Eumeces sumatrati Scincidae Eumeces sumatrati Stinkarst's Skink <t< th=""><th></th><th>•</th><th>Burrowing Toad</th><th></th></t<>		•	Burrowing Toad	
Talohyla picta Painted Treefrog Microhylidae Gastrophyne elegans Elegant Narrowmouth Frog Ranidae Rana vaillanti (palmipes) Rainforest Frog Kinosternidae Kinosternon acutum Tabasco Mud turtle Kinosternon scorpiodes Scorpion Mud Turtle Kinosternon scorpiodes Scorpion Mud Turtle Gekkonidae Aristelliger georgeensis St. George Island Gecko Hemidactylus frenatus House Gecko Phyllodactylus tuberculosus Tuberculate Leaf-loed Gecko Thecadactylus rapicauda Turnip Tail Gecko Corytophanidae Corytophanes hernandezii Hernanctus longipes Eastern Casquehead Iguana Phynosomatidae Sceloporus variablis Rosebelly Lizard Sceloporus variablis Rolis pentaprion Lichen Anole Anolis rodriguezii Smooth Anole Anolis sericeus Silky Anole Anolis nodriguezii Schwartze's Skink Eumeces schwartzei Schwartze's Skink Eumeces schwartzei Schwartze's Skink Kinosternon Gereitophyma flavimaculatur Yellowerspotted Night Lizard Midel Ameri	eptodactylidae	Craugastor loki	Polymorphic Robber Rainfrog	
Microhylidae Gastrophryne elegans Elegant Narrowmouth Frog Rani dae Rana bellandien Rio Grande Leopard Frog Kinosternidae Kinosternion acutum Tabasco Mud turtle Kinosternidae Kinosternion acutum Tabasco Mud Turtle Kinosternidae Kinosternion scorpiodes Scorpion Mud Turtle Gekkonidae Aristelliger georgeensis St. George Island Gecko Hemidactylus tuberculosus Tuberculate Leaf-toed Gecko Phyllodactylus tuberculosus Tuberculate Leaf-toed Gecko Corytophanidae Corytophanes hemandezii Hernandez's Helmeted Basilisk Laemanctus longipes Eastern Casquehead Iguana Phynosomatidae Sceloporus chrysostictus Yucatan Spiny Lizard Sceloporus chrysostictus Polychrotidae Anolis biporcatus Neotropical Green Anole Anolis pentaprion Lichen Anole Anolis nofiromis Anolis nofiromis Lesser Scaly Anole Anolis uniformis Eumeces sumichrasti Sumichrast's Skink Eumeces Sumichrasti Mabuya unimarginata Central American Mabuya Sphenomorphus cherriei Brown Fores	lylidae	Tlalohyla loquax	Mahogany Treefrog	
Ranidae Rana berlandieri Rio Grande Leopard Frog Rana vaillanti (palmipes) Rainforest Frog Kinostermon acutum Tabasco Mud turtle Kinostermon acutum Tabasco Mud Turtle Kinostermon scorpiodes Scorpion Mud Turtle Gekkonidae Aristelliger georgeensis St. George Island Gecko Hemidactylus renatus House Gecko Itheroidactylus rapicauda Threcadactylus rapicauda Turnip Tail Gecko Corytophanidae Corytophanidae Corytophanes hemandezii Hernandez's Helmeted Basilisk Laemanctus longipes Eastern Casquehead Iguana Phrynosomatidae Sceloporus chrysostictus Yucatan Spiny Lizard Sceloporus variablis Rosebelly Lizard Sceloporus variablis Rosebelly Lizard Polychrotidae Anolis pentaprion Lichen Anole Anolis nodriguezii Smooth Anole Anolis nodriguezii Anolis sericeus Silky Anole Anolis uniformis Lesser Scaly Anole Eurneces schwatzei Schwatze's Skink Eurneces surnichrasti Sumichrast's Skink Teiidae Ameiva festiva </td <td></td> <td>Tlalohyla picta</td> <td>Painted Treefrog</td> <td></td>		Tlalohyla picta	Painted Treefrog	
Rana vaillanti (palmipes) Rainforest Frog Kinosternon acutum Tabasco Mud turtle Kinosternon leucostomum White-lipped Mud Turtle Kinosternon scorpiodes Scorpion Mud Turtle Gekkonidae Aristelliger georgeensis St. George Island Gecko Hemidactylus frenatus House Gecko Hemidactylus frenatus Thecadactylus rapicauda Turnip Tail Gecko Corytophanidae Corytophanidae Corytophanes hernandezii Hernandez's Helmeted Basilisk Laemanctus longipes Eastern Casquehead Iguana Phynosomatidae Sceloporus undelli Lundell's Spiny Lizard Sceloporus undelli Sceloporus variablis Rosebelly Lizard Anolis pertaprion Anolis rodriguezii Smooth Anole Anolis rodriguezii Anolis uniformis Lesser Scaly Anole Scincidae Eumeces sumichrasti Sumichrasti Skink Mabuya unimarginata Central American Mabuya Mabuya unimarginata Central American Mabuya Sphenomorphus cherriei Brown Forest Skink Teidae Ameiva festiva Middle American Ameiva Teidae Anolis pericous Yellow-spotted Night Lizard Anol	Microhylidae	Gastrophryne elegans	Elegant Narrowmouth Frog	
Kinosternidae Kinosternon acutum Tabasco Mud turtle Kinosternon leucostomum White-lipped Mud Turtle Kinosternon scorpiodes Scorpion Mud Turtle Gekkonidae Aristelliger georgeensis St. George Island Gecko Hemidactylus renatus House Gecko Phyllodactylus ruberculosus Tuberculate Leaf-toed Gecko Tubecadactylus rapicauda Turnip Tail Gecko Corytophanidae Corytophanes hernandezii Laemanctus longipes Eastern Casquehead Iguana Phrynosomatidae Sceloporus chrysostictus Yucatan Spiny Lizard Sceloporus variablis Rosebelly Lizard Neotropical Green Anole Anolis biporcatus Neotropical Green Anole Anolis peritaprion Lichen Anole Anolis sericeus Silky Anole Anolis sericeus Silky Anole Anolis sericeus Silky Anole Scincidae Eumeces schwartzei Schendaphorus markaini Maeura minarginata Central American Mabuya Sphenomorphus cherriei Brown Forest Skink Maeura minarginata Central American	Ranidae	Rana berlandieri	Rio Grande Leopard Frog	
Kinosternon leucostornum White-lipped Mud Turtle Kinosternon scorpiodes Scorpion Mud Turtle Gekkonidae Aristelliger georgeensis St. George Island Gecko Henridactylus trenatus House Gecko Phyllodactylus tuberculosus Tuberculate Leaf-toed Gecko Thecadactylus rapicauda Turnip Tail Gecko Corytophanidae Corytophanes hemandezii Laemanctus longipes Eastern Casquehead Iguana Phynosomatidae Sceloporus chrysostictus Yucatan Spiny Lizard Sceloporus undelli Lundell's Spiny Lizard Sceloporus variablis Rosebelly Lizard Neotropical Green Anole Anolis pentaprion Lichen Anole Anolis pentaprion Lichen Anole Anolis sericeus Silky Anole Anolis uniformis Lesser Scaly Anole Scincidae Eumeces schwartzei Sphenomorphus cherriei Brown Forest Skink Mabuya unimarginata Central American Ameiva Cremidophorus maslini Maslin's Whiptail Xantusidae Lejidophyma flavimaculatum Yellow-spotted Night Lizard		Rana vaillanti (palmipes)	Rainforest Frog	
Kinosternon scorpiodes Scorpion Mud Turtle Gekkonidae Aristelliger georgeensis St. George Island Gecko Hemidactylus frenatus House Gecko Phyllodactylus tuberculosus Tuberculate Leaf-toed Gecko Thecadactylus rapicauda Turnip Tail Gecko Corytophanidae Corytophanes hemandezii Laemanctus longipes Eastern Casquehead Iguana Phrynosomatidae Sceloporus chrysostictus Yucatan Spiny Lizard Sceloporus unidelli Landentus longipes Rosebelly Lizard Sceloporus variablis Rosebelly Lizard Polychrotidae Anolis biporcatus Anolis pentaprion Lichen Anole Anolis nordriguezii Smooth Anole Anolis nordriguezii Smooth Anole Anolis niformis Lesser Scaly Anole Eumeces sumichrasti Sumichrast's Skink Eumeces sumichrasti Sumichrast's Skink Mabuya unimarginata Central American Mabuya Sphenomorphus cherriei Brown Forest Skink Teiidae Ameiva festiva Middle American Ameiva Conemidophorus maslini <td>Kinosternidae</td> <td>Kinosternon acutum</td> <td>Tabasco Mud turtle</td> <td>LR</td>	Kinosternidae	Kinosternon acutum	Tabasco Mud turtle	LR
Gekkonidae Aristelliger georgeensis St. George Island Gecko Hemidactylus trenatus House Gecko Phyllodactylus tuberculosus Tuberculate Leaf-toed Gecko Thecadactylus rapicauda Turnip Tail Gecko Corytophanidae Corytophanes hernandezii Laemanctus longipes Eastern Casquehead Iguana Phrynosomatidae Sceploporus chrysostictus Yucatan Spiny Lizard Sceloporus variablis Rosebelly Lizard Anolis biporcatus Neotropical Green Anole Anolis porcatus Neotropical Green Anole Anolis pentaprion Lichen Anole Anolis cordiguezii Scincidae Eumeces schwartzei Schwartze's Skink Eumeces sumichrasti Sumichrast's Skink Mabuya unimarginata Central American Mabuya Sphenomorphus cherriei Brown Forest Skink Teiidae Ameiva festiva Middle American Ameiva Chermicophyrma flavimaculatum Yellow-spotted Night Lizard Anneiva festiva Middle American Ameiva Chermicophyrma flavimaculatum Yellow-spotted Night Lizard Ameiva festiva Middle American Ameiva		Kinosternon leucostomum	White-lipped Mud Turtle	
Hemidactylus frenatus House Gecko Phyllodactylus tuberculosus Tuberculate Leaf-toed Gecko Thecadactylus rapicauda Turnip Tail Gecko Corytophanidae Corytophanes hernandezii Laemanctus longipes Eastern Casquehead Iguana Phrynosomatidae Sceploporus chrysostictus Yucatan Spiny Lizard Sceloporus lundelli Lundell's Spiny Lizard Sceloporus variablis Polychrotidae Anolis biporcatus Neotropical Green Anole Anolis sortiguezii Smooth Anole Anolis sericeus Anolis sericeus Silky Anole Scincidae Eumeces schwartzei Schwartze's Skink Eumeces sumichrasti Sumichrastis Sumichrast's Skink Mabuya unimarginata Central American Mabuya Sphenomorphus cherriei Brown Forest Skink Teiidae Ameiva festiva Middle American Ameiva Chemidophorus maslini Maslin's Whiptail Xantusiidae Lepidophyrma flavimaculatum Yellow-spotted Night Lizard America festiva Middle American Sinke Masusurana Coluber constrictor Racer Coniphanes		Kinosternon scorpiodes	Scorpion Mud Turtle	
Phyllodactylus tuberculosus Tuberculate Leaf-toed Gecko Thecadactylus rapicauda Turnip Tail Gecko Corytophanidae Corytophanes hermandezii Hernandez's Helmeted Basilisk Laemanctus longipes Eastern Casquehead Iguana Yucatan Spiny Lizard Sceloporus chrysostictus Yucatan Spiny Lizard Sceloporus variablis Rosebelly Lizard Polychrotidae Anolis biporcatus Anolis pentaprion Lichen Anole Anolis rodriguezii Smooth Anole Anolis sericeus Silky Anole Scincidae Eumeces schwartzei Schwartze's Skink Eumeces sumichrasti Sphenomorphus cherriei Brown Forest Skink Teiidae Ameiva festiva Mabuya unimarginata Central American Mabuya Cnemidophorus maslini Maslin's Whiptail Xantusiidae Lepidophyma flavimaculatum Yellow-spotted Night Lizard Anguidae Celeistus rozellae Rozella's Lesser Galliwasp Typhlops microstomas Yucatan Blind Snake Anguidae Celestus rozellae Coniophanes bipunctatus Two-spotted Night Lizard	Gekkonidae	Aristelliger georgeensis	St. George Island Gecko	
Thecadactylus rapicauda Turnip Tail Gecko Corytophanidae Corytophanes hernandezii Hernandez's Helmeted Basilisk Laemanctus longipes Eastern Casquehead Iguana Phrynosomatidae Sceploporus chrysostictus Yucatan Spiny Lizard Sceloporus lundelli Lundell's Spiny Lizard Image: Sceploporus variabits Polychrotidae Anolis biporcatus Neotropical Green Anole Anolis pentaprion Lichen Anole Image: Sceploporus variabits Anolis rodriguezii Smooth Anole Image: Sceploporus variabits Anolis rodriguezii Smooth Anole Image: Sceploporus variabits Anolis rodriguezii Smooth Anole Image: Sceploporus variabits Anolis sericeus Silky Anole Image: Sceploporus variabits Anolis uniformis Lesser Scaly Anole Image: Schwartzei Scincidae Eurneces sumichrasti Sumichrast's Skink Image: Scinwartzei Schwartzei Schwartze's Skink Image: Sphenomorphus cherriei Brown Forest Skink Teildae Ameiva festiva Middle American Ameiva Image: Sphenomorphus maslini Xantusiidae Lepidophyma flavimaculatum Yellow-spotted Night Lizard Ang		Hemidactylus frenatus	House Gecko	
Thecadactylus rapicauda Turnip Tail Gecko Corytophanidae Corytophanes hermandezii Hernandez's Helmeted Basilisk Laemanctus longipes Eastern Casquehead Iguana Phrynosomatidae Sceploporus chrysostictus Yucatan Spiny Lizard Sceloporus lundelli Lundell's Spiny Lizard Sceloporus variablis Rosebelly Lizard Polychrotidae Anolis biporcatus Neotropical Green Anole Anolis pentaprion Lichen Anole Anolis Anolis rodriguezii Smooth Anole Anolis sericeus Silky Anole Eurneces schwartzei Schwartze's Skink Eurneces sunichrasti Sumichrast's Skink Eurneces sunichrasti Mabuya unimarginata Central American Mabuya Zenemican Ameiva Cremidophorus maslini Maslin's Whiptail Zantusiidae Lepidophyma flavimaculatum Yellow-spotted Night Lizard Musurnan Coluber Constrictor Racer Coniophanes bipunctatus Yucatan Blind Snake Musurnan Coluber Constrictor Racer Coniophanes bipunctatus Turnip Tail Stacer Coniophanes bipunctatus <td></td> <td>Phyllodactylus tuberculosus</td> <td>Tuberculate Leaf-toed Gecko</td> <td></td>		Phyllodactylus tuberculosus	Tuberculate Leaf-toed Gecko	
Corytophanidae Corytophanes hernandezii Hernandez's Helmeted Basilisk Laemanctus longipes Eastern Casquehead Iguana Phrynosomatidae Sceploporus chrysostictus Yucatan Spiny Lizard Sceloporus lundelli Lundell's Spiny Lizard Sceloporus variablis Rosebelly Lizard Polychrotidae Anolis biporcatus Neotropical Green Anole Anolis pentaprion Lichen Anole Anolis ordriguezii Anolis sericeus Silky Anole Anolis sericeus Anolis uniformis Lesser Scaly Anole Schwartze's Skink Eumeces schwartzei Schwartze's Skink Mabuya unimarginata Central American Mabuya Sphenomorphus cherriei Brown Forest Skink Teiidae Armeiva festiva Middle American Ameiva Anguidae Celestus rozellae Rozella's Lesser Galiwasp Typhlopidae Typhlops microstomas Yucatan Blind Snake Clelia clelia Mussurana Clelia clelia Coniophanes bipunctatus Two-spotted Snake Clelia clelia Coniophanes bipunctatus Two-spotted Snake Coniophanes imperialis <td></td> <td></td> <td>Turnip Tail Gecko</td> <td></td>			Turnip Tail Gecko	
Laemanctus longipes Eastern Casquehead Iguana Phrynosomatidae Sceploporus chrysostictus Yucatan Spiny Lizard Sceloporus lundelli Lundell's Spiny Lizard Sceloporus variablis Rosebelly Lizard Polychrotidae Anolis biporcatus Neotropical Green Anole Anolis pentaprion Lichen Anole Anolis rodriguezii Smooth Anole Anolis sericeus Silky Anole Anolis uniformis Lesser Scaly Anole Scincidae Eumeces schwartzei Schwartze's Skink Eumeces sumichrasti Mabuya unimarginata Central American Mabuya Sphenomorphus cherriei Brown Forest Skink Teiidae Armeiva festiva Middle American Ameiva Cnemidophorus maslini Xantusiidae Lepidophyma flavimaculatum Yellowspotted Night Lizard Anguidae Celestus rozellae Rozella's Lesser Galiwasp Typhlopidae Typhlops microstomas Yucatan Blind Snake Coniophanes bipunctatus Coniophanes bipunctatus Two-spotted Snake Coniophanes bipunctatus Ro	Corytophanidae	, ,	•	1
Phrynosomatidae Sceploporus chrysostictus Yucatan Spiny Lizard Sceloporus lundelli Lundell's Spiny Lizard Sceloporus variablis Rosebelly Lizard Polychrotidae Anolis biporcatus Neotropical Green Anole Anolis pentaprion Lichen Anole Anolis rodriguezii Anolis rodriguezii Smooth Anole Anolis sericeus Anolis rodriguezii Silky Anole Anolis sericeus Anolis uniformis Lesser Scaly Anole Scincidae Eurneces schwartzei Schwartze's Skink Eurneces sumichrasti Sphenomorphus cherriei Brown Forest Skink Teiidae Ameiva festiva Middle American Ameiva Anguidae Cnemidophorus maslini Maslin's Whiptail Xantusiidae Lepidophyma flavimaculatum Yellow-spotted Night Lizard Anguidae Celestus rozellae Rozella's Lesser Galliwasp Typhlops microstomas Typhlopidae Typhlops microstomas Yucatan Blind Snake Coluber constrictor Racer Coluber constrictor Conophanes bipunctatus Two-spotted Snake Conophanes imperialis <td></td> <td></td> <td></td> <td></td>				
Sceloporus lundelli Lundell's Spiny Lizard Sceloporus variablis Rosebelly Lizard Polychrotidae Anolis biporcatus Neotropical Green Anole Anolis pentaprion Lichen Anole Anolis pentaprion Anolis sericeus Silky Anole Anolis sericeus Anolis uniformis Lesser Scaly Anole Anolis uniformis Scincidae Eumeces schwartzei Schwartze's Skink Eumeces sumichrasti Sumichrast's Skink Mabuya unimarginata Central American Mabuya Sphenomorphus cherriei Brown Forest Skink Teiidae Armeiva festiva Middle American Ameiva Cnemidophorus maslini Maslin's Whiptail Xantusiidae Lepidophyma flavimaculatum Yellow-spotted Night Lizard Anguidae Celestus rozellae Rozella's Lesser Galliwasp Typhlops microstomas Typhlopidae Typhlops microstomas Yucatan Blind Snake Coluber constrictor Racer Coluber constrictor Coniophanes bipunctatus Two-spotted Snake Coniophanes bipunctatus Conophis lineatus Biack-striped Snake Dipsas brevifaci	Phrynosomatidae			
Sceloporus variablisRosebelly LizardPolychrotidaeAnolis biporcatusNeotropical Green AnoleAnolis pentaprionLichen AnoleAnolis rodrigueziiSmooth AnoleAnolis sericeusSilky AnoleAnolis uniformisLesser Scaly AnoleScincidaeEumeces schwartzeiSchwartze's SkinkEumeces sunichrastiMabuya unimarginataCentral American MabuyaSphenomorphus cherrieiBrown Forest SkinkTeiidaeArneiva festivaMiddle American AmeivaCnemidophorus masliniXantusiidaeLepidophyma flavimaculatumYellow-spotted Night LizardAmastridium veliferumRusstridium veliferumRusstynaaColuber constrictorRacerConiophanes bipunctatusTwo-spotted SnakeConiophanes bipunctatusTwo-spotted SnakeConophis lineatusRoad GuarderDipsas brevifaciesSnail-eating Thirst Snake	•			
PolychrotidaeAnolis biporcatusNeotropical Green AnoleAnolis pentaprionLichen AnoleAnolis rodrigueziiSmooth AnoleAnolis sericeusSilky AnoleAnolis uniformisLesser Scaly AnoleScincidaeEumeces schwartzeiSchwartze's SkinkEumeces sumichrastiMabuya unimarginataCentral American MabuyaSphenomorphus cherrieiBrown Forest SkinkTeiidaeAmeiva festivaMatusi destivaMiddle American AmeivaCnemidophorus masliniMaslin's WhiptailXantusiidaeLepidophyma flavimaculatumYellow-spotted Night LizardAmguidaeCelestus rozellaeRozella's Lesser GalliwaspTyphlopidaeTyphlops microstomasVucatan Blind SnakeClelia cleliaMussuranaConiophanes bipunctatusConiophanes bipunctatusTwo-spotted SnakeConophis lineatusRoad GuarderDipsas brevifaciesSnail-eating Thirst Snake				
Anolis pentaprionLichen AnoleAnolis rodrigueziiSmooth AnoleAnolis sericeusSilky AnoleAnolis uniformisLesser Scaly AnoleScincidaeEumeces schwartzeiSchwartze's SkinkSumichrastiEumeces sumichrastiSumichrast's SkinkMabuya unimarginataCentral American MabuyaSphenomorphus cherrieiBrown Forest SkinkTeiidaeAmeiva festivaMiddle American AmeivaCnemidophorus masliniXantusiidaeLepidophyma flavimaculatumYellow-spotted Night LizardAnguidaeCelestus rozellaeRozella's Lesser GalliwaspTyphlopidaeTyphlops microstomasYucatan Blind SnakeColuber constrictorRacerConiophanes bipunctatusTwo-spotted SnakeConiophanes bipunctatusTwo-spotted SnakeConophis lineatusRoad GuarderDipsas brevifaciesSnall-eating Thirst Snake	Polychrotidae	,	,	
Anolis rodrigueziiSmooth AnoleAnolis sericeusSilky AnoleAnolis uniformisLesser Scaly AnoleScincidaeEumeces schwartzeiEumeces sumichrastiSumichrast's SkinkMabuya unimarginataCentral American MabuyaSphenomorphus cherrieiBrown Forest SkinkTeiidaeAmeiva festivaMiddle American AmeivaCnemidophorus masliniXantusiidaeLepidophyma flavimaculatumYellow-spotted Night LizardAnguidaeCelestus rozellaeRozella's Lesser GalliwaspTyphlopidaeTyphlops microstomasYucatan Blind SnakeColuber constrictorRacerConiophanes bipunctatusTwo-spotted SnakeConiophanes imperialisBlack-striped SnakeConophis lineatusRoad GuarderDipsas brevifaciesSnail-eating Thirst Snake		,	· · ·	
Anolis sericeusSilky AnoleAnolis uniformisLesser Scaly AnoleScincidaeEumeces schwartzeiEumeces sumichrastiSumichrast's SkinkMabuya unimarginataCentral American MabuyaSphenomorphus cherrieiBrown Forest SkinkTeiidaeAmeiva festivaMiddle American AmeivaCnemidophorus masliniMaslin's WhiptailXantusiidaeLepidophyma flavimaculatumYellow-spotted Night LizardAnguidaeCelestus rozellaeRozella's Lesser GalliwaspTyphlops microstomasYucatan Blind SnakeClelia cleliaMusuranaColuber constrictorRacerConiophanes bipunctatusConiophanes imperialisBlack-striped SnakeDipsas brevifaciesSnail-eating Thirst Snake				
Anolis uniformisLesser Scaly AnoleScincidaeEumeces schwartzeiSchwartze's SkinkEumeces sumichrastiSumichrast's SkinkMabuya unimarginataCentral American MabuyaSphenomorphus cherrieiBrown Forest SkinkTeiidaeAmeiva festivaMiddle American AmeivaCnemidophorus masliniMaslin's WhiptailXantusiidaeLepidophyma flavimaculatumYellow-spotted Night LizardAnguidaeCelestus rozellaeRozella's Lesser GalliwaspTyphlops microstomasYucatan Blind SnakeAmastridium veliferumColuber constrictorRacerConiophanes bipunctatusTwo-spotted SnakeConophis lineatusRoad GuarderDipsas brevifaciesSnail-eating Thirst Snake		-		
ScincidaeEumeces schwartzeiSchwartze's SkinkEumeces sumichrastiSumichrast's SkinkMabuya unimarginataCentral American MabuyaSphenomorphus cherrieiBrown Forest SkinkTeiidaeAmeiva festivaMiddle American AmeivaCnemidophorus masliniMaslin's WhiptailXantusiidaeLepidophyma flavimaculatumYellow-spotted Night LizardAnguidaeCelestus rozellaeRozella's Lesser GalliwaspTyphlops microstomasYucatan Blind SnakeClelia cleliaMussuranaColuber constrictorRacerConiophanes bipunctatusConiophanes bipunctatusTwo-spotted SnakeConophis lineatusRoad GuarderDipsas brevifaciesSnail-eating Thirst Snake		Anolis uniformis		
Mabuya unimarginataCentral American MabuyaSphenomorphus cherrieiBrown Forest SkinkTeiidaeAmeiva festivaMiddle American AmeivaCnemidophorus masliniMaslin's WhiptailXantusiidaeLepidophyma flavimaculatumYellow-spotted Night LizardAnguidaeCelestus rozellaeRozella's Lesser GalliwaspTyphlopidaeTyphlops microstomasYucatan Blind SnakeAmastridium veliferumRustyhead SnakeColuber constrictorRacerConiophanes bipunctatusTwo-spotted SnakeConiophanes imperialisBlack-striped SnakeDipsas brevifaciesSnail-eating Thirst Snake	Scincidae			
Sphenomorphus cherrieiBrown Forest SkinkTeiidaeAmeiva festivaMiddle American AmeivaCnemidophorus masliniMaslin's WhiptailXantusiidaeLepidophyma flavimaculatumYellow-spotted Night LizardAnguidaeCelestus rozellaeRozella's Lesser GalliwaspTyphlopidaeTyphlops microstomasYucatan Blind SnakeAmastridium veliferumRustyhead SnakeClelia cleliaMussuranaColuber constrictorRacerConiophanes bipunctatusTwo-spotted SnakeConiophanes imperialisBlack-striped SnakeDipsas brevifaciesSnail-eating Thirst Snake		Eumeces sumichrasti	Sumichrast's Skink	
Sphenomorphus cherrieiBrown Forest SkinkTeiidaeAmeiva festivaMiddle American AmeivaCnemidophorus masliniMaslin's WhiptailXantusiidaeLepidophyma flavimaculatumYellow-spotted Night LizardAnguidaeCelestus rozellaeRozella's Lesser GalliwaspTyphlopidaeTyphlops microstomasYucatan Blind SnakeAmastridium veliferumRustyhead SnakeClelia cleliaMussuranaColuber constrictorRacerConiophanes bipunctatusTwo-spotted SnakeConiophanes imperialisBlack-striped SnakeDipsas brevifaciesSnail-eating Thirst Snake		Mabuva unimarginata	Central American Mabuya	
TeiidaeAmeiva festivaMiddle American AmeivaCnemidophorus masliniMaslin's WhiptailXantusiidaeLepidophyma flavimaculatumYellow-spotted Night LizardAnguidaeCelestus rozellaeRozella's Lesser GalliwaspTyphlopidaeTyphlops microstomasYucatan Blind SnakeAmastridium veliferumRustyhead SnakeClelia cleliaMussuranaColuber constrictorRacerConiophanes bipunctatusTwo-spotted SnakeConiophanes imperialisBlack-striped SnakeDipsas brevifaciesSnail-eating Thirst Snake				
Cnemidophorus masliniMaslin's WhiptailXantusiidaeLepidophyma flavimaculatumYellow-spotted Night LizardAnguidaeCelestus rozellaeRozella's Lesser GalliwaspTyphlopidaeTyphlops microstomasYucatan Blind SnakeAmastridium veliferumRustyhead SnakeClelia cleliaMussuranaColuber constrictorRacerConiophanes bipunctatusTwo-spotted SnakeConiophanes imperialisBlack-striped SnakeDipsas brevifaciesSnail-eating Thirst Snake	Feiidae			
XantusiidaeLepidophyma flavimaculatumYellow-spotted Night LizardAnguidaeCelestus rozellaeRozella's Lesser GalliwaspTyphlopidaeTyphlops microstomasYucatan Blind SnakeAmastridium veliferumRustyhead SnakeClelia cleliaMussuranaColuber constrictorRacerConiophanes bipunctatusTwo-spotted SnakeConiophanes imperialisBlack-striped SnakeDipsas brevifaciesSnail-eating Thirst Snake		Cnemidophorus maslini	Maslin's Whiptail	
Anguidae Celestus rozellae Rozella's Lesser Galliwasp Typhlopidae Typhlops microstomas Yucatan Blind Snake Amastridium veliferum Rustyhead Snake Clelia clelia Mussurana Coluber constrictor Racer Coniophanes bipunctatus Two-spotted Snake Coniophanes imperialis Black-striped Snake Dipsas brevifacies Snail-eating Thirst Snake	Kantusiidae			
Typhlopidae Typhlops microstomas Yucatan Blind Snake Amastridium veliferum Rustyhead Snake Clelia clelia Mussurana Coluber constrictor Racer Coniophanes bipunctatus Two-spotted Snake Coniophanes imperialis Black-striped Snake Conophis lineatus Road Guarder Dipsas brevifacies Snail-eating Thirst Snake				
Amastridium veliferum Rustyhead Snake Clelia clelia Mussurana Coluber constrictor Racer Coniophanes bipunctatus Two-spotted Snake Coniophanes imperialis Black-striped Snake Conophis lineatus Road Guarder Dipsas brevifacies Snail-eating Thirst Snake				1
Clelia clelia Mussurana Coluber constrictor Racer Coniophanes bipunctatus Two-spotted Snake Coniophanes imperialis Black-striped Snake Conophis lineatus Road Guarder Dipsas brevifacies Snail-eating Thirst Snake			Rustyhead Snake	
Coniophanes bipunctatus Two-spotted Snake Coniophanes imperialis Black-striped Snake Conophis lineatus Road Guarder Dipsas brevifacies Snail-eating Thirst Snake				
Coniophanes imperialis Black-striped Snake Conophis lineatus Road Guarder Dipsas brevifacies Snail-eating Thirst Snake		Coluber constrictor	Racer	
Coniophanes imperialis Black-striped Snake Conophis lineatus Road Guarder Dipsas brevifacies Snail-eating Thirst Snake			Two-spotted Snake	
Conophis lineatus Road Guarder Dipsas brevifacies Snail-eating Thirst Snake				
Dipsas brevifacies Snail-eating Thirst Snake		Conophis lineatus		
		,	Snail-eating Thirst Snake	1
Dryadophis melanolomus Lizard Eater		Dryadophis melanolomus		
Elaphe flavirufa Tropical Rat Snake			Tropical Rat Snake	
Ficimia publia Blotched Hook-nosed Snake		· ·		

Family	Species		IUCN
Typhlopidae	Oxyrhopus petola	Calico False Coral Snake	
	Scaphiodontophis annulatus	Guatemalan Neckband Snake	
	Senticolis triaspis	Peninsular Rat Snake	
	Sibon nebulata	Cloudy Snail Sucker	
	Sibon sanniola	Pygmy Snail Sucker	
	Sibon sartorii	Terrestrial Snail Sucker	
	Tantilla schistosa	Red Earth Centipede Snake	
	Tantillita canula	Yucatan Dwarf Short-tailed Snake	
	Thamnophis marcianus	Checkered Garter Snake	
	Thamnophis proximus	Western Ribbon Snake	
	Tretanorhinus nigroluteus	Orangebelly Swamp Snake	
	Urotheca elapoides	False Coral Snake	
	Xenodon rhabdocephalus	False Fer-De-Lance	
Elapidae	Micrurus hippocrepis	Maya Coral Snake	
	Micrurus nigrocinctus	C. American Coral Snake	
Viperidae	Atropoides nummifer	Jumping Pitviper	

Γ

Wildtracks...2006

6.4.4 Fish Fauna of Southern Lagoon

A total of seventy two species of fish have been recorded both during the fieldwork and through analysis of previous reports (Table 19; Greenfield and Thomerson, 1997; BERDS, 2006; Walker and Walker, 2005).

The Southern Lagoon area has a number of freshwater rivers and creeks that drain into the lagoon from the south, north and west. Salinity increases towards the east, where Bar River empties into the sea. The Bar River area includes a complex of mangrove-lined creeks that drain the saline mangrove savannas. The flooded coastal Eleocharis swamp areas to the south provide another freshwater ecosystem that supports freshwater fish.

Eight specific water bodies were identified for investigation (Map 9):

- Southern Lagoon
- Sapodilla / Western Lagoons
- Main Creek
- Bar River
- Manatee River
- Quamina Creek
- Soldier Creek
- Eleocharis swamp (White Ridge)

Local commercial fish catch was also investigated



Photograph 30: Commercial fish catch from Southern Lagoon

Southern Lagoon

The fish species assemblage in the lagoon itself is predominantly of euryhaline species, which are able to withstand the daily and seasonal shifts in salinity. A number of the more saline-tolerant freshwater species are present in areas of lower salinity where rivers and creeks enter the system.

goliath grouper (Epinephelus The itajara), found in saline and brackish areas of the Southern Lagoon system, is a species of international concern, being considered critically endangered on a global scale (IUCN, 2006). This species has traditionally been fished in the lagoon system, with the result that both the individual size and the numbers of fish caught has decreased, indicating that the population is showing significant decline over the last decade, as seine net activity increased. Following intervention by Gales Point community

rish openes of oouther	in Eugeon, bandary 2000
Tarpon	Megalops atlanticus
Redfin needlefish	Strongylura notata
Ocellated killifish	Floridicthys polyommus
Yucatan mosquitofish	Gambusia yucatana
Common snook	Centropomus undecimalis
Goliath grouper	Epinephelus itajara
Striped Mullet	Mugil cephalus
Crevalle Jack	Caranx hippos
Grey snapper	Lutjanus griseus
Lookdown	Selene vomer
Bonefish	Albula vulpes
Great barracuda	Sphyraena barracuda
Southern Sheepshead	Archosargus probatocephalus
Maya cichlid	Cichlasoma uropthalmus
Tilapia sp.	Tilapia sp.
Opossum pipefish	Microphis brachyurus
Southern stingray	Dasyatis americana
Green moray eel	Gymnothorax funebris
Chequered pufferfish	Sphoeroides testudinum

Fish Species of Southern Lagoon, January 2006

and Fisheries Department, and the subsequent regulation of seine net types and use, numbers have started to increase again, as has the average size of the individuals caught, suggesting that the population may be starting to recover. This pattern has also been seen in many of the other commercial fish species – the snook, for example – especially towards Christmas, when people travel to Gales Point from Dangriga and Belize City to supplement their income.

The Manatee Hole, and area of deeper water in front of Gales Point, attracts a number of fish, including the tarpon (*Megalops atlanticus*) – the area was once known as Tarpon Hole. Whitefin sharksuckers (*Echeneis neucratoides*) can also be seen here, attached as commensals to Antillean manatee.

Local reports suggest that cow-nosed rays (*Rhinoptera bonasus*) form mating congregations seasonally in the shallow waters, between the months of February and April - this species still needs to be confirmed, but has been noted in Payne's Creek, and reports suggest that it may also utilize Northern Lagoon.

The smalltooth sawfish (*Pristis pectinata*), restricted to shallow coastal lagoons such as Southern Lagoon, was once present in large numbers, but was extensively fished to the point of becoming locally extinct in Southern Lagoon in the early 1960's (D. Myers, pers. com.). This species, which is considered 'endangered' (IUCN, 2006), has since disappeared from the majority of the shallow coastal lagoons in Belize, and there is a question as to whether it is still present in Belizean waters at all (Photograph 31; Z. Walker, per. obs.; R. Graham, pers. com.).



Photograph 31: Smalltooth Sawfish blade – the last sawfish seen in Southern Lagoon was in the 1960's (D. Myers, pers. com.)

Main Creek

Main Creek, linking Northern Lagoon with Southern Lagoon, is lined with red mangrove, the stilt roots extending into the water and providing a sheltered habitat for species such as the juvenile schoolmaster (*Lutjanus apodus*) and the Maya cichlid (*Cichlasoma uropthalmus*). Draining in from either side are shallow lagoons with dwarf mangrove, with ocellated killifish (*Floridichthys polyommus*) and chequered pufferfish (*Sphoeroides testudinum*).

Many of the sixteen species recorded were of the snapper (Lutjanidae) and mojarra (Gerridae) families, both of which are saline tolerant. However, the presence of *Astyanax aeneus* and

Fish Species of Main Cre	ek, January 2006
Tarpon	Megalops atlanticus
Central Tetra	Astyanax aeneus
Redfin Needlefish	Strongylura notata
Ocellated Killifish	Floridicthys polyommus
Mangrove Molly	Poecilia orri
Common Snook	Centropomus undecimalis
Crevalle Jack	Caranx hippos
Grey snapper	Lutjanus griseus
Schoolmaster	Lutjanus apodus
Great barracuda	Sphyraena barracuda
Striped mojarra	Eugerres plumieri
Brazilian mojarra	Eugerres brasilianus
Yellowfin mojarra	Gerres cinereus
Southern Sheepshead	Archosargus probatocephalus
Maya cichlid	Cichlasoma uropthalmus
Chequered pufferfish	Sphoeroides testudinum

Cichlasoma synspilum indicate that salinity is low (being recorded as 4ppt at the northern end of the creek, and 3 ppt at the point to entry to Southern Lagoon). Local reports suggest that the strong east trade winds in April and May increase water depth and salinity, resulting in a change

in the species composition, with the appearance of large numbers (hundreds) of striped mojarra (*Eugerres plumieri*) (community consultations, 2006). This influx has been traditionally been targeted by local fishermen, using cast nets. There is a valid concern among Gales Point fishermen that illegal seine net activity could rapidly deplete these seasonal congregations.

Quamina Creek

Quamina Creek enters Southern Lagoon from the south. At its mouth, the creek has a salinity of 2ppt. This gradually decreases to 0ppt with increasing distance from the lagoon, indicated by a significant change in creekside vegetation from mangrove-dominated forest to kaway swamp. Fish distribution and species composition is related to this salinity gradient, freshwater species such as the bay snook (Petenia splendida) and Central American tetra (Astyanax aeneus) only being observed in the more southerly, freshwater reaches of the creek, with a salinity of Oppt. Towards the more saline creek mouth, species such as yellowfin mojarra (Gerres cinereus), grey snapper (Lutjanus griseus) and crevalle jack (Caranax hippos) occur.

Fish Species of Quamina	Creek, January 2006
Tarpon	Megalops atlanticus
Central Tetra	Astyanax aeneus
Sleek Mosquitofish	Gambusia luma
Southern Yucatan mosquitofish	Gambusia yucatana
Common Snook	Centropomus undecimalis
Goliath grouper	Epinephelus itajara
Striped Mullet	Mugil cephalus
Crevalle Jack	Caranx hippos
Grey snapper	Lutjanus griseus
Yellowfin mojarra	Gerres cinereus
Southern Sheepshead	Archosargus probatocephalus
Firemouth Cichlid	Cichlasoma meeki
Musmus	Cichlasoma friedrichsthali
Redhead cichlid	Cichlasoma synspilum
Maya cichlid	Cichlasoma uropthalmus
Bay snook	Petenia splendida
Southern stingray	Dasyatis americana

Manatee River

Manatee River, the largest river flowing into the Southern Lagoon, provides a constant source of freshwater to the Southern Lagoon system. The Manatee River watershed drains an area estimated at 480km² (BERDS, 2005),

Fish Species of Manatee	River, January 2006
Central tetra	Astyanax aeneus
Grey snapper	Lutjanus griseus
Redhead cichlid	Cichlasoma synspilum
Opossum pipefish	Microphis brachyurus

consisting of very steep, fast moving tributaries over older granite rocks in the southern area of the watershed, that then slow to flow northwards then east across the flat coastal savanna. The freshwater conditions in the upper stretches, and brackish water in lower, and is thought to have a relatively healthy fish fauna representative of freshwater and brackish water conditions (consultations, Gales Point, 2005). The low number of fish species recorded is a reflection of the turbidity of the water at the time surveying took place.

Sapodilla and Western Lagoons

Sapodilla and Western lagoons lie in the north west of the Southern Lagoon system, and are fed primarily by Sapodilla Creek, and by sheet run off from the adjacent short grass savanna and low-lying dwarf mangroves. Western Lagoon in particular is favoured by local fishermen, who use hand lines, cast nets, and occasionally set-lines. Seine nets stretching from Tiger Point across the entrance to the lagoon are used by commercial fishermen. During the fieldwork, it was noted that this part of the lagoon had the greatest algal growth. with Dasycladaceae and other algae growing on the majority of the exposed stones, providing much greater cover and habitat complexity than other more

Fish Species of Sapodilla	a and Western Lagoons
Tarpon	Megalops atlanticus
Redfin Needlefish	Strongylura notata
Yucatan Mosquitofish	Gambusia yucatana
Ocellated Killifish	Floridicthys polyommus
Crevalle Jack	Caranx hippos
Permit	Trachinotus falcatus
Grey snapper	Lutjanus griseus
Schoolmaster	Lutjanus apodus
Bonefish	Albula vulpes
Great barracuda	Sphyraena barracuda
Striped mojarra	Eugerres plumieri
Yellowfin mojarra	Gerres cinereus
Southern Sheepshead	Archosargus probatocephalus
Red-head cichlid	Cichlasoma synspilum
Southern stingray	Dasyatis americana

open areas of the lagoon, with a corresponding apparent increase in fish diversity and abundance.

Permit are considered common in Western and Northern Lagoon, however community consultations suggest that the use of seine nets in the area is causing a population decline. With the need for Gales Point to ensure the viability of its resources if the community wishes to focus on tourism and fly fishing as a means to elevate the standard of living within the community, the current decline is a cause for concern.

Soldier Creek

Diurnal and nocturnal sampling of the fish populations of Soldier Creek took place during the fieldwork, with results showing that species at both sample sites were typical of freshwater ecosystems of the coastal plain in Belize.

Fish Species of Soldi	er Creek, January 2006
Central tetra	Astyanax aeneus
Maya cichlid	Clchlasoma uropthalmus
Red head cichlid	Clchlasoma synspilum
Yellowbelly Cichlid	Cichlasoma salvini
Blue-eyed Cichlid	Cichlasoma spilurum

White Ridge Ponds

Sampling was also conducted in the Eleocharis swamp in the White Ridge property. The freshwater swamp and drainage ditches were reportedly the result of road construction on the property, and hold a diverse and seemingly abundant fish population.

Several species of cichlid were observed, including the predatory bay snook (*Petenis splendida*), as well as other typically freshwater species such

Fish Species of White Ri	dge Eleocharis swamp
Firemouth cichlid	Cichlasoma meeki
Maya cichlid	Clchlasoma uropthalmus
Bay Snook	Petenia splendida
Yucatan Mosquitofish	Gambusia yucatana
Mayan tetra	Hyphessobrycon compressus
Central tetra	Astyanax aeneus
Green swordtail	Xiphophorus helleri
Mangrove molly	Poecilia orri
Buttersea	Rhamdia sp.
Fat sleeper	Dormitator maculatus

as the Mayan tetra (Hyphessobrycon compressus) and the green swordtail (Xiphophorus helleri).

Areas of Concern:

- Seine net fishing within the lagoon system and over creek mouths, reducing the viability of fish populations
- Increasing impact on water quality from agro-chemicals, potential oil spills, and increased sediment load, affecting seagrass and reducing viability of fish populations
- Unregulated fly-fishing by people from outside of the community may have the potential to affect the value of Southern Lagoon area for fly-fishing as an alternative income

Table 19: Fish of	the Southern Lagoon Are	a									
Species		Southern Lagoon	Sapodilla and Western Lag	Main Creek	Bar River / Coastal Water	Quamina Creek	Manatee River	Soldier Creek	White Ridge Ponds	White Ridge Meerman 1998	Greenfield and Thomerson
Orectolobidae											
Nurse Shark	Ginglymostoma cirratum				X						
Carcharhinidae											
Bull Shark	Carcharinus leucas				Х					Х	
Blacktip Shark	Carcharinus limbatus				Х					Х	
Lemon Shark	Negaprion brevirostris				X						
Dasyatidae											
Southern Stingray	Dasyatis americana	X	x		x	x					
Rhinopteridae											
Cow-nosed Ray	Rhinoptera bonasus	?									
Myliobatidae											
Spotted Eagle Ray	Aetobatus narinari				x					Х	
Albulidae											
Bonefish	Albula vulpes	X	X		X						
Megalopidae											
Tarpon	Megalops atlanticus	X	X	X	X	x	X		x	X	X
Muraenidae											
Green Moray Eel	Gymnothorax funebris	X			X						
Arridae											
Bagre, Catfish	Bagre marinus				X					X	
Pimelodidae											
Guatemalan chulin, Buttersea	Rhamdia guatemalensis								x	х	х
Filespin chulin	Rhamdia laticauda			-						Х	
Batrachoididae					$\left \right $						
Central American Toadfish	Batrachoides gilberti										x
Tetraodontidae											
Chequered Pufferfish	Sphoeroides testudinum	X	X		X						
Serranidae											
Goliath grouper	Epinephelus itajara	х				X					

Species		u.	la and ו Lag	eek	er / Water	Quamina Creek	River	Creek	idge	idge n 1998	eld and son
opecies		Southern Lagoon	Sapodilla and Western Lag	Main Creek	Bar River / Coastal Water	Quamin	Manatee River	Soldier Creek	White Ridge Ponds	White Ridge Meerman 1998	Greenfield and Thomerson
Sparidae											
Southern Sheepshead	Archosargus probatocephalus	x	x			x					
Scombridae											
Cero	Scomberomorus regalis				х						
Spanish Mackerel	Scomberomorus maculatus				X						
Lutanidae											
			v		v	~	~				~
Grey Snapper	Lutjanus griseus	X	X	X	X	X	X				X
Schoolmaster	Lutjanus apodus			X							
Cubera Snapper	Lutjanus cyanopterus			X						X	
Carangidae											
Crevalle Jack	Caranx hippos	X		х	х	х					
Horse-eye Jack	Caranax latus	х				Х	х				
Permit	Trachinotus falcatus	x	х								
Pompano	Trachinotus carolinus	X									
Leatherjacket	Oligoplites saurus	~								х	
Lookdown	Selene vomer	x	x		x					Χ	
0											
Sphyraenidae							-				
Great Barracuda	Sphyraena barracuda	X	X	X	X						
Mugilidae											
Mountain Mullet	Agnostomus monitcola						х				
Striped Mullet	Mugil cephalus	х	х		х	х					
White Mullet	Mugil curema									X	
Lobotidae											
Tripletail	Lobotes surinamensis										X ¹
Centromopidae											
Common Snook	Centropomus undecimalis	X		X	X	X	X			X	ļ
Tarpon Snook	Centropomus pectinatus									x	
Belonidae											
Redfin needlefish	Strongylura notata	x		х	x	х			x	x	1
Rivulidae											
Ocellated killifish	Foridichthys polyommus	X		X						X	X
Cyprinodontidae											
Orange flagfish	Jordanella pulchra		х								x
Pike killifish	Belonesox belizanus								x	X	X
		1									
		1			1		1	1	1		1

	e Southern Lagoon Area (¥					
Species		Southern Lagoon	Sapodilla and Western Lag	Main Creek	Bar River / Coastal Water	Quamina Creek	Manatee River	Soldier Creek	White Ridge Ponds	White Ridge Meerman 1998	Greenfield and Thomerson
Characidae											1
Central tetra	Astyanax aeneus			х		х	х				x
Mayan tetra	Hyphessobrycon compressus								х	Х	х
Poeciliidae											
Sleek mosquitofish	Gambusia luma					Х				Х	х
Teardrop mosquitofish	Gambusia sexradiata										х
Southern Yucatan mosquitofish	Gambusia yucatana	х				х			x	х	x
Twospot livebearer	Heterandria bimaculata									Х	х
Shortfin molly	Poecilia mexicana							Ì		Х	х
Mangrove molly	Poecilia orri			х				Ì	Х		х
Green swordtail	Xiphophorus helleri								х	Х	х
Sygnathidae											
Opossum pipefish	Microphis brachyurus	х					х				
Scianidae											
Ground Croaker	Bairdiella ronchus										
Ground Croaker	Bairdiella Torichus									Х	<u> </u>
Gerridae											
Silver Mojarra	Eucinostomus argentus									х	<u> </u>
Slender Mojarra	Eucinostomus jonesi									X	ł
Flagfin Mojarra	Eucinostomus melanopterus	х	х	х		х				X	1
Striped Mojarra	Eugerres plumieri	~	~	x		~				Λ	
Brazilian Mojarra	Eugerres brasilianus			X							1
Yellowfin Mojarra	Gerres cinereus			X		х					
Ephippidae											
	Chaetodipterus faber				v						ł
Atlantic Spadefish					Х						
Cichlidae											
Guapote, Musmus	Cichlasoma friedrichsthali					х				х	
Firemouth cichlid	Cichlasoma meeki					х				х	Х
Jack Dempsey	Cichlasoma octofasciatum									х	
Yellowbelly cichlid	Cichlasoma salvini								Х		
Redhead cichlid	Cichlasoma synspilum					х	Х				
Maya cichlid	Cichlasoma uropthalmus	х		х		Х			Х		
Blue-eyed Cichlid	Cichlasoma spilurum		?						Х	Х	
Bay snook	Petenia splendida					х			Х	Х	
Tilapia	Tilapia sp.		х								
Beloniidae											
Mangrove Blenny	Lupinoblennius dispar							1		х	<u> </u>

Table 19: Fish of the	Southern Lagoon Area (contin	nued)								
Species		Southern Lagoon	Sapodilla and Western Lag	Main Creek	Bar River / Coastal Water	Quamina Creek	Manatee River	Soldier Creek	White Ridge Ponds	White Ridge Meerman 1998	Greenfield and Thomerson
Eleotridae											
Fat sleeper	Dormitator maculatus								х		
Large-scaled Spinycheek Sleeper	Eleotris amblyopsis									x	
Gobiidae											
Emerald Goby	Ctenogobius smaragdus									Х	
Yucatan Goby	Gobiosoma yucatanum									X	
Whitefin Sharksucker ²	Echeneis neucratoides	x	x	x	x	x	x				
¹ From Northern Lagoon ² Manatee commensal											

6.5 Past and Present Research in the Southern Lagoon Area

Southern Lagoon was first highlighted as of conservation interest for its high Antillean manatee population by first **Bengston and Magor (1979)**, then later by **O'Shea and Salisbury (1991)**.

A series of baseline research activities then took place in 1994, as part of the Gales Point Natural Resources Project, to provide background for the designation of the area as a Special Development Area

- During the 1994 vegetation inventory of the Manatee Special Development Area (Lyon, 1994), a series of 12 permanent vegetation plots were established throughout the Southern Lagoon area, with a summary report on the vegetation of the area. Unfortunately, these plots have not been maintained, and when revisted, the plot markers could not be located.
- Augusta and Adrewin (1993) conducted a preliminary survey of the primates of the area

 the Central American spider monkey and Yucatan howler monkey, and Augusta then
 went on to provide an overview of the Antillean manatee population within Southern
 Lagoon, and developed a set of conservation recommendations.
- A brief survey by Greenlee (1994) established the initial mammal species list for the area, in collaboration with the hunters, concentrating on the terrestrial mammal species, and Smith et al. (1995) completed an overview of turtle nesting activity.

A brief survey of the lagoon system was completed by **Platt and Thorbjarnason (1997)** as part of a country wide survey on the distribution of American Crocodiles in Belize.

Since 1996, **Wildlife Trust** has been engaged in the long-term conservation of the manatee (*Trichechus manatus manatus*) in Belize, through a combination of scientific research, professional training, and public education focusing on manatees that reside or use the Southern and Northern Lagoons.

Telemetry tagging is being used to observe manatee movements both within the lagoon system and adjacent waters, and has highlighted several examples of long-distance movement, especially in males. Analysis of data will help determine which social class of manatees (e.g. males, females, juveniles, lactating females) are seasonally or permanently resident in Southern Lagoon, and how distribution within the lagoon system corresponds to available resources – seagrass, freshwater etc.

The objectives of this long-term project are:

- to determine the ranging patterns, threats, and health of manatees in the Southern Lagoon area (near Gales Point, Belize), to assess the conservation status of this manatee population;
- to provide information and advice to the Gales Point community and government bodies on how to best observe manatees with minimal impact;
- to provide ecological information to various organizations that can be used for the development of a conservation management plan for Belizean manatees.

The project also serves as a valuable training site for marine mammal conservation scientists from around the world; students from Cuba, Guatemala, Ivory Coast, and USA have completed internships at the site.

Integrated into the overall programme is assessment and monitoring of the seagrass within the lagoon system, in partnership with the Meso-American Barrier Reef System project, which has provided training, providing further information on the Southern Lagoon ecosystem.

7.0 Research Priorities

The following areas have been highlighted as research priorities for the conservation and sustainable use of the Southern Lagoon area. It is recommended that they be incorporated into an overall Research and Monitoring Programme, within a structured management plan

7.1 Species of concern

- Antillean manatee (*Trichechus trichechus*) It is important that there is a continuation of the long term Wildlife Trust research, including:
 - ongoing monitoring of population size and health within the system
 - movements (within and outside the system)
 - mapping of feeding areas
 - estimate of biomass consumption
 - the role of the manatee in maintenance of seagrass beds
 - nutrient cycling
 - behaviour (including anthropogenic impacts)
 - mapped boat impact risk assessment
 - monitoring of scarring
- Hawksbill turtle (*Eretmochelys imbricata*) a continuation of, and greater support for, local efforts to monitor nesting/hatching success, with:
 - ongoing assessment of the no. of nests, eggs per nest
 - hatch-rate
 - causes of mortality
 - options for increasing nest success
 - threat mitigation, including beach sinkage and the potential for replenishment
 - location of project partner to support local community conservation efforts
- Central American river turtle (Dermatemys mawii) -
 - population survey: density and distribution, age class distribution
 - habitat preferences & seasonality
 - harvest data
 - population modeling
 - assessment of the population status, and development of a species recovery plan for the area

- Fish with the traditional importance of fishing to the local community, and the need to manage Southern Lagoon as a Wildlife Sanctuary, there needs to be research into the current level of fish stocks, and management requirements for ensuring sustainabile use:
 - collection and analysis of fish catch data
 - assessment of the commercial fish species populations within the lagoon system (population size, distribution, seasonlity, individual size, health)
 - assessment of the population status of the critically endangered goliath grouper (*Epinephelus itajara*), and development of a species recovery plan for the area
 - assessment of threats to fish stocks within the area
 - primary productivity of the Southern Lagoon system
- American crocodile (Crocodylus actutus)
 - assessment of size of population around Bar River, Bar Mouth, and adjacent beaches
 - determination of extent of movements into the lagoon system
 - interaction with Morelet's crocodile
 - monitor nests on beach, no. eggs per nest, hatch-rates, hatchling dispersal & habitat preferences
 - accidental kills in fishing nets

7.2 Other concerns

Ecosystems:

- Seagrass beds
 - mapping,
 - primary productivity,
 - consumption rates (by manatee),
 - threat assessment
 - epiphyte load
- 66' terrestrial component
 - detailed baseline mapping for monitoring of land use change and enforcement activities,
 - risk assessment and mapping of land-use change threats,
 - identification of key areas for connectivity,
 - water-quality protection functionality,
 - identification of scale of fin-fish nursery functionality of buffer vegetation

Systems:

- Hydrology
 - watershed dynamics and modelling,
 - water flow,
 - water quality,
 - temperature,
 - water depth,

- Land-use change monitoring, and impacts
- **Socio-economics** (Gales Point)
 - determination of scale of economic benefits derived from both fishing (subsistence, commercial and sports) and from tourism within the Sanctuary, and in adjacent areas,
 - determination of role of the Wildlife Sanctuary in maintaining these livelihoods,
 - determination of sustainability;
 - identification of degree of dependency on forest products from surrounding areas,
 - identification of relative scale of income generated from outside the Village and its immediate surroundings

References

Auil, N. E. (1998). Belize Manatee Recovery Plan. UNDP/GEF Coastal Zone Management Project, BZE/92/G31, Belize / UNEP Caribbean Environment Programme, Kingston Jamaica. 67pp.

Auil N. (2006). Strengthening the Recovery of the Antillean Manatee in Belize Through Building Local Management Capacity and Research Activities

Augusta C. and A. Andrewin (1993). Preliminary Spider and Howler Monkey Survey of Southern Lagoon Watershed. Unpublished

Augusta C. (Undated). Manatee Special Development Area - Overview of manatee population and preliminary recommendations. Unpublished.

Australian and New Zealand Environment and Conservation Council (1992), Australian Water Quality Guidelines for Fresh and Marine Waters, National Water Quality Management Strategy, Australian and New Zealand Environment and Conservation Council, Canberra

Balick M. J., Nee M. H. and D.E. Atha (2000). Checklist of the vascular plants of Belize with common names and uses. Memoirs of the New York Botanical Garden, Volume 85. New York Botanical Garden Press. ISBN: 0-89327-440-2

Belize Biodiversity Information System (Downloaded 2006)

Bengston J. L. and D. Magor (1979). A survey of manatees in Belize. *Journal of Mammalogy*, 60(1):230-232.

BERDS (Meerman, J. C. and J. Clabaugh (ed.) 2005). Biodiversity and Environmental Resource Data System of Belize. Internet address: <u>http://www.biodiversity.bz</u>

BirdLife International (2005). Species factsheet: *Crax rubra*. Downloaded from http:// www.birdlife.org on 8/20/2005

Bolland, O. Nigel (1987). "Race Ethnicity and National Integration in Belize", in *Belize Ethnicity and Development*, paper presented at the First Annual Studies on Belize Conference, May 1987, Society for the Promotion of Education and Research, Belize.

Brooks, D. M. and S. D. Strahl (compilers). (2000). Curassows, Guans and Chachalacas. Status Survey and Conservation Action Plan for Cracids 2000–2004. IUCN/SSC Cracid Specialist Group. IUCN, Gland, Switzerland and Cambridge, UK.viii + 182 pp.

Center for Tropical Forest Science (Download, 2006), Panama. Trees of the Panama Canal area. <u>www.ctfs.si.edu/webatlas</u>

Central Statistics Office (2000) Data for 2000 Census. Government of Belize

Central Statistics Office (2004). Mid-term census. Government of Belize

Cornec, J. (1986). Notes on the Provisional Geologic Map of Belize, Scale 1;250000. UNDP/BZE/83/001 Petroleum Office, Ministry of Natural Resources, Belize 22 pp. and fig. [Unpublished].

FAO (1978). Proposals for Wildlife Protection and National Parks System Legislation and the Establishment of National Parks and Reserve. Forestry Development Project Working Document BZE/75/008

Figueroa O. A. (2005). Nesting habitat selection and habitat associations of juvenile jabiru sturks (*Jabiru mycteria*) in Belize, Central America: Implications for conservation. Masters Thesis. University of Florida.

Florida Department of Environmental Protection (2001). Seagrass and the Economy. http://www.dep.state.fl.us/coastal/seagrass/facts/economy.htm Site Visited June 20, 2003.

Ferdie, M. and J. W. Fourqurean (2004). Responses of seagrass communities to fertilization along a gradient of relative availability of nitrogen and phosphorus in a carbonate environment. Limnology and Oceanography, 49 (6), 2004, 2082-2094.

Florida Department of Environmental Protection (2001). Seagrass and the Economy.

Gentry, A. H. (1993). A Field Guide to the Families and Genera of Woody Plants of Northwest South America (Columbia, Ecuador, Peru), with supplementary notes on herbaceous taxa. University of Chicago Press. ISBN 0-226-28944-3

Global Amphibian Assessment (2004).

Greenfield D. W. and J. E. Thomerson (1997). Fishes of the Continental Waters of Belize. University Press of Florida. ISBN: 0-8130-1497-2

Greenlee, D. (1994) Mammal Survey Report. 1994 Biodiversity Research Project. Unpublished Report

Guildford S. J. and R. E. Hecky (2000) Total nitrogen, total phosphorus, and nutrient limitation in lakes and oceans: Is there a common relationship?

Henderson, A., G. Galeano, and R. Bernal. (1995). Field Guide to the Palms of the Americas. Princeton University Press. ISBN 0-691-08537-4

Hoare, A. (2002). Past, Present and Future – Gales Point Manatee

Horwich, R. and J. Lyons. (undated). Proposal for Multiple Land Use System for the Community Manatee Reserve. Unpublished.

Iremonger, S. & N. V. L. Brokaw, (1995). Vegetation Classification for Belize. In R. Wilson (ed.). Towards a National Protected Area System Plan for Belize, Synthesis Report. 114 pp. Programme for Belize

IUCN (2006). IUCN Red List of Threatened Species. www.redlist.org.

Jones H. L., A.C. Vallely (2001). Annotated Checklist of the Birds of Belize. Lynx Ediciones. ISBN 84-87334-35-0

Jones H. L. (2003). Birds of Belize. University of Texas Press. ISBN 0-292-70164-0

King R. B., I. C. Baillie, J. R. Dunsmore, R. J. Grimble, M. S. Johnson, J. B. Williams and A. C. S. Wright (1989). Land Resources Assessment of Stann Creek District, Belize. Bulletin No. 19. Overseas Development Natural Resources Institute.

King R. B., I. C. Baillie, T. M. B. Abell, J. R. Dunsmore, D. A. Gray, J. H. Pratt, H. R. Versey, A. C. S. Wright and S. A. Zisman (1989). Land Resource Assessment of Northern Belize. Bulletin 43. Volume I and II. ODA.

Kueny, J. A. and M. J. Day (2002). Designation of Protected Karstlands in Central America: A Regional Assessment. Journal of Cave and Karst Studies, 64(3): 165-174.

Belize Lands and Survey (1994). An Account of the Development Plan for the Manatee Special Development Area.

Lee, J. C. (1996). The Amphibians and Reptiles of the Yucatan Peninsula. Comstock Publishing Associates, Cornell University Press. ISBN 0-8014-2450-X

Lee, J. C. (2000). A Field Guide to the Amphibians and Reptiles of the Maya World the Lowlands of Mexico, Northern Guatemala, and Belize. Comstock Publishing Associates, Cornell University Press. ISBN 0-8014-8587-8

Leonard D. (2003). Faunal Taphonomy and Ritual Offerings in Five Caves of the the Sibun River Valley. Xibun Archaeological Research Project. Boston University. Submitted to the Department of Archaeology.

Lyon J. (1994). Gales Point Natural Resources Project: 1994 Summary Report on Vegetation Inventory / Research in the Manatee Special Development Area. Belize Enterprise for Sustainable Development.

McAnany P. A. and B. Thomas (2003). Between the Gorge and the Estuary: Archaeological Investigations of the 2001 Field Season. Xibun Archaeological Research Project. Boston University. Submitted to the Department of Archaeology.

Manatee Advisory Team (1992). Recommendations for the Manatee Special Development Area Submitted to the Lands Utilisation Authority MSDA Sub-committee.

McGill, J. N. **1994**. Special Development Areas. Consultant's Report. Forest Planning and Management. Project. Belmopan, **Belize**.

Meerman, J. C. (2005). NPAPSP - Protected Area System Assessment and Analysis: Gap Analysis. Report to the Protected Areas System Plan Office.

Meerman, J. C. (2005). NPAPSP – Protected Areas System Assessment and Analysis: Critical Species. Report to the Protected Areas System Plan Office.

Meerman, J. C. (2004). Central American Ecosystems Map: Belize. (Revised)

Meerman, J. C. and W. Sabido. (2001). Central American Ecosystems Map: Belize. Programme for Belize.

Meerman, J. C. (1996). Environmental Impact Assessment: Gracy Rock Subdivision. Belize Environmental Consultancies Ltd.

Middleton, B. A., E. Sanchez-Rojas, B. Suedmeyer, and A. Michels. (1997). Fire in a tropical dry forest of Central America: a natural part of the disturbance regime? Biotropica 29 (4): 515-517.

Miller, B and C. M. Miller. (1995). National Protected Areas System Plan for Belize: Zoological Report. NARMAP

Miller, T. E. (1996). Geological and Hydrologic Controls on Karst and Cave Development in Belize. Journal of Cave and Karst Studies 58(2): 100 – 120.

Myers, R. L. (2002). The ecological role and management of fire in Caribbean and Central American pineland ecosystems. In The Nature Conservancy' Global Fire Initiative – proceedings of the Rio Bravo Conservation & Management Area, Belize workshop 7-9 May 2002.

New York Botanical Gardens. Ethnobotany and Floristics of Belize: Family Index. <u>www.nybg.org/bsci/belize/families.html</u>

National Hurricane Centre. (Downloaded 2006). Archives. www.nhc.noaa.gov

National Meterological Centre (Downloaded 2006). http://www.hydromet.gov.bz

O'Shea, T. J. and J. S. Salisbury. (1991). Belize – a last stronghold for the manatees in the Caribbean. ORYX 25(3): 156-164.

Piaskowski V. D., M.Teul, R. N. Car, K. M. Williams and W. E. Martinez (2003). The Birds of Central Belize Caribbean Geography 2003 13(1)

Platt, S. G. and J. B. Thorbjarnarson. (1997). Status and Life History of the American Crocodile in Belize. Final Report to UNDP / GEF, Belize Coastal Zone Management Project BZE/92/G31

Quintana-Rizzo, E. and Reynolds, J. III. In review. Regional management plan for the West Indian manatee (*Trichechus manatus*). United Nations Environment Programme, Caribbean Environment Programme.

Smith G., K. Eckert and J. Gibson. (1992). WIDECAST Sea Turtle Recovery Action Plan for Belize. CEP Technical Report No. 18. UNEP Caribbean Environmental Programme. Kingston.

Stafford P. J. and J. R. Meyer. (2000). A Guide to the Reptiles of Belize. Academic Press. ISBN 0-12-662760-6

Standley, P. C. and Record, S. J. (1936). Forest and Flora of British Honduras. Field Museum of Natural History, Botanical Series 12, 432pp.

Thomas B., K. Marx and T. Bermingham. (2003) Xibun Archaeological Research Project. Boston University. Submitted to the Department of Archaeology.

Tripplett, K. (2003). The Xibun Contemporary Flora and its Significance. Xibun Archaeological Research Project. Boston University. Submitted to the Department of Archaeology.

United States Geology and Survey. Seagrass Habitat in the Gulf of Mexico: Degradation, Conservation and Restoration of a Valuable Resource.

Walker Z. and P. Walker (2005). Peccary Hills: Biodiversity Assessment. Wildtracks (Unpublished Report)

Wilson R. (1995). Towards a National Protected Areas System Plan for Belize. Report to NARMAP, USAID. Belmopan.

Wright A.C.S. Romney, D.H., Arbuckle, R.H. & Vial, V.E. (1959). Land in British Honduras: Report of the British Honduras land use survey team. Colonial Research Publications (24). London: Her Majesty's Stationary Office. WWF Conservation Science Programme 2001 Terrestrial ecosystems

Young, B. E., S. N. Stuart, J. S. Chanson, N. A. Cox, and T. M. Boucher. (2004). Disappearing Jewels: The Status of New World Amphibians. NatureServe, Arlington, Virginia.

Zisman, S. (1996). The Directory of Belizean Protected Areas and Sites of Nature Conservation Interest. Second Edition. Report to NARMAP

Annex

Meta Data for BERDS Maps

Meerman, J. C. and J. Clabaugh (ed.) 2005. Biodiversity and Environmental Resource Data System of Belize. Internet address: http://www.biodiversity.bz

Spatial Metadata The metadata information for the various spatial (GIS) data layers (used in the BERDS Map Explorer application)

Spatial Layer: DISTRICTS

Source: Land Information Centre Spatial Layer [Made public through Paseo Pantera Consortium Univ. of Florida/USAID Digital Geographic Database: Maya Forest Region: Mexico, Guatemala, Belize. Version 1, August 19110.] Note: further modified by Jan Meerman Projection: UTM Zone 16 Datum: NAD 27 Central Spheroid: Clarke 1866 EPSG Code: 26716

Spatial Layer: ECOSYSTEMS (incl. Agricultural Encroachment, Agricultural Use, Forest Types, Land Use, Mangroves, Marine Habitats and Wetlands Layers)

Source: Meerman, J. C. and W. Sabido. 2001. Central America Ecosystems Map: Belize. CCAD/World Bank/Programme for Belize. Version 040428. Major Revision by J.Meerman and posted 12 Feb 2005 Projection: UTM Zone 16 Datum: NAD 27 Central Spheroid: Clarke 1866 EPSG Code: 26716

Spatial Layer: ELEVATION

Source: 1980 DOS 1:50,000 Topographic Maps Projection: UTM Zone 16 Datum: NAD 27 Central Spheroid: Clarke 1866 EPSG Code: 26716

Spatial Layer: GEOLOGY

Source: Cornec, J. 1986. Notes on the provisional geologic map of Belize, scale 1:250,000. UNDP/BZE/83/001. Petroleum Office, Ministry of Natural Resources, Belize. 22pp and fig. (unpub). Projection: UTM Zone 16 Datum: NAD 27 Central Spheroid: Clarke 1866 EPSG Code: 26716

Spatial Layer: PROTECTED AREAS - updated 12 Apr 2005

Source: GOB Gazettes Note: Generated by Jan Meerman Projection: UTM Zone 16 Datum: NAD 27 Central Spheroid: Clarke 1866 EPSG Code: 26716

Spatial Layer: RAINFALL Source: Walker, S. H. 1973. Summary of climatic records for Belize. Land Res. Div. Surbiton, Surrey, England, Suppl. No. 3 Note: further modified by Jan Meerman Projection: UTM Zone 16 Datum: NAD 27 Central Spheroid: Clarke 1866 EPSG Code: 26716 Spatial Layer: RIVERS & STREAMS - Updated 14.10.2005 (including riverine types, water sources, clarity and salinity layers) Source: Land Information Centre Spatial Layer [Made public through Paseo Pantera Consortium, Univ. of Florida/USAID Digital Geographic Database: Maya Forest Region: Mexico, Guatemala, Belize. Version 1, August 19110.] Note: further modified by Jan Meerman & Peter Esselman Projection: UTM Zone 16 Datum: NAD 27 Central Spheroid: Clarke 1866 EPSG Code: 26716 Spatial Layer: ROADS & TRACKS - updated 30 Jun 2004 Source: Spatial Presentation of Belizes Road system describing paved, unpaved roads and the most important tracks and trails. Note: Generated by Jan Meerman Updated 30 Jun 2004 Projection: UTM Zone 16 Datum: NAD 27 Central Spheroid: Clarke 1866 EPSG Code: 26716 Spatial Layer: SETTLEMENTS - updated 21 Jun 2004 Source: Int'l Travel Map of Belize (1:350,000), 2000 GOB Census, 2001 CSO Abstract of Statistics Note: Generated by Jan Meerman and Jerod Clabaugh Updated: 20 Jun 2004 Projection: UTM Zone 16 Datum: NAD 27 Central Spheroid: Clarke 1866 EPSG Code: 26716 Spatial Layer: SOILS Source: Based on Wright, A. C, et al, 11109. Land in British Honduras. Colonial Res. Publ. No. 24. Note: Generated by PRONATURA for the TNC-led Selva Maya Project (draft form) Further modified to include information from Baillie, et al. 1993. Revised Classification of the Soils of Belize. NRI Bulletin No. 59. Projection: UTM Zone 16 Datum: NAD 27 Central Spheroid: Clarke 1866 EPSG Code: 26716 Spatial Layer: WATERSHEDS Source: based on NARMAP 19110. Environmental water quality monitoring report. Final Report and Annexes. Department of the Environment, Belize. Note: further modifications using altitude, stream and ecological data by Jan Meerman and Jerod Clabaugh Projection: UTM Zone 16 Datum: NAD 27 Central Spheroid: Clarke 1866 EPSG Code: 26716